UC Berkeley

UC Berkeley Previously Published Works

Title

Long-Term Earth-Moon Evolution With High-Level Orbit and Ocean Tide Models

Permalink

https://escholarship.org/uc/item/16h3d65k

Journal

Journal of Geophysical Research Planets, 126(12)

ISSN

2169-9097

Authors

Daher, Houraa Arbic, Brian K Williams, James G et al.

Publication Date

2021-12-01

DOI

10.1029/2021je006875

Peer reviewed



JGR Planets

RESEARCH ARTICLE

10.1029/2021JE006875

Key Points:

- Long-term Earth-Moon system evolution is estimated with backwards-in-time integrations using high-level orbit and ocean tide models
- Rapid Earth rotation reduces paleotidal energy dissipation rate relative to paleotidal forcing. Ocean basin geometry is another key factor
- Tidal and core/mantle boundary dissipation within the Moon significantly impact the orbital evolution from about 3–4.5 Ga in the past

Supporting Information:

Supporting Information may be found in the online version of this article.

Correspondence to:

B. K. Arbic, arbic@umich.edu

Citation:

Daher, H., Arbic, B. K., Williams, J. G., Ansong, J. K., Boggs, D. H., Müller, M., et al. (2021). Long-term Earth-Moon evolution with high-level orbit and ocean tide models. *Journal of Geophysical Research: Planets*, 126, e2021JE006875. https://doi.org/10.1029/2021JE006875

Received 22 FEB 2021 Accepted 14 SEP 2021

Author Contributions:

Conceptualization: Brian K. Arbic, James G. Williams, Adam C. Maloof, Jerry X. Mitrovica

Data curation: Brian K. Arbic, Michael Schindelegger

Funding acquisition: Brian K. Arbic Investigation: Houraa Daher, Brian K. Arbic, James G. Williams, Michael Schindelegger, Eliana B. Crawford Methodology: Brian K. Arbic, James G. Williams, Dale H. Boggs, Malte Müller, Michael Schindelegger, Bruce D. Cornuelle, Oliver B. Fringer, Simon J. Lock, Dimitris Menemenlis

© 2021. The Authors.

This is an open access article under the terms of the Creative Commons Attribution License, which permits use, distribution and reproduction in any medium, provided the original work is properly cited.

Long-Term Earth-Moon Evolution With High-Level Orbit and Ocean Tide Models

Houraa Daher^{1,2} , Brian K. Arbic^{3,4,5} , James G. Williams⁶ , Joseph K. Ansong^{3,7} , Dale H. Boggs⁶ , Malte Müller⁸ , Michael Schindelegger⁹ , Jacqueline Austermann¹⁰ , Bruce D. Cornuelle¹¹, Eliana B. Crawford^{3,12,13} , Oliver B. Fringer¹⁴ , Harriet C. P. Lau^{15,16} , Simon J. Lock¹⁷ , Adam C. Maloof¹⁸, Dimitris Menemenlis⁶ , Jerry X. Mitrovica¹⁶, J. A. Mattias Green¹⁹ , and Matthew Huber²⁰

¹Department of Climate and Space Sciences and Engineering, University of Michigan, Ann Arbor, MI, USA, ²Rosenstiel School for Marine and Atmospheric Science, University of Miami, Miami, FL, USA, ³Department of Earth and Environmental Sciences, University of Michigan, Ann Arbor, MI, USA, ⁴Institut des Géosciences de L'Environnement (IGE), Grenoble, France, ⁵Laboratoire des Etudes en Géophysique et Océanographie Spatiale (LEGOS), Toulouse, France, ⁶Jet Propulsion Laboratory, California Institute of Technology, Pasadena, CA, USA, ⁷Department of Mathematics, University of Ghana, Accra, Ghana, ⁸Norwegian Meteorological Institute, Oslo, Norway, ⁹Institute of Geodesy and Geoinformation, University of Bonn, Bonn, Germany, ¹⁰Department of Earth and Environmental Sciences, Columbia University, New York, NY, USA, ¹¹Scripps Institution of Oceanography, University of California, La Jolla, CA, USA, ¹²Swift Navigation, San Francisco, CA, USA, ¹³Department of Physics, Kenyon College, Gambier, OH, USA, ¹⁴Department of Civil and Environmental Engineering, Stanford University, Stanford, CA, USA, ¹⁵Department of Earth and Planetary Sciences, University of California, Berkeley, CA, USA, ¹⁶Department of Earth and Planetary Sciences, Harvard University, Cambridge, MA, USA, ¹⁷Division of Geological and Planetary Sciences, California Institute of Technology, Pasadena, CA, USA, ¹⁸Department of Geosciences, Princeton University, Princeton, NJ, USA, ¹⁹School of Ocean Sciences, Bangor University, Menai Bridge, UK, ²⁰Department of Earth, Atmospheric, and Planetary Sciences, Purdue University, West Lafayette, IN, USA

Abstract Tides and Earth-Moon system evolution are coupled over geological time. Tidal energy dissipation on Earth slows Earth's rotation rate, increases obliquity, lunar orbit semi-major axis and eccentricity, and decreases lunar inclination. Tidal and core-mantle boundary dissipation within the Moon decrease inclination, eccentricity and semi-major axis. Here we integrate the Earth-Moon system backwards for 4.5 Ga with orbital dynamics and explicit ocean tide models that are "high-level" (i.e., not idealized). To account for uncertain plate tectonic histories, we employ Monte Carlo simulations, with tidal energy dissipation rates (normalized relative to astronomical forcing parameters) randomly selected from ocean tide simulations with modern ocean basin geometry and with 55, 116, and 252 Ma reconstructed basin paleogeometries. The normalized dissipation rates depend upon basin geometry and Earth's rotation rate. Faster Earth rotation generally yields lower normalized dissipation rates. The Monte Carlo results provide a spread of possible early values for the Earth-Moon system parameters. Of consequence for ocean circulation and climate, absolute (un-normalized) ocean tidal energy dissipation rates on the early Earth may have exceeded today's rate due to a closer Moon. Prior to ~3 Ga, evolution of inclination and eccentricity is dominated by tidal and core-mantle boundary dissipation within the Moon, which yield high lunar orbit inclinations in the early Earth-Moon system. A drawback for our results is that the semi-major axis does not collapse to near-zero values at 4.5 Ga, as indicated by most lunar formation models. Additional processes, missing from our current efforts, are discussed as topics for future investigation.

Plain Language Summary Tidal dissipation in Earth's oceans and solid body cause the distance to the Moon and the length of day to increase over time. Tides also change the eccentricity and tilt of the lunar orbit, and Earth's obliquity (the tilt between the equator plane and the ecliptic plane of our orbit around the Sun). This paper attempts to calculate the evolution of the Earth-Moon system over the whole of Earth's history using sophisticated ocean tide and orbit models. Over long time scales, the rate at which tidal energy is being dissipated is affected by the geometrical configuration of the continents, the length of day, and mean sea level, which is affected by plate tectonic forces and the presence or absence of large ice caps. The faster rotating Earth of the past was less efficient at dissipating energy and the present placement of the continents enhances some tides due to resonances. In addition, tidal dissipation in the Moon slows the orbit evolution by absorbing energy from the orbit and there was a time in the distant past when the Moon's tidal dissipation was large. The evolution of the Earth-Moon system is complex and uncertain, but it can be addressed with advanced models.

DAHER ET AL. 1 of 39



Project Administration: Brian K. Arbic Resources: Jacqueline Austermann, Harriet C. P. Lau, Dimitris Menemenlis, J. A. Mattias Green, Matthew Huber Software: Brian K. Arbic, Dale H. Boggs, Malte Müller Supervision: Brian K. Arbic, James G. Williams, Joseph K. Ansong Validation: Simon J. Lock, Adam C.

Visualization: Brian K. Arbic, Michael Schindelegger

Writing – original draft: Houraa Daher, Brian K. Arbic, James G. Williams, Joseph K. Ansong, Malte Müller, Michael Schindelegger, Bruce D. Cornuelle, Harriet C. P. Lau, Adam C. Maloof, Jerry X. Mitrovica, J. A. Mattias Green, Matthew Huber

Writing – review & editing: Brian K. Arbic, James G. Williams, Michael Schindelegger, Bruce D. Cornuelle, Harriet C. P. Lau, Simon J. Lock, Adam C. Maloof, Jerry X. Mitrovica, J. A. Mattias Green. Matthew Huber

1. Introduction

At the present day, the Moon passes over the same terrestrial longitude every 24.8 hr, on average. The principal lunar semi-diurnal tide, M_2 , has half this period, 12.4 hr. The second largest diurnal tidal constituent, O_1 , has a period of 25.8 hr. Energy dissipation from these tides and other semi-diurnal and diurnal constituents, in both the ocean and the solid Earth, cause the semi-major axis (a) of the lunar orbit around Earth to increase, and Earth's sidereal rotation rate (ω_E) to decrease (e.g., J. G. Williams & Boggs, 2016). The obliquity (ε) of Earth's equator plane to the ecliptic plane, and the eccentricity (e) and inclination (i) of the lunar orbit, also change due to the action of tides on Earth. In addition, dissipation from tides within the Moon, and from coupling at the lunar core-mantle boundary, affect the evolution of a, i, and e (e.g., J. G. Williams et al., 2001). Past and present tidal dissipation, and the related evolution of the Earth-Moon system, are the main subjects of this study.

Our novel approach to long-term Earth-Moon evolution combines two numerical modeling tools. An explicit high-level (i.e., not idealized) ocean tide model is used to simulate ocean tides over geological time, during which both Earth's rotation rate and ocean basin geometries have undergone substantial changes. Our ocean tide model (Schindelegger et al., 2018) computes the self-attraction and loading (SAL) term (Farrell, 1972; Hendershott, 1972), described in Section 4.1, with a method that is accurate, convenient, and computationally efficient. A "high-level" orbital dynamics model (J. G. Williams & Boggs, 2016), which includes effects of tides and core-mantle boundary dissipation within the Moon (J. G. Williams & Boggs, 2015; J. G. Williams et al., 2001), is used in conjunction with the ocean tide model results to simulate Earth-Moon history. The orbital dynamics model begins at the present-day and is run backwards over 4.5 billion years (4.5 Ga), the approximate age of the Earth-Moon system.

The ultimate, overarching goal of this research is to link our backward Earth-Moon system results with evolution models of the early Earth-Moon system (e.g., Benz et al., 1986, 1987, 1989; Cameron, 1997; Cameron & Benz, 1991; Cameron & Ward, 1976; Canup & Asphaug, 2001; Ćuk et al., 2016, 2019; Hartmann & Davis, 1975; Lock et al., 2018; Melosh & Kipp, 1989, amongst many), which generally begin with a collision between Earth and a Mars-sized body at about 4.40–4.54 Ga. A connection is made here between our predicted backwards orbital evolution trajectories and forward evolution models of the early Earth-Moon system. Similar efforts will be advanced in future work, after additional processes are included, as discussed in Section 8.3.

Below, we introduce tidal energy dissipation, and the processes that control it on geological time scales, in more detail. We also outline the paper goals and organization.

1.1. Tidal Energy Dissipation

The energy dissipation of tides on Earth decreases Earth's rotation rate and increases Earth-Moon distance (Cartwright, 1993; Darwin, 1892; Goldreich, 1966; Hansen, 1982; Kagan & Sundermann, 1996; Kaula, 1964; MacDonald, 1964; W. Munk, 1968; Ray, 1994; Rubincam, 2016; Touma & Wisdom, 1994). Lunar laser ranging reveals that the present-day 3.7 TW tidal energy dissipation rate (Egbert & Ray, 2003) is associated with a 3.8 cm/year increase in the geocentric lunar orbit semi-major axis (Dickey et al., 1994; J. Müller et al., 2019; J. G. Williams & Boggs, 2016; J. G. Williams et al., 1978). Tidal dissipation also increases Earth's obliquity ε (J. G. Williams & Boggs, 2016). Here we are referring to the mean value of obliquity, but climatically important variations in obliquity and other Earth-Moon system parameters, as described by Milankovitch cycles, also change over geological time. The present-day dissipation rate is dominated by tides in the ocean, with small contributions from dissipation in the solid Earth (e.g., Ray et al., 2001). However, some have argued that dissipation in the early Earth-Moon system (the first 100 million to one billion years or so) was predominantly in the solid Earth (Ross & Schubert, 1989). Complex rotational coupling between the core and the mantle exert torques that can also affect Earth's length of day (e.g., Correia, 2006; Greff-Lefftz & Legros, 1999). The evolution of solid Earth dissipation and core-mantle coupling is beyond the scope of the analysis here, but is discussed as a topic of future investigation in Section 8.3.

In discussions of tidal dissipation over geological time, it is important to distinguish between the absolute value of dissipation, and dissipation relative to astronomical forcing factors, which change over geological time due to changes in Earth-Moon distance and other Earth-Moon system parameters. Relative to astronomical forcing factors, present-day ocean tidal energy dissipation rate is exceptionally high; however, the absolute

DAHER ET AL. 2 of 39



(un-normalized) present-day dissipation rate is not necessarily exceptionally high. Later, we will define precisely " $k \sin \chi$ " factors for the phase-shifted potential from tides. Here, k is the Love number associated with the gravitational potential, and χ is a frictional phase lag. The " $k \sin \chi$ " factors, commonly used in the orbital dynamics literature (e.g., J. G. Williams & Boggs, 2016), serve as proportionality agents between tidal energy dissipation rates, commonly discussed in the oceanography literature, and astronomical forcing parameters. Following J. G. Williams and Boggs (2016), we use the " $k \sin \chi$ " formulation when discussing the impacts of tides on Earth on Earth-Moon system evolution. Our discussion of the impacts of tidal dissipation within the Moon employs an alternative formulation based upon k/Q, where Q is the quality factor of a resonance (J. G. Williams et al., 2001); later we will relate the two formulations via $Q = k/k \sin \chi$.

If $k \sin \chi$ factors are held constant at present-day values, a backwards extrapolation in time yields the "Gerstenkorn event," a collision between Earth and Moon at about 1.6 Ga (Bills & Ray, 1999; Gerstenkorn, 1955, 1967; 1969; Lambeck, 1977). If the Gerstenkorn event had taken place, the Moon would have an age of only 1.6 Ga, much less than the 4.40-4.54 Ga age of the Earth-Moon system extrapolated from geochemical and geochronological evidence (e.g., Barboni et al., 2017; Borg et al., 2011; Kruijer & Kleine, 2017; Lock et al., 2020; Maurice et al., 2020). Therefore, the $k \sin \gamma$ factors must have been lower throughout most of Earth-Moon history. We discuss potential reasons for lower $k \sin \chi$ factors below. We acknowledge that $k \sin \chi$ factors likely were larger than present-day values for short intervals. Simulations by Egbert et al. (2004), Arbic, MacAyeal, et al. (2004), Arbic et al. (2008), Griffiths and Peltier (2009), Green (2010), and others suggest that tides and tidal energy dissipation rates during the recent ice ages (for which the Earth-Moon distance was essentially equal to the present-day value) were exceptionally large, due to a reduced shelf area associated with lower sea levels (Arbic & Garrett, 2010; Arbic et al., 2009). Though shelves dissipate most of the present-day tidal energy, their removal counterintuitively yields a greater global tidal dissipation because open-ocean tides become much larger than they are today. Because the recent ice ages represent a short timespan (~several hundred thousand years) relative to the 4.5 Ga timescales considered in this paper, we do not consider the effects of ice age tides further in this paper. Similarly, we do not attempt to consider Milankovitch scale orbital variations (Levrard & Laskar, 2003; Lourens et al., 2001; Morrow et al., 2012).

Ocean tidal energy dissipation rate depends on the strengths of tidal currents, which, as with elevations, are affected by resonances in the tidal system. Present-day open-ocean tides are thought to be in a state of (damped) resonance, because the time scale for tides to cross ocean basins—set by basin length scales and the phase speed \sqrt{gH} of shallow-water waves—is comparable to tidal forcing periods. Here, g is gravitational acceleration and H is the resting (unperturbed) water column depth. The dependence of tidal phase speeds on H makes clear that mean sea level, shaped on long time scales by tectonic forces and the presence or absence of large ice sheets, is a critical factor in ocean tide evolution. In coastal seas, where H, tidal phase speed, and horizontal length scales are smaller than in the open-ocean, additional resonances are possible depending on the precise geometries of the region in question. For present-day conditions, numerous coastal locations, such as Hudson Strait, the English Channel, the Bay of Fundy, the Patagonian Shelf, and so on, resonate near the semi-diurnal and diurnal tidal frequencies (Arbic & Garrett, 2010; Arbic et al., 2007, 2009; C. Garrett, 1972; Heath, 1981; Skiba et al., 2013; Webb, 1976; Wunsch, 1972). Arbic et al. (2009) and Arbic and Garrett (2010) modeled global tides as a system of two coupled oscillators, one (the open-ocean) with much greater mass than the other (the coast), and demonstrated that regions of large coastal tides have a substantial back-effect on the open-ocean tides.

Oceanic normal modes (M. Müller, 2007, 2008a, 2008b; Platzman, 1984), also called free oscillations, provide a more sophisticated understanding of tidal resonance. As with the normal modes of a vibrating drum, oceanic normal modes represent the frequencies and spatial structures that the ocean would vibrate at and with if left to oscillate freely. If the free oscillations have periods and spatial structures that match those of the astronomical forcing relatively well, then the tidal response will be large. The horizontal length scales of tides are set by the Rossby radius of deformation L_d , given by

$$L_d = \frac{\sqrt{gH}}{f}. (1)$$

Here the Coriolis parameter is

$$f = 2\omega_E \sin(\phi),\tag{2}$$

where ϕ is latitude.

DAHER ET AL. 3 of 39



1.2. Effects of Basin Geometries and Earth's Rotation Rate

Oceanic normal modes, ocean tidal amplitudes, and the $k \sin \chi$ factors, depend on ocean basin geometry; seafloor bathymetry, continental configuration, shoreline roughness, and hypsometry. The present-day (PD) continental configuration and value of mean sea level yields anomalously large tides, in both open-ocean and coastal areas, At times in the past when paleogeometries were not well-placed for resonance, tides would have been substantially smaller than they are today. For instance, during the era of the Pangean supercontinent, ocean basins were much larger and the basin traverse times and tidal periods were not as well-matched as they are today. Green and Huber (2013) found that global ocean tidal dissipation rates in the relatively well-constrained 55 Ma paleogeometry are only about one half the present-day value. They also found that the narrower Atlantic was not as conducive to tidal resonance as it is in the present-day. Green et al. (2017) explored a range of continental configurations over the past 252 Ma, and found that global tidal energy dissipation rates were generally far below the present levels, consistent with Ooe's (1989) study of the M₂ tidal constituent in the Permian ocean, and with results from Poliakow (2004). However, because plate tectonics drives a continuous opening and closing of ocean basins (Wilson, 1966), basin geometries resembling the present-day geometry likely existed in the past. In the Phanerozoic, ocean basins have come and gone on a timescale of about 100–250 million years (Boulila et al., 2018; Nance & Murphy, 2013; Zaffos et al., 2017), much less than the 4.40–4.54 Ga age of the Earth-Moon system, although the recurrence intervals may have varied further back in time (Brown et al., 2020; Evans, 2013; Piper, 2018). Because of its cyclical nature, basin geometry is unlikely to be the sole reason behind the lower k sin χ factors over most of the Earth-Moon history (Bills & Ray, 1999).

Another mechanism for lower $k \sin \chi$ factors in the geological past is tied to Earth's rotation rate. G. E. Williams (2000) inferred from tidal rhythmite sediments that in the late Neoproterozoic (640 Ma), the length of day was 21.9 \pm 0.4 hr. Using idealized ocean tide and orbital models, Hansen (1982) argued that shortly after the formation of the Moon at ~4.5 Ga, the length of the sidereal day was between 12 to 18 hr long. Using a different model, MacDonald (1966) determined from dynamical considerations a slightly different Earth rotation period between 9.9 and 13.1 hr just after the lunar formation. Hence, tidal horizontal length scales would have been shorter due to higher astronomical tidal forcing frequencies and the smaller Rossby radius resulting from a larger Coriolis parameter (Equations 1 and 2 with a larger value of ω_E). Bills and Ray (1999), averaging model output over multiple geometries, found lower tides and tidal energy dissipation rates in the geologic past because of a mismatch between the spatial scales of tidal forcing and oceanic normal modes having frequencies close to tidal frequencies; see also C. J. R. Garrett and Munk (1971). The reduction in the strength of tides with faster Earth rotation rates also was predicted in the idealized ocean tide model results of Hansen (1982), Webb (1982), and Kagan and Maslova (1994), and, more recently, in simulations of exoplanet tides by Blackledge et al. (2020).

1.3. Paper Goals

We examine the history of the Earth-Moon system over an assumed age of 4.5 Ga. We build upon a literature of Earth-Moon system modeling that tends to focus either on highly idealized approaches over the full time interval or more sophisticated approaches within narrow time slices. Here we employ two "high-level" (i.e., not idealized) tools that have, to our knowledge, not been used simultaneously in the study of long-term Earth-Moon evolution.

First, we use a state-of-the-art ocean tide model with four different realistic basin geometries: the PD geometry, and reconstructed paleogeometries from three distant epochs. The 55 million year (Ma) geometry is relatively well-constrained yet sufficiently different from the PD geometry that modeled 55 Ma tides depart significantly from modern tides (Green & Huber, 2013; Green et al., 2017). We also use paleogeometries from 116 Ma and 252 Ma reconstructions. The 252 Ma geometry is from the final amalgamation of the Pangean supercontinent and is therefore quite different from the other three geometries. We explore ocean tidal energy dissipation rate as a function of ocean geometry and Earth's rotation rate ω_E .

Second, we use more sophisticated orbital evolution models than those used in some previous studies. Kagan and Sundermann (1996), for instance, use orbital evolution models that account only for the dissipation of tides on Earth (i.e., not including tidal dissipation in the Moon), and that only calculate changes to ω_E and a. Our evolution model also accounts for changes in ε , i, and e due to tides on Earth, and additionally includes the effects of tides and the core-mantle boundary within the Moon (J. G. Williams et al., 2001). The latter can counteract the

DAHER ET AL. 4 of 39



effects of ocean tides and solid Earth tides on a, i, and e, especially during orbital evolution from 3 to 4.5 Ga. We compute the trajectories of the Earth-Moon system parameters ω_E , ε , a, e, and i with all four ocean basin geometries considered separately. In addition, we employ 1,000 Monte Carlo simulations that randomly select, for each value of Earth rotation rate considered, from results employing the four geometries. The Monte Carlo simulations roughly account for uncertainties in continental positions throughout geological time. A contrasting approach is taken by Waltham (2015), who uses a much simpler orbital dynamics model constrained by known present-day Earth-Moon system parameters and the near-zero value of a at 4.5 Ga to model the history of a, ω_E , ε , and Milankovitch cycles. Another recent effort, Tyler (2021), parameterizes the effects of continental configuration in a simple Earth-Moon system history model that fits inferences from geological proxies.

To simplify terminology, hereafter we will generally refer to "solid Earth tides" as simply "Earth tides." When referring to their combined effects, solid Earth tides and ocean tides will often be referred to as "terrestrial tides" or "tides on Earth." The combined effects of tides and core-mantle boundary effects within the Moon will at times be referred to as "Moon tides."

The discussion section of the paper establishes connections to several research threads in the literature. We compute the vertical component of the angular momentum of the Earth-Moon system, which Tian and Wisdom (2020) argue is a strong constraint on lunar formation and Earth-Moon system history. We compare our orbital model results with geological proxy results from tidal rhythmites. We compare our results near ~4 Ga with results from models of the early Earth-Moon system (Ćuk et al., 2016, 2019). We compute the torques of tides raised on Earth by the Moon. Following Zahnle and Walker (1987), Bartlett and Stevenson (2016) argued that these torques were overcome by atmospheric tides, thus stabilizing Earth rotation rate for a long period (perhaps ~2 Ga) during the Precambrian. Our ocean tide model results provide a useful test of the plausibility of the atmospheric tide stabilization mechanism. We discuss the evolution over geological time of three parameters that are critical for Earth's climate: (a) ε , which controls Earth's seasons, (b) the Milankovitch precession rate, a key parameter in the development of ice ages, and (c) ocean tidal dissipation, which is thought to exert a strong control on the oceanic meridional overturning circulation (W. Munk & Wunsch, 1998). Lower $k \sin \chi$ values in the distant past do not always translate to lower ocean tidal dissipation because the Moon in the distant past was closer than it is now. Finally, we briefly discuss implications of our research for exoplanets.

1.4. Paper Organization

Because this paper is written with disparate audiences in mind—Earth history specialists, geophysicists, physical oceanographers, and planetary scientists—we describe the basin geometry reconstructions, ocean tide model, and Earth-Moon orbital evolution model in some detail. After discussing the basin geometry reconstructions in Section 2, we provide the nomenclature on tidal arguments and frequencies necessary to understand the ocean tide and orbital dynamics models in Section 3. Subsequently, we detail the workings and results of the ocean tide model (Section 4), the orbital dynamics equations (Section 5), and the results and implications of our backwards integrations (Sections 6 and 7, respectively). Section 8 summarizes our work and looks forward to improvements we intend to make in future investigations.

2. Ocean Basin Geometry Reconstructions

The PD ocean basin geometry is taken from RTopo-2 (Schaffer et al., 2016), a self-consistent compilation of seafloor bathymetry, bedrock elevation, ice-sheet topography, and ice thickness. We use seafloor bathymetry as bottom depth in the open ocean and construct water column thickness under floating ice shelves by subtracting ice thickness below mean sea level from the bedrock depth. This global 1-min RTtopo-2 bathymetry is mapped to the computational grid of the ocean tide model (Section 4.1) by forming cell averages and setting shallow depths above the 5-m contour to 5 m.

Paleogeographies are poorly constrained by observations and affected by a number of processes. For instance, seafloor spreading rates control seafloor roughness, which influences damping of tides in the open ocean (Egbert & Ray, 2000, 2001, 2003). Mean sea level is controlled by tectonic forces and the presence or absence of large ice caps. Shoreline "roughness" (indentations and other fractal-like features), which also affects tides and tidal dissipation, is controlled by glacioeustasy and numerous other geological processes. For example, the raising and

DAHER ET AL. 5 of 39



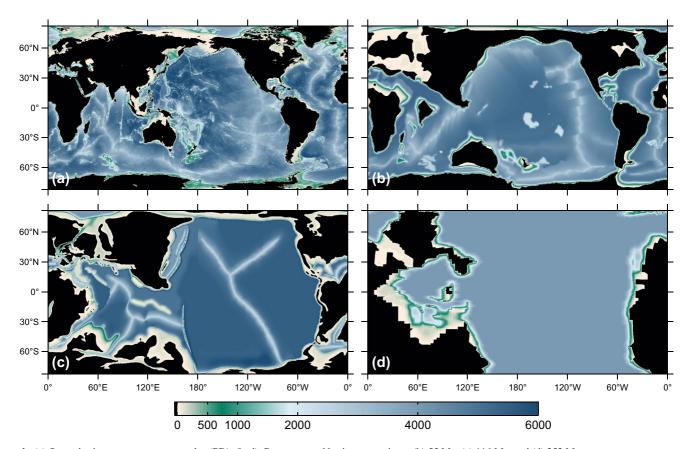


Figure 1. (a) Ocean basin geometry at present-day (PD). (b-d): Reconstructed basin geometries at (b) 55 Ma, (c) 116 Ma, and (d) 252 Ma.

lowering of sea level during glacial-interglacial cycles promotes the development of fjord and/or fluvio-estuarine indentation of the shoreline. In Section 8, we will consider some statistical approaches that could be applied to the estimation of paleogeographies. For the present paper, we take reconstructed paleogeographies, as they are, from other studies.

The 55, 116, and 252 Ma reconstructed paleogeographies are based upon work done in Green and Huber (2013), Herold et al. (2014), and Green et al. (2017). The paleogeographies are based upon tectonic reconstructions from R. D. Müller, Sdrolias, Gaina, and Roest (2008) for 55 Ma, Scotese and Golonka (1992) for 116 Ma, and R. D. Müller et al. (2016) for 252 Ma. The methodology used to map tectonic data into bathymetry data is outlined in Herold et al. (2014). Basin depths are computed from the age-depth relationship derived by Stein and Stein (1992). Where oceanic crust is not available for a time slice a symmetric mid-ocean ridge spreading was assumed, and seafloor spreading isochrons from the conjugate plate were applied. In regions where no data were available from the conjugate plate, interpolation between available isochrons and the adjacent plate margin was used (R. D. Müller, Sdrolias, Gaina, & Roest, 2008; R. D. Müller, Sdrolias, Gaina, Steinberger, & Heine, 2008). Large igneous provinces (LIPs) were reconstructed from modern LIP outlines and an estimate of the palaeo-LIP height based on Schubert and Sandwell (1989). The depths then were modified to accommodate sediment thickness based on the age-latitude relationship (R. D. Müller, Sdrolias, Gaina, Steinberger, & Heine, 2008) and local ocean drilling data (Herold et al., 2014). Because detailed information for the 252 Ma time slice was not available, features such as LIPs and mid-ocean ridges were not included.

Maps of the PD and three deep-time basin geometries are given in Figure 1. Aside from differences in continental locations, another clear difference between the maps is the relative smoothness of the shorelines and bathymetries in the reconstructed geometries. Green et al. (2017) showed that if the PD geometry is smoothed in a manner similar to that seen in the paleo-reconstructions, the PD tidal dissipation increases by about 60%, suggesting therefore that tidal energy dissipation rates in simulations with smoother paleogeographies may represent over-estimates.

DAHER ET AL. 6 of 39



3. Tidal Arguments and Frequencies

This section defines some of the nomenclature surrounding tidal arguments and frequencies. The nomenclature is used in both Section 4, on tide modeling, and Section 5, on the orbital evolution model. The evolution rates for orbit elements, Earth's rotation and obliquity are given in Section 5.

The tide-raising potential on Earth is expressed with spherical harmonic functions of degree 2; degree 3 and higher terms are small and often ignored. The degree 2 functions can be represented with a matrix in a Cartesian frame (J. G. Williams & Boggs, 2016):

$$U_{ij} = \left(\frac{a}{r}\right)^3 u_i u_j. \tag{3}$$

The u_i and u_j are components of unit vectors from the Earth toward the Moon or Sun in a frame rotating with the Earth. The center-to-center distance is r. Tides on the Moon can be expressed with analogous Moon-centered functions toward the Earth and Sun (J. G. Williams & Boggs, 2015). Combinations of the U_{ij} factors, matrix elements also known as Cartesian factors, play a central role in the orbital dynamics equations of Section 5.1. Separate U_{ij} functions for each tidal component $(M_2, O_1, M_f, \text{etc.})$ are distinguished by an additional subscript q.

The Cartesian factors define the relative amplitudes of different tidal constituents. The Cartesian factors use products of Cartesian coordinates $u_i u_j$, but they are equivalent to spherical harmonic functions for certain frequencies. In J. G. Williams and Boggs (2016), the Cartesian factors were computed using accurate orbit expansions with numerical coefficients (Chapront-Touzé & Chapront, 1988, 1991). Because the numerical coefficients would not be constant during evolution, here we replace them with analytical expansions for an elliptical orbit. We develop Fourier series, in Section 5.1, for the Cartesian factors. The Fourier series amplitudes depend on obliquity, inclination, semi-major axes, and eccentricities and angles that depend on Earth's rotation and orbit mean anomaly, node, and mean longitudes of Sun and Moon.

A degree-2 tidal potential W_2 causes a distortion of the Earth or the Moon. The potential W_2 can be expressed with the U_{ij} . The change in potential due to elastic deformation is given by k_2W_2 , where k_2 is the potential Love number. When dissipation is present, we need frequency dependent Love numbers k_{2mq} and phase shifts χ_{2mq} . Here, $\sin \chi_{2mq}$ is equivalent to $1/Q_{iidal}$, where Q_{iidal} is the "quality factor" associated with the forced-damped tidal system. At the Earth, spherical harmonic order m is 0, 1, or 2 for long period, diurnal, and semi-diurnal tides, respectively. At the Moon, we are interested in the potential from tides raised by Earth and the Sun. These potentials for each tidal frequency are proportional to squares of linear combinations of the U_{ij} functions times $k_{2mq}\cos\chi_{2mq}$. These potentials are summed over the series of tidal terms $(M_2, K_1, O_1, \text{ etc.})$ indicated with subscripts 2mq. The tidal response of the ocean is complicated by the shape of the oceans and other considerations described earlier, causing additional terms with various degrees and orders. For evolution, the potential response terms V_{2mq} with the same degree 2, order m and tidal constituent q as each tide-raising term are the most important for secular changes in the energy transfer and dissipation rates. Other combinations give periodic power oscillations.

Each U_{ijq} has an associated orbit argument that depends on time. Part of that argument depends on θ , the sidereal rotation angle of Earth, that is, the angle between the intersection of the equatorial and ecliptic planes (equinox) and the Greenwich zero longitude. Part of the argument, ζ_q , depends on the lunar orbit. For example, $\zeta_0 = 0$ is associated with the K_1 and K_2 tides and $\zeta_1 = 2L$ is associated with the M_2 , O_1 , and M_f tides, where L is the Moon's mean orbit longitude. The rotation angle θ enters the argument of the potential with product $m\theta$ so that the argument of each component of V_{2mq} is $m\theta + \zeta_{2mq}$ or $m\theta - \zeta_{2mq}$ for eastward and westward propagating waves, respectively. Eastward and westward refer to the direction of propagation with respect to the mean direction of the tide-raising body (Moon or Sun). A "+" or "-" is added to the subscripts of diurnal and semi-diurnal tides to distinguish the two directions. Long period (zonal) tides have no longitude dependence and no "+" or "-." The eastward propagating tides are generally smaller and are ignored in our integrations of the Earth-Moon evolution equations of Section 5.1; however, they are included in that section for the sake of completeness. The K_1 and K_2 tides do not propagate eastward or westward with respect to the mean direction of Moon or Sun.

The "Delaunay angles" are polynomial expressions for lunar mean anomaly l, solar mean anomaly l', lunar argument of latitude F, and elongation of the Moon from the Sun D. In addition, Ω is the node of the lunar orbit plane on the ecliptic plane, and lunar mean longitude $L = F + \Omega$ and solar mean longitude L' = L - D are useful; see

DAHER ET AL. 7 of 39



Table 1Values of Doodson Numbers, Delaunay Angles, Tidal Arguments, Tidal Frequencies (ω), and Integer Sets j_{Mq} , j_{Wq} , and $j_{\Omega q}$ (See Text), for the 14 Tidal Constituents Used in Our Orbital Dynamics Model^a

Constituent	Doodson number	Delaunay angle	Tidal argument	Frequency ω	j_M	j_W	j_{Ω}
Long-period tides							
\mathbf{M}_f	075,555	$2F + 2\Omega$	2L	2n	2	2	2
\mathbf{M}_m	065,455	l	l	$\frac{dl}{dt} = n - \frac{d\overline{\omega}}{dt}$	1	0	0
Diurnal tides							
K_1	165,555	Constant	θ	$\omega_{\!\scriptscriptstyle E}$	0	0	0
O_1	145,555	$2F + 2\Omega$	$\theta - 2L$	$\omega_E - 2n$	2	2	2
P_1	163,555	$2F + 2\Omega - 2D$	$\theta - 2L'$	$\omega_E - 2n'$	0	0	0
Q_1	135,655	$2F + 2\Omega + l$	$\theta - 2L - l$	$\omega_E - 2n - \frac{dl}{dt} = \omega_E - 3n + \frac{d\overline{\omega}}{dt}$	3	2	2
$\Omega\left(K_{1} nodal\right)$	165,565	Ω	$ heta-\Omega$	$\omega_E - rac{d\Omega}{dt}$	0	0	1
L + F (O ₁ nodal)	145,545	$2F + \Omega$	$\theta - L - F$	$\omega_E - \frac{d(L+F)}{dt} = \omega_E - 2n + \frac{d\Omega}{dt}$	2	2	1
Semi-diurnal tides							
K_2	275,555	Constant	2θ	$2\omega_E$	0	0	0
M_2	255,555	$2F + 2\Omega$	$2\theta - 2L$	$2\omega_E - 2n$	2	2	2
S_2	273,555	$2F + 2\Omega - 2D$	$2\theta - 2L'$	$2\omega_E-2n'$	0	0	0
N_2	245,655	$2F + 2\Omega + l$	$2\theta - 2L - l$	$2\omega_E - 2n - \frac{dl}{dt} = 2\omega_E - 3n + \frac{d\overline{\omega}}{dt}$	3	2	2
$\Omega\left(K_2 \text{ nodal}\right)$	275,565	Ω	$2\theta - \Omega$	$2\omega_{\!E} - rac{d\Omega}{dt}$	0	0	1
L + F (M ₂ nodal)	255,545	$2F + \Omega$	$2\theta - L - F$	$2\omega_E - \frac{d(L+F)}{dt} = 2\omega_E - 2n + \frac{d\Omega}{dt}$	2	2	1

^aDoodson numbers follow the convention used in J. G. Williams and Boggs (2016, see their page 98) and Petit and Luzum (2010, see their Table 6.7).

J. G. Williams and Boggs (2016) for a more comprehensive description. Table 1 links the 14 tidal constituents considered in the orbital dynamics model of Section 5 with their tidal arguments ($m\theta - \zeta_{2mq}$ for diurnal and semi-diurnal tides and ζ_{2mq} for long period tides), their Doodson Numbers, and their Delaunay angles. The 14 constituents include the two largest long-period tides, the four largest diurnal tides, the four largest semi-diurnal tides, and the diurnal and semi-diurnal node (Ω) and L + F terms. The Ω and L + F tides, which as indicated in Table 1 differ by the nodal frequency from larger constituents, have small amplitudes but a disproportionately large influence on the lunar inclination i, as can be seen in Table 6.

Tidal energy dissipation rate depends on the product of the tide-raising potential and the derivative of the distorted potential. The flow of tidal energy is complicated, but long time averages of the energy dissipation rate are proportional to the squares of the amplitudes of individual tidal constituents. More generally, the tidal energy dissipation rates and tide-induced Earth-Moon system evolution rates of Section 5.1 depend on products of linear combinations of the U_{ij} functions times $k_{2mq} \sin \chi_{2mq}$ times angular rates that involve Earth's rotation rate ω_E and the sidereal mean motion of the Moon n.

The frequencies (ω) of the 14 tidal constituents considered in the orbital dynamics model also are given in Table 1. The sidereal mean motion of the Sun is denoted by n'. The rate of change of the longitude of perigee, $d\bar{\omega}/dt$, is given by

$$\frac{d\overline{\omega}}{dt} = \frac{3}{4} \frac{{n'}^2}{n} + \frac{225}{32} \frac{{n'}^3}{n^2} + \frac{4071}{128} \frac{{n'}^4}{n^3} + \frac{265493}{2048} \frac{{n'}^5}{n^4},\tag{4}$$

DAHER ET AL. 8 of 39



and the nodal rate $d\Omega/dt$ is given by

$$\frac{d\Omega}{dt} = -\frac{3}{4} \frac{{n'}^2}{n} + \frac{9}{32} \frac{{n'}^3}{n^2} + \frac{273}{128} \frac{{n'}^4}{n^3}.$$
 (5)

The nodal rate is negative over the parameter space considered in this study.

Three integer sets, j_{Mq} , j_{Wq} , and $j_{\Omega q}$, are used in some of the expressions in Section 5.1. These integer sets are related to the Delaunay angles in ζ_q . In the orbit arguments ζ_q , the integer j_{Mq} counts the number of monthly angles, j_{Wq} is associated with dependence on the argument of perigee $(L-\Omega-l)$, and $j_{\Omega q}$ is associated with dependence on the node Ω . The values of j_{Mq} , j_{Wq} , and $j_{\Omega q}$ for the 14 tidal constituents used in the orbital dynamics model are given in Table 1.

4. Ocean Tide Model

4.1. Description of Ocean Tide Model

The paleotide simulations are run separately from the orbital dynamics model. Due to the much higher computational cost of the ocean tide model, we perform a relatively small number of ocean tide runs, the results of which can then be pulled into the orbital dynamics model runs done later. Specifically, we simulate ocean tides for a discrete set of Earth rotation rates, and for four different basin geometries (PD, 55 Ma, 116 Ma, and 252 Ma), with the model described in Schindelegger et al. (2018). The model accurately computes the self-attraction and loading (SAL) term (Farrell, 1972; Hendershott, 1972)—described below—inline, as the model steps through time. SAL, a critical component in ocean tide simulations, is often treated iteratively (Arbic, Garner, et al., 2004; Egbert et al., 2004) due to the computational expense of the spherical harmonic transformations underlying an exact SAL solution (Stepanov & Hughes, 2004). Schindelegger et al. (2018) found efficient spherical harmonic solvers, which rendered an inline SAL computation feasible; see also Vinogradova et al. (2015).

For each paleogeometry and discrete Earth rotation rate, ocean tide simulations are separately performed for an M_2 -like forcing and an O_1 -like forcing, with the Coriolis parameter and tidal forcing frequency adjusted accordingly. M_2 is the largest tidal constituent and accounts for about 2/3 of the present-day tidal energy dissipation rate. O_1 is the second largest diurnal tidal constituent, and the largest diurnal constituent that is forced solely by the Moon. We make the simplifying assumption that the ocean tide $k \sin \chi$ factors for the other semi-diurnal and diurnal tidal constituents included in our orbital dynamics model are equal to those of M_2 and O_1 , respectively. Because our ocean tide simulations are done with only M_2 and O_1 , our work here disregards nonlinear interactions between tidal lines of different frequencies, which can be important in coastal areas with strong tidal currents. We also hold the tidal forcing amplitudes (dependent on a) constant, and equal to their present-day values, in our ocean tide simulations, in order to keep the number of simulations manageable.

The ocean tide simulations employ sidereal Earth rotation rates

$$\omega_E = \frac{24 h}{T} \omega_E^{PD},\tag{6}$$

where T is a discrete period from the interval 6–24 hr (in steps of 2 hr) and ω_E^{PD} denotes the present-day value of ω_E (see Table 4). In the 55 Ma runs, we also perform experiments with T set to 21, 21.5, 22.5, and 23 hr, in order to resolve a resonant M_2 peak emerging near 22 hr for that particular geometry. In experiments with the present-day Earth rotation rate, we take the forcing periods of M_2 and O_1 to be equal to their present-day values. In simulations with faster Earth rotation rates, we assume that the M_2 and O_1 forcing frequencies are equal to $2\omega_E - 2n^{PD}$ and $\omega_E - 2n^{PD}$, respectively, where n^{PD} is the present-day value of lunar mean motion n, also given in Table 4. The Coriolis parameter is computed from Equation 2. In summary, we use the formulae for the frequencies of M_2 and O_1 given in Section 3, but with ω_E adjusted as above and with, for simplicity, n set to its present-day value in all cases. Later, within the orbital dynamics model, n will take on many values that are different from the present-day value. However, it is not possible to know ahead of time what these n values will be; hence, we employ the simple assumptions described above.

Schindelegger's model is based on a one-layer ocean tide model developed by Einšpigel and Martinec (2017). Here, the model is set up on a 1/8° latitude-longitude grid ranging from 86°S to 84°N and with vertical walls

DAHER ET AL. 9 of 39



Table 2Summary of Astronomical Forcing Parameters and Energetics for Our Ocean Tide Model Simulations^{a,b}

	M_2	O ₁
ω	$2\omega_E - 2n^{PD}$	$\omega_E - 2n^{PD}$
A (cm)	24.2334	10.0661
$1+k_2-h_2$	0.693	0.695
$KE (10^{17} \text{ J})$	1.629 (1.779)	0.158 (0.160)
$APE (10^{17} \text{ J})$	1.404 (1.344)	0.127 (0.088)
Energy dissipation rate (TW)	2.514 (2.435)	0.211 (0.173)

^aUpper half of the table lists frequencies ω, equilibrium tidal amplitudes A, and Love number combination $1 + k_2 - h_2$. $ω_E$ refers to sidereal Earth rotation rate, calculated from present-day Earth rotation rate $ω_E^{PD}$ (see Table 4) as $ω_E = [24hours)/T]ω_E^{PD}$, where T varies within 6–24 hr. n^{PD} is the present-day value of lunar mean motion, also given in Table 4. ^bLower half of the table specifies present-day values of global kinetic energy KE, available potential energy APE, and ocean tide energy dissipation rate, averaged over five tidal cycles in simulations with an optimally tuned constant linear drag. Values in parentheses are the corresponding altimetry-constrained estimates (Egbert & Ray, 2003) used for comparison and tuning.

placed at the northernmost parallel. The ocean tide model solves the shallow-water equations under the assumptions of incompressibility, constant seawater density, and the Boussinesq approximation (Gill, 1982). Here, for computational efficiency, we turn off the nonlinear momentum advection terms and eddy viscosity terms (see also Green et al., 2017), as is commonly done in barotropic (depth-averaged) tide models, where the horizontal length scales of interest are large and linear dynamics predominate. The mass conservation equation is:

$$\frac{\partial \zeta}{\partial t} + \nabla \cdot \vec{U} = 0, \tag{7}$$

where t is time, ζ is the tidal perturbation sea surface height, and \vec{U} is the depth-integrated volume transport $\vec{U} = \vec{u} (H + \zeta)$. Here, \vec{u} represents the two-dimensional horizontal velocity and H the undisturbed water depth. The momentum equation is:

$$\frac{\partial \vec{U}}{\partial t} + \vec{f} \times \vec{U} =$$

$$-g(H + \zeta)\nabla(\zeta - \zeta_{EO} - \zeta_{SAL}) - \vec{F}_b - \vec{F}_w, \tag{8}$$

where $\vec{f} = f\hat{k}$ is oriented along the local unit vertical vector \hat{k} , and $g = 9.80665 \text{ m s}^{-2}$ is gravitational acceleration. As is common in ocean

models, we neglect the variations in g from equator to pole. The equilibrium tidal forcing ζ_{EQ} , SAL term ζ_{SAL} , quadratic bed friction \vec{F}_b , and spatially constant linear drag \vec{F}_w are discussed below. To allow for model spin-up, in all runs performed here, we integrate for 20 days and analyze the last five tidal periods of model output. For each of the four ocean basin geometries used here, initial tests were employed to determine time step sizes required for numerical stability. These time steps are 3.0 s for the 252 Ma geometry, 4.0 s for the 55 Ma geometry, and 4.5 s for the 116 Ma and PD geometries.

The equilibrium tide ζ_{EQ} (e.g., Cartwright, 1977; Hendershott, 1981) is modified by a factor of $1 + k_2 - h_2$. The elastic Love numbers (h_2 and k_2 , respectively) account for the Earth tide deformation and the perturbation in gravitational potential resulting from this deformation (Farrell, 1972; Hendershott, 1972; Ray, 1998). The Love numbers for the diurnal tides differ from those for the semi-diurnal and long-period tides mainly because of the free-core nutation resonance (Wahr, 1981; Wahr & Sasao, 1981). For a single semi-diurnal tidal constituent,

$$\zeta_{EO} = A [1 + k_2 - h_2] \cos^2 \phi \cos[\omega t + 2\lambda + V],$$
 (9)

and for a single diurnal constituent,

$$\zeta_{EQ} = A [1 + k_2 - h_2] \sin(2\phi) \cos[\omega t + \lambda + V],$$
 (10)

where ϕ is latitude, and λ is longitude with respect to the Greenwich meridian. If we were to perform a multi-constituent simulation, V (the phase of the equilibrium tide), A, k_2 , h_2 , and ω , would all take on separate values for each tidal constituent. We ignore the slow nodal modulations of phase and amplitude, which must be considered in more precise analysis and prediction of present-day tides.

The frequencies, values of A, and values of $1 + k_2 - h_2$, for the M_2 and O_1 constituents that we directly simulate in this paper, are given in Table 2. For simplicity, all of the ocean tide simulations use present-day values of A and $1 + k_2 - h_2$, taken from the documentation of the TPXO6.2 tidal atlas (Egbert & Erofeeva, 2002). The A values are fixed because it is not feasible to perform simulations for all values of Earth-Moon distance and other Earth-Moon system parameters that we will encounter in our integration of the orbital dynamics equations.

The term ζ_{SAL} combines three effects, the direct gravitational attraction of water toward anomalous water masses (i.e., high or low tides), the deformation of the solid Earth under this anomalous mass loading, and the changes to Earth's gravitational field resulting from self-gravitation of the load-deformed Earth (Farrell, 1972;

DAHER ET AL. 10 of 39

Hendershott, 1972; Stepanov & Hughes, 2004). These effects are conveniently computed in the spectral domain, by splitting the ocean tide elevations into spherical harmonics, that is,

$$\zeta_{SAL,N} = \sum_{N} \frac{3\rho_{0}}{\rho_{earth}(2N+1)} (1 + k_{N}^{'} - h_{N}^{'}) \zeta_{N}, \tag{11}$$

where $\rho_0 = 1,035$ kg m⁻³ is a mean seawater density, $\rho_{earth} = 5,517$ kg m⁻³ is the average density of the solid earth, ζ_N refers to the degree N spherical harmonic of the tidal elevation ζ , and h_N' and k_N' are the degree-dependent load Love numbers, introduced by W. H. Munk and MacDonald (1960). As in Schindelegger et al. (2018), we use load Love numbers from Wang et al. (2012) and transform degrees $N = \{0,1\}$ to the center-of-figure frame. For Equation 11 to be weaved into the time-stepping procedure, the model must be capable of expanding instantaneous tidal elevations ζ into spherical harmonics, evaluating Equation 11, and transforming the so-derived spherical harmonic representation of SAL ($\zeta_{SAL,N}$) back to the model grid. We employ a high-performance spherical harmonic library (Schaeffer, 2013) to accomplish these tasks at each time step. The decomposition into ζ_N is truncated at degree N = 719, equivalent to a spatial resolution of $1/4^\circ$.

Damping terms are another important component of tide models (see Arbic, Garner, et al., 2004; Egbert et al., 2004). The quadratic bed friction term (Taylor, 1919) $\vec{F}_b = C_d \vec{U} |\vec{u}| / (H + \zeta)$, with a dimensionless drag coefficient C_d set to 0.0025, is standard in the tidal modeling literature, and predominantly dissipates energy on shelves characterized by strong tidal flows (e.g., Egbert & Ray, 2000; Jayne & St Laurent, 2001). Since the work of Jayne and St Laurent (2001), most barotropic tide models also have employed a parameterized topographic wave drag, which accounts for the breaking of internal tides that are generated by barotropic tidal flow over topographic features such as abyssal hills, seamounts, and shelf breaks (Egbert & Ray, 2000, 2001, 2003). Internal tides, a subject of intense interest in modern physical oceanography, are undulations of tidal frequency that lie on the interfaces of fluids of different density. See Arbic et al. (2018) and references therein for a review of global internal tide modeling.

There are many complexities involved in parameterizing wave drag for paleotide models. In most studies in the literature, wave drag acts linearly on tidal velocity, but with a strength that varies spatially according to stratification and topographic roughness. The spatial patterns of diurnal and semi-diurnal tidal energy dissipation rate differ from each other (Egbert & Ray, 2003; Skiba et al., 2013). Therefore, a wave drag scheme tuned for the M₂ constituent is not strictly appropriate for O₁. Furthermore, any wave drag parameterization we might choose to employ would not produce significant drag in the paleogeometries that are overly smooth. In the face of these difficulties, we employ a spatially constant linear drag $\vec{F}_w = C_w \vec{U}$ as a stand-in for parameterized topographic wave drag. We prescribe the same strength coefficient C_w (s⁻¹) in simulations of M_2 and O_1 . The use of a spatially constant linear drag bypasses the complexities of changing bathymetric roughnesses and bottom stratifications throughout deep time. Green et al. (2017) found only small sensitivities of deep-time tide models to the changes in drag strength that would result from changes in stratification. The assumption of relatively constant seafloor roughness throughout deep-time is more problematic, but is made here for simplicity. The C_w value was determined from tuning experiments under present-day conditions, with estimates of elevations, energies, and energy dissipation rates from satellite altimetry (Egbert & Erofeeva, 2002; Egbert & Ray, 2003) adopted as benchmarks. Simulations with C_w values of order (2.5 days)⁻¹ produce globally integrated M_2 and O_1 energies closest to the observations. Estimates of the global energy dissipation rate for each constituent are rather insensitive to the choice of C_w , as a higher weight on the linear drag typically is compensated by less dissipation due to quadratic bed friction.

The globally integrated tidal energy dissipation rates are computed during each simulation (at 15-min intervals) as the sum of the dissipation rates from \vec{F}_b and \vec{F}_w . We average the resulting time series over the last five forcing cycles of the respective constituent and compare this estimate of total tidal energy dissipation rate to the tidal power input P_{in} , given by

$$P_{in} = \rho_0 g \iint \left\langle \zeta_{EQ} \frac{\partial \zeta}{\partial t} \right\rangle dA \tag{12}$$

(Egbert & Ray, 2001, and references therein), where dA is an element of area, and angle brackets indicate time-averaging. In all of the ocean tide simulations performed for this study, the power inputs and energy dissipation rates

DAHER ET AL. 11 of 39



agree to within 1.7%, and the SAL term contributes less than 0.6% to the energy budget. This level of agreement between power input and energy dissipation rate, and the small contributions of the SAL term to the energy budget, are more than satisfactory for the present study.

The global time-averaged energy dissipation rates, kinetic energies (KE), and available potential energies (APE), from our preferred present-day M_2 and O_1 simulations with C_w set to $(2.5 \text{ days})^{-1}$, are given in Table 2. The modeled present-day O_1 dissipation rate is within ~20% of the rate inferred from satellite altimetry, and the modeled present-day M_2 rate is much closer to altimeter values. Instantaneous values of globally integrated KE and APE are computed as

$$KE = \frac{1}{2}\rho_0 \iint (H + \zeta)\vec{u} \cdot \vec{u} dA, \qquad APE = \frac{1}{2}\rho_0 g \iint \zeta^2 dA, \tag{13}$$

and time-averaging is then applied to obtain the values in Table 2. The modeled present-day O_1 APE value differs from the satellite altimeter value by 44%, while the other three model KE and APE values given in Table 2 differ from satellite altimeter values by 9% or less.

In order to display spatial maps of the tidal amplitudes in selected runs, we employ standard tidal harmonic analysis. This allows us to write the tidal elevations ζ at each grid point in terms of amplitude and phase lags, viz.

$$\zeta(\phi, \lambda) = \text{Amplitude}(\phi, \lambda)\cos[\omega t - \text{Phase}(\phi, \lambda)]. \tag{14}$$

4.2. Ocean Tide Model Results

Maps of M_2 tidal amplitudes, for T values (Equation 6) of 24, 16, and 8 hr, astronomical forcing amplitudes $A(1+k_2-h_2)$ equal to present-day values, and the four basin geometries, are given in Figure 2. For T=24 hr, there is a substantial decrease in North Atlantic amplitudes from the PD to 55 Ma geometry, consistent with results from Green and Huber (2013). Evidently, because the 55 Ma Atlantic is narrower, the Atlantic ocean is farther from resonance for the M_2 tide. The large Pacific tides in the 55 Ma, T=24 hr simulation are insufficient to keep the 55 Ma energy dissipation rate at the present-day level. For all four geometries, M_2 tidal amplitudes generally decrease as the rotation periods decrease. The 252 Ma, T=16 hr simulation represents an exception, with larger amplitudes than are seen in the 252 Ma, T=24 hr simulation. Visual inspection of Figure 2 indicates decreased horizontal length scales as the value of T decreases, consistent with the expected decrease in Rossby deformation radius (\sqrt{gH}/f) as f increases with increasing Earth rotation rates. Maps of the O_1 amplitudes (not shown for the sake of brevity) also display noticeably shorter horizontal length scales and smaller amplitudes as rotation rates increase.

Corresponding M_2 energy dissipation rate maps are given in Figure 3. The smaller tidal amplitudes generally seen in Figure 2 with increasing Earth rotation rate translate into smaller energy dissipation rates in Figure 3. Once again, the 252 Ma, T=16 hr simulation, which has larger dissipation rates than the 252 Ma, T=24 hr simulation, represents a notable exception. Inspection of the energy dissipation rate maps in the T=24 hr simulations suggests that regions of large dissipation rate over present-day continental shelf areas are not as prominent in the paleogeometries. We speculate that this may be due to the smoother shorelines and relative lack of indented bays in the paleogeometries, the latter associated in part with the lack of glaciation during those epochs. The O_1 dissipation maps are not shown but display similar trends as the M_2 maps.

The global M_2 and O_1 KE, APE, and energy dissipation rates, and the $k \sin \chi$ values inferred from the global energy dissipation rates, display a general tendency to become smaller as Earth's rotation rate increases (Figure 4). The energies, energy dissipation rates, and $k \sin \chi$ values are computed from simulations performed with all four basin geometries, and with the discrete set of T values from 6–24 hr. The M_2 and K_1 $k \sin \chi$ values are computed from the dissipation rates via Equations 20 and 22, respectively, assuming a present-day value of a and the appropriate value of ω_E (Table 2). The M_2 PD simulations yield especially significant drops in dissipation rate and $k \sin \chi$ values as T is reduced from 24 to 22 to 20 hr. Again, an exception to these general tendencies is seen in the 252 Ma simulation with T = 16 hr. Another departure from the trend toward smaller values with decreasing T values is seen in the 55 Ma T = 22 hr simulation. The observation of reduced tides and tidal dissipation rates with increased Earth rotation rate is in qualitative agreement with the results of Webb (1982). As a reminder,

DAHER ET AL. 12 of 39

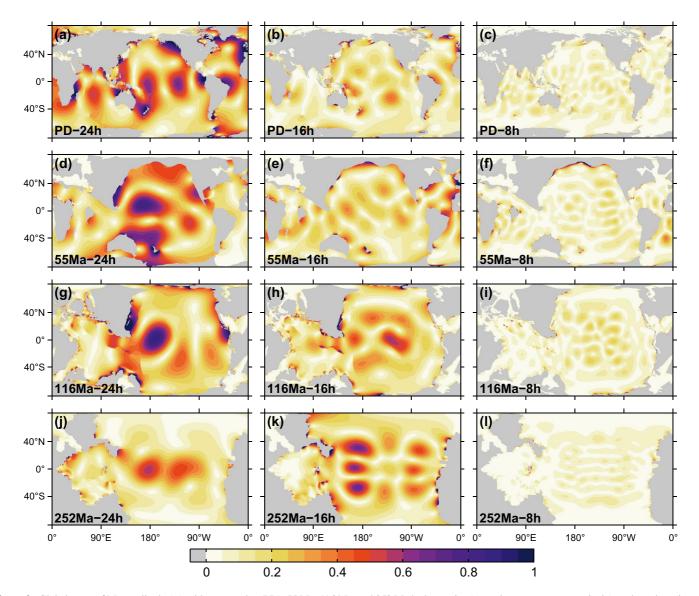


Figure 2. Global maps of M₂ amplitude (m) with present-day (PD), 55 Ma, 116 Ma, and 252 Ma bathymetries (top to bottom rows, respectively), and *T* values (in Equation 6) of 24, 16, and 8 hr (left, middle, and right columns, respectively).

in our ocean tide simulations, the astronomical forcing amplitudes (which depend on a) are kept at present-day values. Hence, a decrease in $k \sin \chi$ values in the simulations implies a decrease in tidal energy dissipation rates. However, as noted earlier, reduced $k \sin \chi$ values do not necessarily imply a reduced energy dissipation rate in true deep-time conditions, for which the semi-major axis a of the lunar orbit can decrease substantially. The reduction of a can potentially overcome the decrease in $k \sin \chi$, such that the ocean dissipation rate may increase even if the proportionality factor $k \sin \chi$ decreases. We will return to this point later in the study.

5. Description of Orbital Dynamics Model

The equations for tidal evolution of the lunar orbit, Earth rotation rate and obliquity, and lunar orientation are coupled. This section presents a set of differential equations, taken from J. G. Williams and Boggs (2016) and J. G. Williams et al. (2001), that govern this evolution. The differential equations are based on a precessing elliptical lunar orbit. For the perturbed orbit, the equations presented here should be accurate to within a few percent. The equations account for secular changes in Earth's rotation rate ω_E , the semi-major axis a of the geocentric lunar orbit, Earth's obliquity ε (the angle made by Earth's equator plane to the ecliptic plane), the inclination i of the

DAHER ET AL. 13 of 39



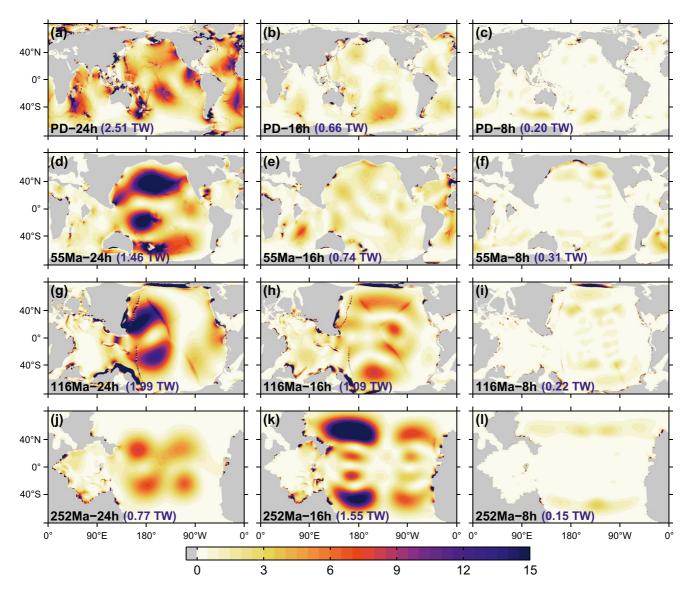


Figure 3. As in Figure 2, but for M_2 energy dissipation rate maps (mW m⁻²). Numbers given in parentheses at the bottom of each subplot present the globally integrated M_2 ocean tidal dissipation rate (TW) of each simulation. Results for T = 24 hr (leftmost panels) can be compared with Green et al. (2017), who found total ocean tide dissipation rates of (1.44,2.12,0.90) TW for the three paleo geometries, using another ocean model with a different treatment of self-attraction and loading and wave drag.

Moon's orbital plane to the ecliptic plane, and the eccentricity e of the lunar orbit. The secular changes of node Ω and longitude of perigee $\overline{\omega}$ were given in Section 3. The equations account for the effects of tides raised on Earth (in both the solid Earth and ocean) by the Moon and Sun, tides raised within the Moon by Earth, and core-mantle boundary (CMB) dissipation in the Moon.

The equations governing secular changes in the state of the Earth-Moon system do not model the instantaneous evolution. Accurate equations for instantaneous positions must account for the influence of the Sun's gravity, are more complicated than the secular equations (Park et al., 2021), and are critical to the success of modern laser ranging measurements of cm/year-scale secular changes in the semi-major axis a. Although the non-secular deviations are large (of order several thousand kilometers), they are not expected to greatly affect the secular changes that we focus on here.

DAHER ET AL. 14 of 39



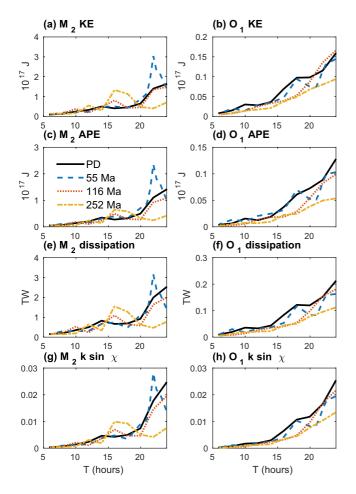


Figure 4. Globally integrated kinetic energy (KE; a and b), available potential energy (APE; c and d), energy dissipation rate (e and f), and $k \sin \chi$ values (g and h), for M_2 (left-hand side subplots) and O_1 (right-hand side subplots) ocean tide simulations with different values of T in Equation 6, and the four bathymetries shown in Figure 1. Four additional T values were used in the 55 Ma simulations, in order to better resolve the peak near 22 hr. Globally integrated KE and APE values are computed via Equation 13. This figure, and all subsequent figures, have legends, and the legends are not enclosed by boxes.

5.1. Evolution due to Tides on Earth

Each phase shifted component of the tidal bulge will apply a torque between the Moon and Earth. Because Earth spins faster than the Moon's mean motion ($\omega_E > n$), the bulge from diurnal and semi-diurnal tides leads the lunar position and the torque retards Earth's rotation rate and accelerates the Moon forward. The bulge from long period (zonal) tides is not shifted by Earth's rotation. The secular change in Earth's rotation rate due to diurnal and semi-diurnal tides on Earth is given by

$$\frac{d\omega_E}{dt} = -\frac{3}{8} \frac{GM_M^2}{M_E a^3} \left(\frac{R}{a}\right)^3 \frac{M_E R^2}{S_W C(\omega_E)} \sum_q (1 + \delta_{q0})$$
 (15)

$$\times \begin{cases} 2[U_{13q} - U_{23q}]^2 k_{21q-} \sin\chi_{21q-} \\ +2[U_{13q} + U_{23q}]^2 k_{21q+} \sin\chi_{21q+} \\ +[U_{11q} - U_{22q} + 2U_{12q}]^2 k_{22q-} \sin\chi_{22q-} \\ +[U_{11q} - U_{22q} - 2U_{12q}]^2 k_{22q+} \sin\chi_{22q+}, \end{cases}$$

where G is the gravitational constant, M_M and M_E respectively denote the masses of the Moon and Earth, R is Earth's equatorial radius, and $C(\omega_E)$ is Earth's polar principal moment of inertia, given by

$$C(\omega_E) = \left[1 + 0.655 \times 10^6 \omega_E^2 \left(\frac{2k_{2f}}{3} + s_f \right) \right] C(0), \tag{16}$$

where in this equation ω_E must be given in radians/second. The parameters k_{2f} and s_f are related to the dependence of the moment of inertia about the polar axis on both spherical and oblate distortions. The fluid Love number k_{2f} describes the oblate distortion of degree two, and s_f describes the degree-0 spherical distortion (Dahlen, 1976; J. G. Williams et al., 2001). The moment for zero spin rate is denoted by C(0). The value of C(0) for the present-day Earth, with an equatorial mean radius of 6,371 km, is $0.3299M_ER^2$. A homogeneous sphere would have $C(0) = 0.4M_ER^2$. The parameter

$$S_W = \frac{\frac{d}{dt}[C(\omega_E)\omega_E]}{C(\omega_E)\frac{d\omega_E}{dt}} = 1 + \frac{\omega_E \frac{d}{dt}[C(\omega_E)]}{C(\omega_E)\frac{d\omega_E}{dt}}$$

$$= 1 + 1.311 \times 10^6 \omega_E^2 \left(\frac{2k_{2f}}{3} + s_f\right)$$
(17)

allows for the small dependence of the moment of inertia (Equation 16) on Earth's rotation rate.

Diurnal tides (degree 2, order 1) have subscripts (2) and semi-diurnal tides have subscripts (2). The Kronecker delta δ_{q0} is 1 when q=0 and is 0 when $q\neq 0$. The $1+\delta_{q0}$ factor in Equation 15 arises because squaring sines or cosines or multiplying sines and cosines together introduces a factor of 1/2. The K_1 , K_2 , and long period tides do not have eastward and westward components, which reduces the number of trigonometric multiplications and the factors of 1/2. Equation 15 is written with eastward and westward propagating tides. The K_1 and K_2 tides with q=0 are split into two parts with "+" and "-" subscripts, but they have the same phase and amplitude and are two halves of the same tides. The $q\neq 0$ eastward propagating tides are small and are ignored in this study. Consequently, if the tides with subscript "+" are removed from Equation 15, then the $(1+\delta_{q0})$ factor for K_1 and K_2 should be squared. Long-period tidal constituents (with subscript 20q) do not produce secular changes in Earth's rotation rate ω_E . The $U_{13q}-U_{23q}$ Cartesian factors for the diurnal tidal constituents used in our orbital dynamics model are given by

DAHER ET AL. 15 of 39

$$K_{1} \operatorname{lunar part} : -\frac{1}{2} \sin \varepsilon \cos \varepsilon \frac{\left[1 - \frac{3}{2} \sin^{2} i\right]}{(1 - e^{2})^{1.5}},$$

$$K_{1} \operatorname{solar part} : -\frac{1}{2} \frac{M_{S} a^{3}}{M_{M} a^{\prime 3}} \frac{\sin \varepsilon \cos \varepsilon}{(1 - e^{\prime 2})^{1.5}},$$

$$O_{1} : \frac{(1 + \cos i)^{2}}{8} \sin \varepsilon (1 + \cos \varepsilon) \left[1 - \frac{5e^{2}}{2} + \frac{13e^{4}}{16} \dots\right],$$

$$P_{1} : \frac{1}{2} \frac{M_{S} a^{3}}{M_{M} a^{\prime 3}} \sin \varepsilon (1 + \cos \varepsilon) \left[1 - \frac{5e^{\prime 2}}{2} + \frac{13e^{\prime 4}}{16} \dots\right],$$

$$Q_{1} : \frac{(1 + \cos i)^{2}}{8} \sin \varepsilon (1 + \cos \varepsilon) \left[\frac{7e}{2} - \frac{123e^{3}}{16} \dots\right],$$

$$\Omega(K_{1} \operatorname{nodal}) : -\frac{1}{2} \sin i \cos i (2 \cos \varepsilon - 1)(1 + \cos \varepsilon) \frac{1}{(1 - e^{2})^{1.5}},$$

$$L + F(O_{1} \operatorname{nodal}) : \frac{1}{4} \sin i (1 + \cos i)(2 \cos \varepsilon - 1)(1 + \cos \varepsilon) \left[1 - \frac{5e^{2}}{2} + \frac{13e^{4}}{16} \dots\right],$$

while the $U_{11q} - U_{22q} + 2U_{12q}$ Cartesian factors for the semi-diurnal tidal constituents that we employ are

$$K_{2} \text{ lunar part} : \frac{1}{2} \sin^{2} \varepsilon \frac{\left[1 - \frac{3}{2} \sin^{2} i\right]}{(1 - e^{2})^{1.5}},$$

$$K_{2} \text{ solar part} : \frac{1}{2} \frac{M_{S} a^{3}}{M_{M} a^{\prime 3}} \frac{\sin^{2} \varepsilon}{(1 - e^{\prime 2})^{1.5}},$$

$$M_{2} : \frac{(1 + \cos i)^{2}}{8} (1 + \cos \varepsilon)^{2} \left[1 - \frac{5e^{2}}{2} + \frac{13e^{4}}{16} ...\right],$$

$$S_{2} : \frac{1}{2} \frac{M_{S} a^{3}}{M_{M} a^{\prime 3}} (1 + \cos \varepsilon)^{2} \left[1 - \frac{5e^{\prime 2}}{2} + \frac{13e^{\prime 4}}{16} ...\right],$$

$$N_{2} : \frac{(1 + \cos i)^{2}}{8} (1 + \cos \varepsilon)^{2} \left[\frac{7e}{2} - \frac{123e^{3}}{16} ...\right],$$

$$\Omega (K_{2} \text{ nodal}) : \sin i \cos i \sin \varepsilon (1 + \cos \varepsilon) \frac{1}{(1 - e^{2})^{1.5}},$$

$$L + F (M_{2} \text{ nodal}) : -\frac{1}{2} \sin i (1 + \cos i) \sin \varepsilon (1 + \cos \varepsilon) \left[1 - \frac{5e^{2}}{2} + \frac{13e^{4}}{16} ...\right].$$

The Cartesian terms for solar tidal constituents such as P_1 and S_2 , and the terms for the solar parts of K_1 and K_2 , include a factor of $M_S a^3 / M_M a'^3$, where M_S is the mass of the Sun and a' is the semi-major axis of Earth's orbit around the Sun. The semi-major axis a' of Earth's orbit changes little in time and is taken to be constant in this study. (The constancy of a' in our model implies that the period of Earth's orbit around the Sun is constant. However, because Earth's rotation rate is changing, the number of days in a year was greater in the distant past). In the case of tidal constituents K_1 and K_2 , the Cartesian factors of the solar and lunar components are added together before the expression is used in our equations. The eccentricity of Earth's orbit around the Sun, e', enters into the expressions in Equations 18 and 19. The functions of eccentricity are the G functions in Kaula (1966, Chapter 3). The variable e' does change significantly over time scales of order hundreds of Ma (Laskar et al., 2004). In this study, we take e' = 0.0316, the root mean square value of e'(t) over long time spans.

The ocean tide modeling literature focuses on tidal power dissipation, whereas the orbital dynamics literature tends to discuss tidal friction in terms of the potential Love number k_2 , and frictional phase lags χ (or, alternature

DAHER ET AL. 16 of 39



tively, the quality factor Q). Equations relating tidal dissipation to the Love number factors k_{22q} sin χ_{22q} for westward propagating semi-diurnal tides, k_{21q} sin χ_{21q} for westward propagating diurnal tides, and $k_{20q} \sin \chi_{20q}$ for long-period tides, are given below. For all tidal constituents, the $k \sin \chi$ values contain both ocean and Earth tide contributions. For semi-diurnal tides, the relationship between tidal energy dissipation rate and the $k \sin \chi$ factor is:

Dissipation₂₂ =
$$\frac{3}{16} \frac{GM_M^2}{a} \left(\frac{R}{a}\right)^5 \sum_{q} [2\omega_E (1 + \delta_{q0})^2 - j_{Mq} n S_A] \times [U_{11q} - U_{22q} + 2U_{12q}]^2 k_{22q} - \sin \chi_{22q},$$
 (20)

where, once again, the smaller eastward propagating semi-diurnal tides have been ignored. The term S_A , a small refinement over the Keplerian case, is defined by

$$S_A = 1 + \frac{2n'^2}{n^2}. (21)$$

The relationship for diurnal tides is

Dissipation₂₁ =
$$\frac{3}{4} \frac{GM_M^2}{a} \left(\frac{R}{a}\right)^5 \sum_q [\omega_E (1 + \delta_{q0})^2 - j_{Mq} n S_A] [U_{13q} - U_{23q}]^2 \times k_{21q} \sin \chi_{21q},$$
 (22)

and for long-period tides is

Dissipation₂₀ =
$$nS_A \frac{GM_M^2}{8a} \left(\frac{R}{a}\right)^5 \sum_q j_{Mq} [U_{11q} + U_{22q} - 2U_{33q}]^2 k_{20q} \sin \chi_{20q},$$
 (23)

where the $U_{11q} + U_{22q} - 2U_{33q}$ terms for the two largest long period constituents are given by

$$\begin{cases} M_{\rm f} : \frac{3(1+\cos i)^2}{8} \sin^2 \varepsilon \left[1 - \frac{5e^2}{2} + \frac{13e^4}{16} \dots \right], \\ M_{\rm m} : 2\left(1 - \frac{3}{2}\sin^2 i \right) \left(1 - \frac{3}{2}\sin^2 \varepsilon \right) \left[\frac{3e}{2} + \frac{27e^3}{16} \dots \right]. \end{cases}$$
(24)

The energy dissipation rate formulae for all three species of tides—semi-diurnal, diurnal, and long-period—contain terms that are proportional to the lunar mean motion n. The dissipation formulae for the semi-diurnal and diurnal tides also contain terms that are proportional to Earth's rotation rate, ω_E . These results highlight the fact that the dissipated energy is the energy drawn from Earth rotation minus energy going into the lunar orbit. The semi-diurnal tidal energy dissipation rate is proportional to the squares of the Cartesian factors $U_{11q} - U_{22q} + 2U_{12q}$ for the different tidal constituents. Similarly, the diurnal tidal energy dissipation rate is proportional to the squares of the Cartesian factors $U_{13q} - U_{23q}$, and the long-period tidal energy dissipation rate is proportional to the squares of the Cartesian factors $U_{11q} + U_{22q} - 2U_{33q}$. The semi-diurnal and diurnal energy dissipation rates contain factors of $(1 + \delta_{q0})^2$ in the terms associated with the Earth rotation rate ω_E . This is because, as discussed above, we are only considering westward propagating tides in Equations 20 and 22.

Following J. G. Williams and Boggs (2016), the change in Earth's obliquity, $d\varepsilon/dt$, due to tides on Earth, is divided into three components: $d\varepsilon_{20}/dt$ (obliquity changes due to long-period tides), $d\varepsilon_{21}/dt$ (obliquity changes due to diurnal tides), and $d\varepsilon_{22}/dt$ (obliquity changes due to semi-diurnal tides), viz.

$$\frac{d\varepsilon_{20}}{dt} = -\frac{3}{4} \frac{GM_M^2}{M_E a^3} \left(\frac{R}{a}\right)^3 \frac{M_E R^2}{C(\omega_E)\omega_E} \sum_q (1 + \delta_{q0}) U_{13q} [U_{11q} + U_{22q} - 2U_{33q}] k_{20q} \sin \chi_{20q}, \tag{25}$$

DAHER ET AL. 17 of 39

$$\frac{d\varepsilon_{21}}{dt} = \frac{3}{4} \frac{GM_M^2}{M_E a^3} \left(\frac{R}{a}\right)^3 \frac{M_E R^2}{C(\omega_E)\omega_E} \sum_q (1 + \delta_{q0})$$
 (26)

$$\times \begin{cases} (U_{11q} - U_{33q} + U_{12q})(U_{13q} - U_{23q})k_{21q-}\sin\chi_{21q-} \\ -(U_{11q} - U_{33q} - U_{12q})(U_{13q} + U_{23q})k_{21q+}\sin\chi_{21q+}, \end{cases}$$

$$\frac{d\varepsilon_{22}}{dt} = \frac{3}{8} \frac{GM_M^2}{M_E a^3} \left(\frac{R}{a}\right)^3 \frac{M_E R^2}{C(\omega_E)\omega_E} \sum_q (1 + \delta_{q0})$$
 (27)

$$\times \begin{cases} (U_{13q} - U_{23q})(U_{11q} - U_{22q} + 2U_{12q})k_{22q-}\sin\chi_{22q-} \\ -(U_{13q} + U_{23q})(U_{11q} - U_{22q} - 2U_{12q})k_{22q+}\sin\chi_{22q+} \end{cases}$$

Additional Cartesian factors U_{13q} are needed for secular obliquity changes from long period tides. The U_{13} Cartesian factors for \mathbf{M}_f and \mathbf{M}_m , the two largest long-period tides, are

$$\begin{cases} M_{\rm f} : \frac{(1+\cos i)^2}{8} \sin \varepsilon \left[1 - \frac{5e^2}{2} + \frac{13e^4}{16} \dots \right], \\ M_{\rm m} : 0. \end{cases}$$
 (28)

The U_{13} factor for the zero-frequency long-period tide is 0. Cartesian factors $U_{11q} - U_{33q} + U_{12q}$ are needed for secular obliquity changes from diurnal tides. The values of these Cartesian factors for the diurnal tides employed in our orbital model are

$$\begin{aligned}
& \left[K_{1} \operatorname{lunar part} : \frac{1}{2} \cos^{2} \varepsilon \left(1 - \frac{3}{2} \sin^{2} i \right) \frac{1}{(1 - e^{2})^{1.5}}, \\
& K_{1} \operatorname{solar part} : \frac{1}{2} \frac{M_{S} a^{3}}{M_{M} a'^{3}} \cos^{2} \varepsilon \frac{1}{(1 - e'^{2})^{1.5}}, \\
& O_{1} : \frac{1}{8} (2 - \cos \varepsilon) (1 + \cos \varepsilon) (1 + \cos i)^{2} \left[1 - \frac{5e^{2}}{2} + \frac{13e^{4}}{16} \dots \right], \\
& P_{1} : \frac{1}{2} \frac{M_{S} a^{3}}{M_{M} a'^{3}} (2 - \cos \varepsilon) (1 + \cos \varepsilon) \left[1 - \frac{5e'^{2}}{2} + \frac{13e'^{4}}{16} \dots \right], \\
& Q_{1} : \frac{(1 + \cos i)^{2}}{8} (2 - \cos \varepsilon) (1 + \cos \varepsilon) \left[\frac{7e}{2} - \frac{123e^{3}}{16} \dots \right], \\
& \Omega \left(K_{1} \operatorname{nodal} \right) : -\frac{1}{2} \sin i \cos i \sin \varepsilon (2 \cos \varepsilon - 1) \frac{1}{(1 - e^{2})^{1.5}}, \\
& L + F \left(O_{1} \operatorname{nodal} \right) : \frac{1}{4} \sin i (1 + \cos i) \sin \varepsilon (2 \cos \varepsilon - 1) \left[1 - \frac{5e^{2}}{2} + \frac{13e^{4}}{16} \dots \right].
\end{aligned} \tag{29}$$

The $U_{11q} - U_{33q} + U_{12q}$ Cartesian factors for P_1 and for the solar part of K_1 are adjusted by $\left[M_S a^3\right] / \left[M_M a'^3\right]$. Cartesian factors $U_{13q} - U_{23q}$ are needed for secular obliquity changes from semi-diurnal tides. The $U_{13q} - U_{23q}$ factors for the semi-diurnal tides employed in our orbital model are

DAHER ET AL. 18 of 39

$$K_{2} \text{ lunar part } : -\frac{1}{2} \sin \varepsilon \cos \varepsilon \frac{\left[1 - \frac{3}{2} \sin^{2} i\right]}{(1 - e^{2})^{1.5}},$$

$$K_{2} \text{ solar part } : -\frac{1}{2} \frac{M_{S} a^{3}}{M_{M} a^{\prime 3}} \frac{\sin \varepsilon \cos \varepsilon}{(1 - e^{\prime 2})^{1.5}},$$

$$M_{2} : \frac{(1 + \cos i)^{2}}{8} \sin \varepsilon (1 + \cos \varepsilon) \left[1 - \frac{5e^{2}}{2} + \frac{13e^{4}}{16} \dots\right],$$

$$S_{2} : \frac{1}{2} \frac{M_{S} a^{3}}{M_{M} a^{\prime 3}} \sin \varepsilon (1 + \cos \varepsilon) \left[1 - \frac{5e^{\prime 2}}{2} + \frac{13e^{\prime 4}}{16} \dots\right],$$

$$N_{2} : \frac{(1 + \cos i)^{2}}{8} \sin \varepsilon (1 + \cos \varepsilon) \left[\frac{7e}{2} - \frac{123e^{3}}{16} \dots\right],$$

$$\Omega (K_{2} \text{ nodal}) : -\frac{1}{2} \sin i \cos i (2 \cos \varepsilon - 1)(1 + \cos \varepsilon) \frac{1}{(1 - e^{2})^{1.5}},$$

$$L + F(M_{2} \text{ nodal}) : \frac{1}{4} \sin i (1 + \cos i)(2 \cos \varepsilon - 1)(1 + \cos \varepsilon) \left[1 - \frac{5e^{2}}{2} + \frac{13e^{4}}{16} \dots\right],$$

which correspond to the $U_{13q} - U_{23q}$ factors for the corresponding diurnal tides, given in Equation 18. Again, in practice we ignore eastward propagating terms in equations for $d\varepsilon/dt$, and therefore a squared factor of $(1 + \delta_{q0})$ is used for K_1 and K_2 , in place of the pair of eastward and westward motions. We also will ignore eastward propagating terms in equations for the rates of change da/dt, de/dt, and di/dt due to tides on Earth.

The equation for the change in semi-major axis, da/dt due to tides on Earth, is

$$\frac{da}{dt} = \frac{naS_A}{2} \frac{M_M}{M_E} \left(\frac{R}{a}\right)^5 \sum_{q} j_{Mq}$$

$$\begin{cases}
-\frac{1}{2} [U_{11q} + U_{22q} - 2U_{33q}]^2 k_{20q} \sin \chi_{20q} \\
+3 [U_{23q} - U_{13q}]^2 k_{21q} - \sin \chi_{21q} - \\
-3 [U_{23q} + U_{13q}]^2 k_{21q} + \sin \chi_{21q} + \\
+\frac{3}{4} [U_{11q} - U_{22q} + 2U_{12q}]^2 k_{22q} - \sin \chi_{22q} - \\
-\frac{3}{4} [U_{11q} - U_{22q} - 2U_{12q}]^2 k_{22q} + \sin \chi_{22q} +,
\end{cases}$$
(31)

while the equations for de/dt and di/dt due to tides on Earth are, respectively,

$$\frac{de}{dt} = \frac{nS_E}{4e} \frac{M_M}{M_E} \left(\frac{R}{a}\right)^3 \sum_q [j_{Mq}(1 - e^2) - j_{Wq}\sqrt{1 - e^2}]$$

$$\left\{ -\frac{1}{2} [U_{11q} + U_{22q} - 2U_{33q}]^2 k_{20q} \sin \chi_{20q} \right.$$

$$\times \left\{ -\frac{1}{3} [U_{23q} - U_{13q}]^2 k_{21q} \sin \chi_{21q} \right.$$

$$\times \left\{ -\frac{1}{3} [U_{23q} + U_{13q}]^2 k_{21q} \sin \chi_{21q} \right.$$

$$\left. -3 [U_{23q} + U_{13q}]^2 k_{21q} \sin \chi_{21q} \right.$$

$$\left. +\frac{3}{4} [U_{11q} - U_{22q} + 2U_{12q}]^2 k_{22q} \sin \chi_{22q} \right.$$

$$\left. -\frac{3}{4} [U_{11q} - U_{22q} - 2U_{12q}]^2 k_{22q} \sin \chi_{22q} \right.$$

and

$$\frac{di}{dt} = \frac{nS_E}{4\sin i\sqrt{1 - e^2}} \frac{M_M}{M_E} \left(\frac{R}{a}\right)^5 \sum_q [j_{Wq}\cos i - j_{\Omega q}]$$
(33)

DAHER ET AL. 19 of 39

$$\begin{cases} -\frac{1}{2}[U_{11q} + U_{22q} - 2U_{33q}]^2 k_{20q} \sin\chi_{20q} \\ +3[U_{23q} - U_{13q}]^2 k_{21q} - \sin\chi_{21q} \\ -3[U_{23q} + U_{13q}]^2 k_{21q+} \sin\chi_{21q+} \\ +\frac{3}{4}[U_{11q} - U_{22q} + 2U_{12q}]^2 k_{22q-} \sin\chi_{22q-} \\ -\frac{3}{4}[U_{11q} - U_{22q} - 2U_{12q}]^2 k_{22q+} \sin\chi_{22q+}, \end{cases}$$

where S_E is defined by

$$S_E = 1 + \frac{n'^2}{2n^2}. (34)$$

Lunar mean motion n enters into equations for da/dt, de/dt, di/dt, S_A , S_E , and energy dissipation rates Dissipation₂₂, Dissipation₂₁, and Dissipation₂₀. We solve for n through an inversion of Kepler's third law, modified to account for the mean attraction of the Sun (J. G. Williams & Boggs, 2016), viz.

$$G(M_E + M_M) = n^2 a^3 \left(1 + \frac{n'^2}{2n^2} \right). \tag{35}$$

As with a', n' changes very slowly and is taken to be constant and equal to its present-day value.

The precession rate of the equator, $d\psi/dt$, also known as the "fundamental precession," or "precession of the equinoxes," has a present-day period of about 26,000 years, and it contributes to Milankovitch cycles that perturb Earth's climate on time scales of order tens of thousands of years, for example, over ice-age cycles. The precession rate will change over geological time due to changes in ω_E , ε , and a, and is approximately given by

$$\frac{d\psi}{dt} \approx \frac{3}{2} \frac{C(\omega_E) - A(\omega_E)}{C(\omega_E)} \frac{\cos(\varepsilon)}{\omega_E} \left[\frac{GM_M}{a^3} \frac{1 - \frac{3}{2}\sin^2 i}{(1 - e^2)^{1.5}} + \frac{GM_S}{a'^3} \frac{1}{(1 - e'^2)^{1.5}} \right],\tag{36}$$

where the two terms on the right-hand side are due to the Moon and Sun, respectively, $A(\omega_E)$ is the equatorial moment of an oblate Earth, and

$$C(\omega_E) - A(\omega_E) = \left[0.655 \times 10^6 \,\omega_E^2 k_{2f}\right] C(0).$$
 (37)

As in Equation 16, ω_E must be given in radians/second. Using the present-day values of ω_E and k_{2f} in this expression, the present-day value of J_2 , the "second zonal harmonic," due to the oblate Earth is given by

$$J_2 = \frac{C(\omega_E) - A(\omega_E)}{M_E R^2} = 0.3299 \times 0.00324 = 1.069 \times 10^{-3}.$$
 (38)

In the first approximation, the so-called secular perturbation of the planets is a normal mode (eigenvector/eigenvalue) problem. For climatic effects of precession we want the perihelion direction with respect to the node of the equator plane on the ecliptic plane. Because our equinox direction $d\psi/dt$ moves in a retrograde direction and we define the rate positive, the rate for climate associated with perihelion direction is $g_i + d\psi/dt$, where the g_i are the normal mode frequencies for the planetary eccentricities/longitudes of perihelia. The periods P_{clim} are related to the period of the fundamental precession $P_{eqnx} = 2\pi/[d\psi/dt]$ via:

$$P_{clim} = \left[\frac{1}{P_{eqnx}} + \frac{1}{P_{NM}} \right]^{-1}, \tag{39}$$

where P_{NM} are the normal mode periods corresponding to the g_i values (Laskar et al., 2011, their Table 6). The four most important climate periods P_{clim} , corresponding to p_1 , p_2 , p_3 , p_4 in Meyers and Malinverno (2018),

DAHER ET AL. 20 of 39



are 23.7, 22.4, 19.0, and 19.1 kyr. An equation analogous to (39), using different notation, is found in Walker and Zahnle (1986, their Equation 9). The period of variation of Earth's obliquity, currently about 41,000 years (depending on the precession constant used), will also undergo substantial changes over geological time scales.

5.2. Evolution due to Tides Within the Moon

Solid-body tidal dissipation within the Moon also affects Earth-Moon evolution. Because, at the present day, the Moon is tidally locked into synchronous rotation, the analogue of Earth's large M_2 tide has zero frequency. The resulting deformation is static on human timescales. The Moon's largest periodic tides are monthly, due to the eccentric orbit and inclination of the lunar equatorial plane to the orbital plane. Smaller components occur at one-half month and other periods (J. G. Williams & Boggs, 2015). Due to the Moon's synchronous rotation, energy dissipation within the Moon cannot affect "spin," and instead yields a contraction of the lunar orbit (a reduction in the semi-major axis a). Tides within the Moon also change the eccentricity e and inclination i of the lunar orbit. We modify Equations 35–37 from J. G. Williams et al. (2001) that account for the main effects of tides within the Moon at a period of one-month to include the small contributions from other periods, viz.

$$\frac{da}{dt} = -3k_{2Moon} \frac{M_E}{M_E + M_M} \frac{M_E}{M_M} \left(\frac{R_M}{a}\right)^5 na$$

$$\left[e^2 \left[7 - \frac{17}{2} \sin^2(i+I)\right] \frac{1}{Q_I} + \sin^2(i+I) \left[1 - \frac{3}{4} \sin^2(i+I) - e^2\right] \frac{1}{Q_F} \right]$$

$$\times \left\{ + \frac{1}{2} e^2 \sin^2(i+I) \left[29 - \frac{67}{4} \sin^2(i+I)\right] \frac{1}{Q_{F+I}} + \frac{1}{8} \sin^4(i+I) \left[(5 - 9e^2) \frac{1}{Q_{2F}} + \frac{21}{8} e^2 \frac{1}{Q_{2F-I}} + \frac{495}{8} e^2 \frac{1}{Q_{2F+I}} \right] + \frac{1}{32} \sin^6(i+I) \left[3(1 - 5e^2) \frac{1}{Q_{3F}} + \frac{1}{2} e^2 \frac{1}{Q_{3F-I}} + 49e^2 \frac{1}{Q_{3F+I}} \right], \tag{40}$$

$$\frac{de}{dt} = -\frac{3}{4}k_{2Moon}\frac{M_E}{M_E + M_M}\frac{M_E}{M_M} \left(\frac{R_M}{a}\right)^5 ne$$

$$\left[(1 - e^2)[14 - 17\sin^2(i+I)] \frac{1}{Q_I} - \frac{1}{2}\sin^2(i+I) \left[2 - \frac{3}{2}\sin^2(i+I) - 2e^2 \right] \frac{1}{Q_F} - \frac{1}{4}\sin^2(i+I) \left[10 - \frac{19}{2}\sin^2(i+I) \right] \frac{1}{Q_{F-I}} + \frac{1}{4}\sin^2(i+I) \left[58 - \frac{67}{2}\sin^2(i+I) \right] \frac{1}{Q_{F+I}} \right] \times \left\{ -\frac{5}{8}\sin^4(i+I) \frac{1}{Q_{2F}} + \frac{3}{32}e\sin^4(i+I) \left[-7\frac{1}{Q_{2F-I}} + 55\frac{1}{Q_{2F+I}} \right] + \frac{1}{128}\sin^6(i+I) \left[-\frac{3}{2}\frac{1}{Q_{3F}} - \frac{1}{4}\frac{1}{Q_{3F-I}} + \frac{49}{4}\frac{1}{Q_{3F+I}} \right] + \frac{1}{256}\sin^4(i+I) \left[-\frac{1}{Q_{4F}} - \frac{1}{8}\frac{1}{Q_{4F-I}} + \frac{49}{8}\frac{1}{Q_{4F+I}} \right],$$
(41)

DAHER ET AL. 21 of 39



Table 3Lunar Q Factor Values, Computed From Absorption Band Relations^a

Lunar Q factor	Relevant periods	Value
Q_l	1 month	32.01
Q_F	1 month	32.01
Q_{F-l}	6.0 years	129.6
Q_{F+l}	$\frac{1}{2}$ month	38.11
Q_{2F}	$\frac{1}{2}$ month	38.11
Q_{2F-l}	1 month	32.01
Q_{2F+l}	$\frac{1}{3}$ month	41.16
Q_{3F}	$\frac{1}{3}$ month	41.16
Q_{3F-l}	$\frac{1}{2}$ month	38.11
Q_{3F+l}	$\frac{1}{4}$ month	42.68
Q_{4F}	$\frac{1}{4}$ month	42.68
Q_{4F-l}	$\frac{1}{3}$ month	41.16
Q_{4F+l}	$\frac{1}{5}$ month	43.45

^aSee Figures 4 and 5 of J. G. Williams and Boggs (2015). The "l" and "F" arguments correspond to the " ζ_q " arguments in J. G. Williams and Boggs (2015, see their Table 1 and associated text).

$$\frac{di}{dt} = -\frac{3}{2}k_{2Moon}\frac{M_E}{M_E + M_M}\frac{M_E}{M_M}\left(\frac{R_M}{a}\right)^5 n \frac{1}{(1 - e^2)^{\frac{1}{2}}}\cot i \sin^2(i + I) \qquad (42)$$

$$\left[\left[1 - \frac{3}{4}\sin^2(i + I) - e^2\right] \frac{1}{Q_F} + \frac{1}{8}e^2 \left[10 - \frac{19}{2}\sin^2(i + I)\right] \frac{1}{Q_{F-I}} + \frac{1}{8}e^2 \left[58 - \frac{67}{2}\sin^2(i + I)\right] \frac{1}{Q_{F-I}} + \frac{1}{8}\sin^2(i + I) \left[(5 - 21e^2)\frac{1}{Q_{2F}} + \frac{21}{4}e^2\frac{1}{Q_{2F-I}} + \frac{165}{4}e^2\frac{1}{Q_{2F+I}}\right] + \frac{3}{32}\sin^4(i + I) \left[(1 - 5e^2)\frac{1}{Q_{3F}} + \frac{49}{4}e^2\frac{1}{Q_{3F+I}} + \frac{1}{4}e^2\frac{1}{Q_{3F-I}}\right] + \frac{1}{128}\sin^6(i + I) \left[(1 - 5e^2)\frac{1}{Q_{4F}} + \frac{49}{4}e^2\frac{1}{Q_{4F+I}} + \frac{1}{4}e^2\frac{1}{Q_{4F-I}}\right],$$

where R_M is the radius of the Moon, k_{2Moon} is the gravitational potential Love number for the Moon (J. G. Williams & Boggs, 2015), and the tidal Q values for the Moon at various periods are listed in Table 3. The equations above are approximations, but one-month tides dominate present-day lunar dissipation (J. G. Williams et al., 2001) to within a few percent.

The inclination I of the lunar equatorial plane to the ecliptic plane is related to the lunar orbit inclination i via

$$(3/2)n\frac{C_{Moon} - A_{Moon}}{C_{Moon}}\sin(i+I)\cos(i+I) + (3/8)n\gamma\sin(i+I)(1-\cos(i+I)) + \frac{d\Omega}{dt}\sin(I) = 0,$$
(43)

(Ward, 1975); I is obtained from Equation 43 with an iterative solver. Here, A_{Moon} , B_{Moon} , and C_{Moon} are the principal moments of inertia of the Moon with $A_{Moon} < B_{Moon} < C_{Moon}$, and $\gamma = (B_{Moon} - A_{Moon}) / C_{Moon}$. The ratio $(C_{Moon} - A_{Moon}) / C_{Moon}$ can be written in terms of γ and $\beta = (C_{Moon} - A_{Moon}) / B_{Moon}$, numerical values of which can be found in J. G. Williams et al. (2014) and J. G. Williams et al. (2001), viz.

$$\frac{C_{Moon} - A_{Moon}}{C_{Moon}} = \frac{\beta(1+\gamma)}{1+\beta}.$$
 (44)

Equation 43 passes through resonance for values of n associated with values of $a \sim 30 - 40R$. Ward (1975) described this resonance passage, which is a change of Cassini state. In this paper, we have assumed that the lunar shape, and therefore the parameter values for α , β , and γ in Table 4, are fixed in time. This assumption may break down as the Moon and Earth draw closer and rotation rates increase (e.g., Le Bars et al., 2011, Supplementary Information). An alternative solution (J. G. Williams et al., 2001) for $\sin(I)$, and the effects of this alternative solution on our orbital dynamics results, are described in the Supporting Information S1 for this study.

The energy dissipation rate due to tides within the Moon is proportional to $\frac{da}{dt}$ because synchronous rotation causes nearly all dissipated energy to be extracted from the orbit rather than from lunar spin, viz.

$$Dissipation_{Moon} = \frac{1}{2} \frac{GM_E M_M}{a^2} \frac{da}{dt} |_{Moon}, \tag{45}$$

where $\frac{da}{dt}|_{Moon}$ is the $\frac{da}{dt}$ due to tides within the Moon, given by Equation 40. In the present-day, because $\frac{da}{dt}|_{Moon}$ is ~1.0% of the total $\frac{da}{dt}$, which is dominated by effects of tides on Earth, the energy dissipation rate due to

DAHER ET AL. 22 of 39



Table 4	
Parameters and Parameter Values Used in Integrations of the Earth-Moon System Equations ^{a,b}), C

Parameter	Description	Value
Constant in time throughout integrations		
a'	Semi-major axis of Earth's orbit around Sun	$1.4960 \times 10^{11} \mathrm{m}$
$\alpha = \frac{C_{Moon} - B_{Moon}}{A_{Moon}}$	Ratio of principal moments of the Moon (see text)	$\frac{\beta-\gamma}{1-\beta\gamma}$
$lpha = rac{C_{Moon} - B_{Moon}}{A_{Moon}}$ $eta = rac{C_{Moon} - A_{Moon}}{B_{Moon}}$	Ratio of principal moments of the Moon (see text)	6.31×10^{-4}
<i>C</i> (0)	Earth's moment of inertia for zero spin rate	$0.3299 M_E R^2$
C_{Moon}/C'_{Moon}	Ratio of the whole Moon polar moment to the core polar moment	2,500
$C_{Moon}/[M_M R_M^2]$	Ratio of lunar polar moment of inertia to product of mass times square of radius	0.3929
$\frac{C_{Moon} - A_{Moon}}{C_{Moon}}$	Ratio of principal moments of the Moon (see text)	$\frac{\beta(1+\gamma)}{1+\beta}$
e'	Eccentricity of Earth's orbit around Sun	0.0316
G	Newton's gravitational constant	$6.6738 \times 10^{-11} \text{ m}^3 \text{ kg}^{-1} \text{ s}^{-2}$
$\gamma = \frac{B_{Moon} - A_{Moon}}{C_{Moon}}$	Ratio of principal moments of the Moon (see text)	2.28×10^{-4}
k_{2f}	Earth fluid Love number for long-term deformations	0.93
k_{2Moon}	Lunar gravitational potential Love number	0.02416
M_E	Mass of Earth	$5.9726 \times 10^{24} \text{ kg}$
M_M	Mass of the Moon	$7.3463 \times 10^{22} \text{ kg}$
M_S	Mass of the Sun	$1.9885 \times 10^{30} \mathrm{kg}$
n'	Sidereal mean motion of Sun	1.9910×10^{-7} radians/second
R	Equatorial radius of Earth	$6.378136 \times 10^6 \text{ m}$
R_M	Lunar radius	$1.738 \times 10^6 \text{ m}$
s_f	Degree-0 spherical distortion parameter	0.09
Evolving in time		
a	Semi-major axis of lunar orbit around Earth	$3.84399 \times 10^8 \text{ m}$
e	Eccentricity of lunar orbit around Earth	0.0549
arepsilon	Earth's obliquity	0.4062 radians
i	Lunar inclination to ecliptic plane	0.0898 radians
I	Inclination of lunar equatorial plane to ecliptic plane	0.0274 radians
n	Sidereal mean motion of Moon	2.6617×10^{-6} radians/second
ω_E	Earth's rotation rate	7.2921×10^{-5} radians/second
ξ	Lunar fluid/mantle rotation coupling parameter	0.0226
K _{Moon} / C _{Moon}	Ratio of lunar core-mantle torque factor to lunar moment of inertia about polar axis	9.67×10^{-14} radians/second
K	Dimensionless parameter depending on viscosity	7.48×10^{-4}
Auxiliary parameters that evolve in time		
$2\pi I \frac{d\overline{\omega}}{dt}$	Period of change of longitude of perigee	8.86 years
$2\pi I \frac{d\Omega}{dt}$	Nodal period	18.64 years
$2\pi / \frac{d\psi}{dt}$	Period of precession of the equinoxes	26.0 kiloyears

^aEntries separated into constant, time-evolving, and auxiliary time-evolving parameters, with present-day values given. ^bPresent-day values of the auxiliary parameters and some other parameters $(I, \xi, K_{Moon}/C_{Moon}, \text{and } \kappa)$ are computed from approximate formulae used in evolution equations. ^c α is used in Supporting Information S1.

DAHER ET AL. 23 of 39



tides within the Moon (\sim 1.2GW) is a small part (\sim 1.0%) of the total (Earth plus Moon) energy dissipation rate transferred into the orbit. In turn, the latter is \sim 3% of the rate of total (Earth plus Moon) tidal energy dissipation. Thus the energy dissipation rate by tides within the Moon is about 0.03% of the total tidal energy dissipation rate. Because of the larger I near the Cassini state transition, the rates in Equations 40, 42 and 45 can be large near the change of spin state. Ward (1975) pointed out that the Moon will be heated during this transition. The amount of heating will depend on the tidal Q values, which could be larger for the early warmer Moon than in the present-day.

5.3. Evolution due to Lunar Core-Mantle Boundary Dissipation

Dissipation at the lunar core-mantle boundary (CMB) also has a contracting influence on the semi-major axis a, and affects the lunar inclination i. We follow J. G. Williams et al. (2001, Equations 81–84) to account for lunar CMB effects on orbit evolution:

$$\frac{da}{dt} = -\frac{K_{Moon}}{C_{Moon}} \frac{1}{1 + \xi^2} \frac{C_{Moon}}{M_M R_M^2} \left(1 + \frac{M_M}{M_E} \right) \left(\frac{R_M}{a} \right)^2 2a \sin^2 I, \tag{46}$$

$$\frac{de}{dt} = 0, (47)$$

$$\frac{di}{dt} = -\frac{K_{Moon}}{C_{Moon}} \frac{1}{1 + \xi^2} \frac{C_{Moon}}{M_M R_M^2} \left(1 + \frac{M_M}{M_E} \right) \left(\frac{R_M}{a} \right)^2 \frac{\sin^2 I}{\sin i},\tag{48}$$

where K_{Moon} allows for coupling between the fluid core and mantle (J. G. Williams et al., 2001, their Equation 40), C_{Moon} is the Moon's moment of inertia around the polar axis, and the parameter ξ allows for coupling between the fluid and mantle rotation (J. G. Williams et al., 2001, their Equation 46). ξ is given by

$$\xi = -\frac{K_{Moon}}{C_{Moon}} \frac{C_{Moon}}{C'_{Moon}} \frac{1}{\frac{d\Omega}{dt}}.$$
(49)

The torque at the core-mantle interface is the product of K_{moon} and the difference in the angular rotation rates of the core and mantle, where the latter is defined by

$$\Delta \vec{\omega}_{CMB} = \vec{\omega}_{core} - \vec{\omega}_{mantle}. \tag{50}$$

The torque on the mantle depends on the vector difference $\Delta \vec{\omega}_{CMB}$, and the torque on the core has the opposite sign. However, with small values of ξ , $\vec{\omega}_{core}$ is expected to point nearer the ecliptic pole than $\vec{\omega}_{mantle}$ even when $\sin I$ changes sign near the Cassini state resonance. Thus, we can use the magnitude $\Delta \omega_{CMB}$ of $\Delta \vec{\omega}_{CMB}$ in the definition of K_{Moon}/C_{Moon} , updated from J. G. Williams et al. (2001, Equation 55):

$$\frac{K_{Moon}}{C_{Moon}} = \frac{45}{32} \pi \frac{C'_{Moon}}{C_{Moon}} \kappa \Delta \omega_{CMB},\tag{51}$$

where C_{Moon}/C_{Moon}' is the ratio of whole Moon polar moment to core polar moment. The dimensionless parameter κ is defined in J. G. Williams et al. (2001, Equation 58); a simplified equation, under the assumption of a core with 330 km radius and a kinematic viscosity of 0.01 cm² s⁻¹, is

$$\sqrt{\kappa} = \frac{0.4}{14.631 - \ln(1 + \xi^2)}.$$
 (52)

The equation for $\Delta \omega_{CMB}$ is

$$\Delta\omega_{CMB} = \frac{\frac{dF}{dt} |\sin I|}{(1+\xi^2)^{1/2}},\tag{53}$$

where $dF/dt = n - d\Omega/dt$, and the absolute value of $\sin I$ is taken because we are using the magnitude of $\Delta \vec{\omega}_{CMB}$. Values for the inter-related parameters K_{Moon}/C_{Moon} , κ , and ξ are obtained with an iterative solver.

DAHER ET AL. 24 of 39



Table 5Present-Day Values of Earth Tide $k \sin \chi$, Ocean Tide $k \sin \chi$, and Dissipation (Earth + Ocean Tides) for the 14 Tidal Constituents Used in Our Orbital Dynamics Model

Constituent	Earth tide $k \sin \chi$	Ocean tide $k \sin \chi$	Dissipation (W)
Long-period tides			
\mathbf{M}_f	0.0021	0.0098	5.05e+08
\mathbf{M}_m	0.0024	0.0066	5.58e+07
Diurnal tides			
K_1	-0.0012	0.0162	2.69e+11
O_1	0.0014	0.0220	1.96e+11
P_1	0.0007	0.0161	3.26e+10
Q_1	0.0014	0.0226	7.14e+09
$\Omega\left(K_{1} \text{nodal}\right)$	-0.0015	0.0162	4.92e+09
L + F (O ₁ nodal)	0.0014	0.0220	7.11e+09
Semi-diurnal tides			
\mathbf{K}_2	0.0013	0.0175	3.11e+10
\mathbf{M}_2	0.0013	0.0237	2.57e+12
S_2	0.0013	0.0171	4.22e+11
N_2	0.0013	0.0308	1.20e+11
$\Omega\left(K_2 \text{ nodal}\right)$	0.0013	0.0175	2.80e+09
$L + F (M_2 \text{ nodal})$	0.0013	0.0237	3.52e+09

The energy dissipation rate by the lunar CMB interaction is given in J. G. Williams et al. (2001, Equation 81b), viz.

$$Dissipation_{CMB} = \frac{K_{Moon}}{C_{Moon}(1 + \xi^2)} \frac{C_{Moon}}{M_M R_M^2} M_M R_M^2 n^2 \sin^2 I.$$
 (54)

At the present day, the energy dissipation rate associated with the lunar CMB interaction is much smaller than the dissipation rate due to tides within the rest of the Moon.

5.4. Parameter Values

Table 4 lists the present-day values of key parameters used in the orbital dynamics equations, along with some important auxiliary parameters. As with the Q values in Table 3, parameters in the upper part of Table 4 are taken to be constant in time. Parameters in the lower parts of Table 4, on the other hand, evolve with time. For parameters that change over geological time, long-term mean values at the present day, with shorter period variations averaged out, are given. As an example, the value of obliquity ε in Table 4 has the Milankovitch cycle variability removed (Laskar et al., 2004).

5.5. Present-Day $k \sin \chi$ Values, Dissipation Rates, and Evolution Rates

Present-day Earth and ocean tide $k \sin \chi$ values, for all 14 constituents used in our orbital dynamics model, are provided in Table 5. The Earth tide $k \sin \chi$ values are taken from Petit and Luzum (2010). The ocean tide values for M_f , M_m , the four largest diurnal constituents, and the four largest semi-diurnal

constituents are taken from J. G. Williams and Boggs (2016, Table 6). The ocean tide $k \sin \chi$ values for the diurnal Ω and L+F tides are assumed equal to those for the nearby K_1 and O_1 tides, respectively. Likewise, the ocean tide $k \sin \chi$ values for the semi-diurnal Ω and L+F tides are assumed equal to those for K_2 and M_2 , respectively. The present-day ocean tide $k \sin \chi$ values can vary by up to about 30% across different constituents. The Earth tide $k \sin \chi$ values are smaller than the ocean values, and vary by greater amounts, with the K_1 Earth tide $k \sin \chi$ value changing sign. Present-day dissipation rates, computed from Equations 20, 22 and 23, are also provided in Table 5. The dissipation rates of the 14 constituents listed in the Table vary by almost five orders of magnitude from M_2 to M_m .

The present-day secular change rates in a, e, i, ε , and ω_E , due to tides on Earth, computed from the equations used in our orbital dynamics model, are given in Table 6. Our rates are computed using approximations in the equations for the Cartesian factors U, thus introducing an error of a few percent relative to the values in J. G. Williams and Boggs (2016, Tables 7 and 8), which were computed from more precise numerical values of the Cartesian factors U. We consider this few percent level of agreement to be adequate for our purposes. The present-day time rates of change of a, e, and i due to tidal and core-mantle boundary (CMB) dissipation within the Moon (also given in Table 6) agree with results computed from the "DE440/DE441" model of lunar and planetary ephemerides (Park et al., 2021; J. G. Williams et al., 2021), to within 20% or less.

5.6. Time-Stepping Methods

We have presented a set of ordinary differential equations (ODEs) for the temporal evolution of the Earth-Moon system. The time rates of change of the Earth rotation rate ω_E , obliquity ε , and Earth-Moon orbital parameters a, e, and i, due to tides on the Earth, are governed by Equations 15, 25–27 and 31–33. The time rates of change for a, e, and i due to tides within the Moon are given by Equations 40–42, while Equations 46–48 represent the time rates of change of a, e, and i due to dissipation at the lunar core-mantle boundary.

The orbital dynamics model is time-stepped using Matlab ODE solver packages. Orbital dynamics solutions obtained using ocean tide model results (Figures 6–11) use the "ode45" package; solution robustness was checked through comparison with results from the "ode23" package. For these solutions trajectories are smooth and time

DAHER ET AL. 25 of 39



Table 6Present-Day Secular Rates of Change of Earth Rotation Rate ω_E , Obliquity ε , and Earth-Moon Orbital Parameters a (Semi-Major Axis), e (Eccentricity), and i (Inclination), due to Tides on Earth, Tides Within the Moon, and Lunar Core-Mantle Boundary Effects (CMB)^{a,b}

Constituent	$\frac{da}{dt} \left(\frac{mm}{year} \right)$	$\frac{de}{dt} \left(\frac{10^{-12}}{year} \right)$	$\frac{di}{dt} \left(\frac{\mu as}{year} \right)$	$\frac{d\varepsilon}{dt} \left(\frac{\mu as}{year} \right)$	$\frac{d\omega_E}{dt} \left(\frac{"}{century^2} \right)$			
Long-period tides								
\mathbf{M}_f	-0.161	0.0057	0.0019	-0.528	0			
\mathbf{M}_m	-0.0178	-0.416	0	0	0			
Diurnal tides								
K_1	0	0	0	-9.51	-93.7			
O_1	4.98	-0.176	-0.0596	8.83	-73.8			
P_1	0	0	0	1.36	-11.4			
Q_1	0.283	2.20	-0.0023	0.335	-2.80			
$\Omega\left(K_1 \text{ nodal}\right)$	0	0	-0.172	0.0154	-1.72			
L + F (O ₁ nodal)	0.181	-0.0064	0.266	0.0241	-2.68			
Semi-diurnal tides								
K_2	0	0	0	-1.10	-10.9			
M_2	31.3	-1.11	-0.375	8.37	-930			
S_2	0	0	0	1.32	-147			
N_2	2.23	17.4	-0.0178	0.397	-44.2			
$\Omega\left(K_2 \text{ nodal}\right)$	0	0	-0.0489	-0.0452	-0.978			
$L + F (M_2 \text{ nodal})$	0.0429	-0.0015	0.0633	-0.0590	-1.27			
Tides within the Moon ^c								
-	-0.387 (-0.471)	-5.49 (-6.9)	-0.459 (-0.51)					
Lunar core-mantle bound	Lunar core-mantle boundary (CMB) ^c							
_	-0.0143 (-0.015)	0 (0)	-0.0429 (-0.04)					

^aShown are results for 14 constituents of tides on Earth, as included in our orbital dynamics model. ^bEffects of lunar tides and lunar core-mantle boundary (CMB) computed respectively from Equations 40–42 and 46–48, and parameter values used in this study. ^cDE440 values are given in parentheses.

steps are large, of order 100 million years. The solutions displayed in Figure 5 assume a constant value of $k \sin \chi$, change more rapidly, and employ the "ode23s" stiff ODE solver.

The orbital dynamics model takes Earth tide $k \sin \chi$ values to be constant, and equal to their present-day values (see Table 5). Tidal energy dissipation rates obtained in our ocean tide model simulations for the discrete set of rotation rates are converted into $k \sin \chi$ values via Equations 20, 22 and 23, using present-day values of a, n, S_A and other constants, and the ω_E value applicable to the simulation in question (Table 2). As we integrate the Earth-Moon system model, we perform a linear interpolation of ocean tide $k \sin \chi$ values for the discrete set of simulated rotation rates, to particular values of ω_E that we obtain while time-stepping the orbital dynamics model. Hence, ω_E serves as a conduit for passing results from a manageable number of ocean tide simulations, performed beforehand with simplifying assumptions described in Section 4.1, into the Earth-Moon system model. In the Earth-Moon system model, we assume that the M_2 ocean tide $k \sin \chi$ values hold for the other semi-diurnal constituents, and that the O_1 ocean tide $k \sin \chi$ values hold for other diurnal constituents. We assume as well that the value of $k \sin \chi$ depends only on Earth's rotation rate, and not on semi-major axis a; because a is a primary control on tidal forcing amplitudes, the latter point is a linearity assumption that we have successfully tested in a small number of cases.

In the present study, we do not simulate any long-period constituents with our ocean tide model, and instead assume that present-day ocean tide values of $k_{20q} \sin \chi_{20q}$ for M_f and M_m , given in Table 5, hold over all time.

DAHER ET AL. 26 of 39

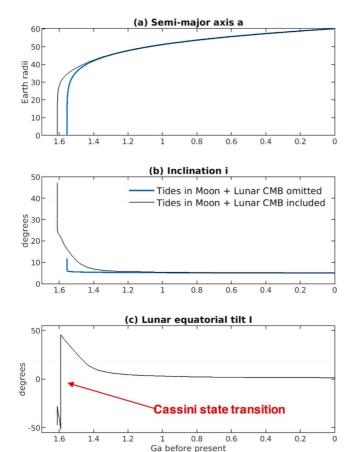


Figure 5. (a) Semi-major axis a and (b) inclination i in simulations with constant ocean tide $k \sin \chi$ values taken from present-day conditions. Solutions that both omit (thick blue curves) and include (thin black curves) tidal and core-mantle boundary (CMB) dissipation within the Moon are shown. (c) Lunar equatorial tilt I, in the solution that includes tidal and CMB dissipation within the Moon.

Although this assumption is open to question, the long period tides dissipate less than 1% of the tidal energy so the effect is small.

The orbital dynamics model is run using ocean tide $k \sin \chi$ values from all four ocean basin geometries considered separately. We also perform 1,000 Monte Carlo simulations of the orbital dynamics model. In each of these Monte Carlo trajectories, for every discrete value of T (Section 4) ranging from 6 to 24 hr in steps of 2 hr, we randomly select $k \sin \chi$ values for M_2 and O_1 from ocean tide simulations done with that value of T and with one of our four basin geometries. In this manner, 1,000 lists of ocean tide $k \sin \chi$ values, which sample the basin geometries randomly for each discrete Earth rotation period, are then used in our time-stepping orbital dynamics model. The orbital dynamics model interpolates the $k \sin \chi$ list at discrete rotation rates to the values of ω_E encountered during the time-stepping. For the Monte Carlo simulations, we found that the T values in the lists should not become finer than 2 hr apart; otherwise, the rapid changes in $k \sin \chi$ arising from the use of different geometries caused numerical problems in some of the integrations.

5.7. Summary of Orbital Dynamics Equations

Diurnal and semi-diurnal tides on Earth extract energy from Earth's rotation, causing it to slow. Part of the extracted energy is dissipated by tides, and part goes into expanding the semi-major axis of the geocentric lunar orbit. For the zonal (2, 0) terrestrial tides, Earth's rotation is unaffected and energy dissipated by tides is extracted from the orbit, yielding a reduced semi-major axis. Energy dissipated by tides and CMB interactions within the Moon also comes from the orbit and contracts the semi-major axis. The eccentricity of the lunar orbit increases from diurnal and semi-diurnal terrestrial tides, but decreases from zonal terrestrial tides and tides within the Moon. At present, the sum of these influences causes the semi-major axis and eccentricity of the lunar orbit to expand, but during evolution, reversal of both early de/dt and early da/dt is possible, as we will see later. The obliquity increases with time and the inclination decreases with time. Obliquity rate $d\varepsilon/dt$ has positive $(M_2, O_1, P_1, \text{ and } S_2)$ and negative $(K_1, K_2, \text{ and } M_f)$ contributions with a positive sum. A resonant K₁ tide could temporarily modify the sign of the obliquity rate.

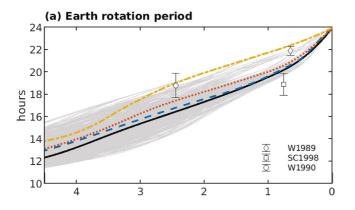
6. Orbital Dynamics Model Results

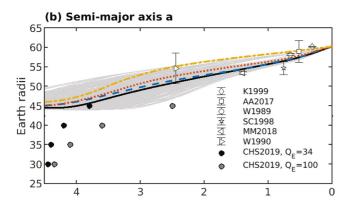
6.1. Orbital Dynamics Results With Constant $k \sin \chi$ Values

Backwards-in-time integration under the assumption of constant, present-day ocean tide $k \sin \chi$ values (taken from Table 5) yields a Gerstenkorn event (Gerstenkorn, 1955, 1967, 1969); a collision between Earth and Moon (a values reaching the Roche limit) at about 1.6 Ga before present (Figure 5a), with a rapidly increasing lunar orbit inclination i (Figure 5b). Inclusion of tidal and CMB dissipation within the Moon, which counteract the effects of terrestrial tides on the evolution of the semi-major axis, pushes the Gerstenkorn event further back in time by about 58 Ma (compare two curves in Figure 5a). In the backwards trajectories, a rapid increase in inclination is seen earlier in the solution with tidal and CMB dissipation within the Moon included, due to the large effects that Moon tides have on inclination. At an a value of about 30.3 Earth radii, the lunar equatorial tilt I undergoes a Cassini state transition (Ward, 1975)—a rapid change in sign—in the solution that includes tidal and CMB dissipation within the Moon (Figure 5c).

DAHER ET AL. 27 of 39







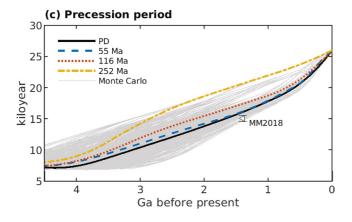


Figure 6. Modeled (a) Earth's rotation period $2\pi/\omega_E$, (b) semi-major axis a, and (c) Milankovitch precession period $2\pi/[d\psi/dt]$, where $d\psi/dt$, the "fundamental precession," or "precession of the equinoxes," is given by Equation 36 over 4.5 Ga. Four of the orbital dynamics results (see legend in (c)) are obtained with ocean tide $k\sin\chi$ values taken from simulations that assume fixed basin geometries (see Figure 1) over time. The 1,000 Monte Carlo realizations (gray curves) employ lists in which, for each value of T (see Section 4), the ocean tide $k\sin\chi$ value is chosen randomly from one of the four different paleogeographies. Tidal rhythmite estimates in (a–c) are tabulated in Table 7. The black and gray filled circles in (b) represent the results of simple "constant-Q" forward models of early Earth-Moon system tidal evolution as calculated by Ćuk et al. (2019, their Table 1) with two different values (34 and 100, respectively) of the early Earth tidal quality factor Q_E .

6.2. Orbital Dynamics Results Using Ocean Tide Model $k \sin \chi$ Values

We now turn to Earth-Moon system solutions that employ results from our ocean tide simulations. For these results, the values of $k \sin \chi$ are not constant in time, due to the effects of Earth's changing rotation rate and varying continental configurations (Section 4). Earth's rotation period $2\pi/\omega_E$ (Figure 6a), semi-major axis a (Figure 6b), and precession period $2\pi/[d\psi/dt]$ (Figure 6c) all decrease as one traverses backwards in time. Geological proxy results are included for all three quantities plotted in Figure 6. Background on the proxy estimates is given in Table 7, and model/proxy comparisons will be discussed in Section 7.2. The semi-major axis plot includes comparisons with the Cuk et al. (2019) model of early Earth-Moon evolution, to be discussed in Section 7.3. The period $2\pi/n$ of the lunar mean motion (not plotted) also decreases as one moves backward in time, via its coupling to a through Equation 35. Obliquity ε (Figure 7a) decreases in a backwards trajectory. Backwards to about 3 Ga, eccentricity e (Figure 7b) is relatively constant, while lunar orbit inclination i (Figure 7c) increases slowly. From about 3–4.5 Ga, both e and i increase rapidly as one traverses backwards in time. The lunar equatorial tilt I, like the lunar inclination i, increases dramatically in the backwards trajectory from about 3-4.5 Ga (Figure 7d). The inclination and lunar equatorial tilt display a wider spread in the 4.5 Ga values of the different Monte Carlo simulations than is seen in the other variables plotted in Figures 6 and 7. The period $2\pi/[d\bar{\omega}/dt]$ associated with the rate of change of longitude of perigee increases as one traverses backwards in time (Figure 8a), as does the nodal period $-2\pi/[d\Omega/dt]$ (Figure 8b). The lunar core-mantle boundary parameters ξ (Figure 8c) and K_{Moon}/C_{Moon} (Figure 8d) undergo order-of-magnitude increases in the backwards trajectories.

The contributions from tides on Earth, tides within the Moon, and the lunar core-mantle boundary to the time evolution d/dt of the semi-major axis a, inclination i, and eccentricity e, in the fixed "PD" basin geometry case, are given in Figure 9. Consistent with inferences from Figure 5a, the effects of tidal and CMB dissipation within the Moon on the semi-major axis a counteract the effects of tides on Earth (Figure 9a), especially from about 3–4.5 Ga before present. Tides within the Moon also counteract the tides on Earth in their effects on eccentricity e (Figure 9c). Tidal energy dissipation on Earth, within the Moon, and at the lunar CMB all increase lunar inclination as one integrates backwards in time. Over most of the backwards trajectory, the magnitude of the effect of tides and CMB dissipation within the Moon on inclination is much greater than the magnitude of the effects of tides on Earth (Figure 9b). The magnitude of the lunar CMB effects from about 3–4.5 Ga is magnified due to the large K_{Moon}/C_{Moon} values seen over this period (Figure 8d).

The minimum, maximum, and mean 4.5 Ga endpoint values of the Earth-Moon system parameters, computed across the Monte Carlo simulations, are given in Table 8. Ninety-five percentage confidence intervals (CI), estimated via the Bias-Corrected and Accelerated (BCa) bootstrapping method with re-sampling (Efron, 1987), are also provided. M_2 ocean tide Q_E values are computed from M_2 ocean tide $k \sin \chi$ values assuming that $k_2 = 0.302$. Wide spreads in the Monte Carlo values, defined as a ratio of maximum to minimum values exceeding two, are seen in lunar inclination i, lunar equatorial tilt I, the lunar CMB parameters ξ and K_{Moon}/C_{Moon} , M_2 tidal dissipation, M_2 $k \sin \chi$, and M_2 Q_E . The ranges and CIs of the 4.5 Ga endpoint values of the Earth-Moon system parameters represent uncertainty estimates for

DAHER ET AL. 28 of 39

Table 7Proxy Tidal Rhythmite Values for Earth's Rotation Period $2\pi/\omega_E$, and Normalized Lunar Orbit Semi-Major Axis $a/R^{a,b,c}$.

Geological formation	Age (Ma)	Reference for age	$2\pi/\omega_E$ (hr)	a/R	Reference for $2\pi/\omega_E$ and/or a/R values
Brazil	313.5	Schmitz and Davydov (2012)		60.2 ± 0.16	Kvale et al. (1999)—K1999
Puncoviscana	515	Adams et al. (2008)		59.0 ± 2.82	de Azarevich and Azarevich (2017)—AA2017
Elatina	650	Rooney et al. (2015)	21.9 ± 0.4	58.2 ± 0.30	G. E. Williams (1989)—W1989
Big Cottonwood	755	Dehler et al. (2010)	18.9 ± 1	54.7 ± 1.71	Sonett and Chan (1998)—SC1998
Xiamaling	≈ 1,400	Zhang et al. (2015)		53.4 ± 0.20	Meyers and Malinverno (2018)—MM2018
Weelli Wolli	2,449	Barley et al. (1997)	18.8 ± 1.1	54.6 ± 3.92	G. E. Williams (1990)—W1990; see also Walker and Zahnle (1986)

^aTidal proxy values, and abbreviations in right-most column, are those used in Figures 6a and 6b. ^bGeological formations, ages, and references for age and Earth-Moon system parameter values are also tabulated. ^cMeyers and Malinverno (2018)—MM2018—also estimated the precession periods p_1 , p_2 , p_3 , and so on, from the Xiamaling formation. Their precession estimate " p_1 " is converted to the fundamental precession period $2\pi/[d\psi/dt]$, using Equation 39, before display in Figure 6c; a value of 15.11 \pm 0.24 kyr is obtained.

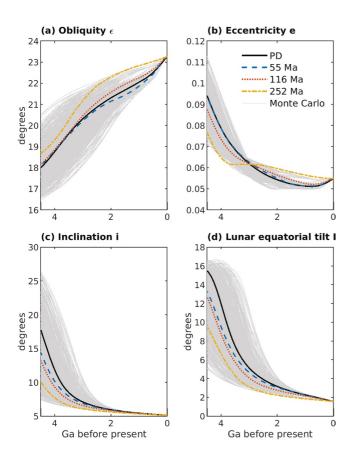


Figure 7. As in Figure 6, but for (a) mean obliquity ε (with Milankovitch variations removed), (b) eccentricity e, (c) inclination i, and (d) lunar equatorial tilt I.

our backwards integrations. However, the orbital dynamics model is missing several important processes (Section 8.3). Thus, the mean values and uncertainty envelopes will be different in our future orbital dynamics results.

7. Discussion of Orbital Dynamics Results

7.1. Conservation of Vertical Angular Momentum

Tian and Wisdom (2020) argue that the vertical angular momentum—the component of the Earth-Moon system angular momentum that is perpendicular to Earth's orbital plane—is quasi-conserved over time, and therefore provides a strong constraint on orbital history. In their Earth-Moon system model, vertical angular momentum is conserved to one part in a thousand over *a* values ranging from 5 to 50*R*. In our results, vertical angular momentum, given by

$$L_z = C(\omega_E)\omega_E \cos\varepsilon + M_M a^2 n \sqrt{1 - e^2} \cos i, \tag{55}$$

is conserved to within 1%, in the constant $k \sin \chi$ solutions of Figure 5, in the orbital dynamics solutions that employ our ocean tide model results (Figures 6–11), and in solutions that employ our ocean tide model results but in which effects of tides in the Moon and the lunar CMB are omitted (not shown). The "Earth spin" component of L_z (first term on the right-hand side of Equation 55) varies by more than a factor of about two in our orbital dynamics solutions that employ ocean tide model results, and by a factor of about six in the constant $k \sin \chi$ solutions. The conservation of the sum of the two components of L_z thus represents a non-trivial test of our orbital dynamics code. The 1% imbalance is larger than that in Tian and Wisdom's (2020) work, likely due to their use of more sophisticated "symplectic map" ODE solvers.

7.2. Comparison With Geological Proxies

We compare our orbital dynamics results with selected geological proxy estimates made from tidal rhythmites. The error bars of Earth rotation period proxy estimates at 650, 755, and 2,449 Ma (Table 7), lie within the envelope of our Monte Carlo estimates (Figure 6a). The error bars of rhythmite semi-major axis a estimates between 0.3 and 2.45 Ga also lie within our

DAHER ET AL. 29 of 39



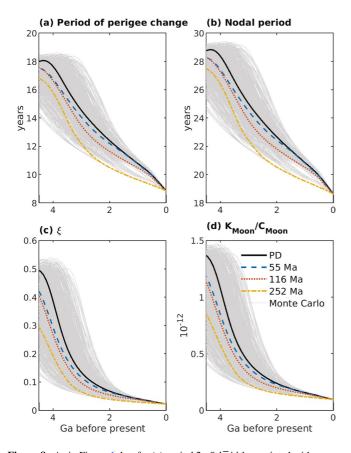


Figure 8. As in Figure 6, but for (a) period $2\pi/[d\bar{\omega}/dt]$ associated with the rate of change of longitude of perigee (Equation 4), (b) nodal period $-2\pi/[d\Omega/dt]$ (Equation 5), (c) ξ , the lunar core-mantle boundary parameter (Equation 49), and (d) K_{Moon}/C_{Moon} (Equation 51), another parameter in the lunar core-mantle boundary equations (Section 5.3). Note that $d\Omega/dt$ is negative.

Monte Carlo envelopes (Figure 6b). As with their 1.4 Ga semi-major axis result, the Meyers and Malinverno (2018) 1.4 Ga tidal rhythmite estimate of precession period lies at the edge of our Monte Carlo envelope of modeled precession period results (Figure 6c). The marginal agreement between our preliminary orbital dynamics model results and some of the proxy results suggests the need for further development of our orbital dynamics model (Section 8.3). In addition, finding new sedimentary archives of paleotidal information in the geological record, and better calibrating these proxies in modern environments with known tidal forcing, will improve the accuracy and temporal resolution of data constraining the history of the Earth-Moon orbit.

7.3. Comparison With Early Earth-Moon Evolution Model

A significant aspect of our results is that the lunar orbit semi-major axis does not approach low values at ~4.5 Ga, as would be predicted by lunar formation models. The values of a in our orbital dynamics simulations that employ ocean tide model results are never smaller than 44.0R, and these simulations do not experience the Cassini state transition in I as seen in Figure 5c. We compare our modeled a values with results from simplified forward models of the early Earth-Moon system (as calculated by Cuk et al., 2019, see their Table 1) in Figure 6b. The simplified forward models assume a constant quality factor, Q_E , for early Earth. Models with low $Q_E = 34$ (i.e., high dissipation rates in Earth) approach our Monte Carlo envelopes at 3.8 Ga, but in models with higher $Q_E = 100$ (i.e., lower dissipation in Earth) a evolves too slowly and does not converge with our Monte-Carlo results. The 4.5 Ga endpoint M₂ ocean tide Q_E values in our simulations are also large, ranging from 50.53 to 279.0 with a mean of 111.8 (Table 8). Large Q_E values lead the simplified forward models to evolve too slowly and render our backward simulations unable to reach realistically small a values at 4.5 Ga. Strong dissipation mechanisms, apparently missing or underestimated in our current model, may be needed to reconcile our orbital dynamics results with those of lunar formation simulations.

If the tidal and CMB dissipation within the Moon are omitted from our orbital dynamics model, then the eccentricity e decreases as one evolves the system backwards in time (not shown), in contrast to the increase seen in Figure 7b, and the inclination i increases much more slowly (also not shown), such that the 4.5 Ga values are much lower than evident in Figure 7c. Thus, the inclusion of tidal and CMB dissipation within the Moon is required for predicting the lunar inclination and eccentricity, which represent critical constraints on lunar formation and early Earth-Moon system models, back in time. Because the Moon does not closely approach the Earth in our current results, our inclination and eccentricity evolution rates likely represent underestimates.

7.4. Implications for Rotation Stabilization Hypothesis

We briefly examine an effect that may have tempered Earth-Moon system evolution by stabilizing Earth rotation rate for a long period. The time evolution of the torques $d[C(\omega_E)\omega_E]/dt$ about the pole, raised by tides on Earth, are displayed in Figure 10. Torques from atmospheric thermal tides, which resonate at an Earth rotation period of about 21 hr, may have counteracted torques due to ocean tides, yielding a long period (~2 Ga) of relatively stable Earth rotation rate (Bartlett & Stevenson, 2016; Zahnle & Walker, 1987). Due to "...the absence of a reliable history of the lunar (oceanic) tide...," Bartlett and Stevenson (2016) constructed a highly simplified model of the torques raised by lunar oceanic tides on Earth. Bartlett and Stevenson (2016) show that as long as the actual lunar oceanic tidal torques are not much larger in magnitude than this simple estimate, a long period of Earth rotation stabilization is possible. During the time of hypothesized Earth rotation rate stabilization, our modeled lunar

DAHER ET AL. 30 of 39

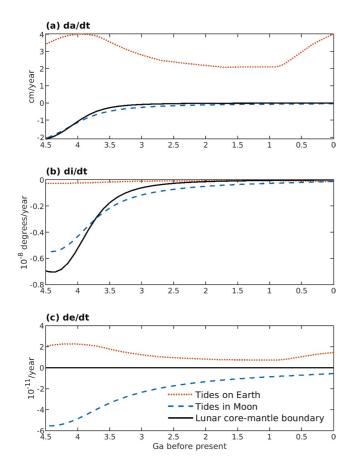


Figure 9. Time derivative d/dt of (a) semi-major axis a, (b) inclination i, and (c) eccentricity e, in the orbital dynamics simulation that employs $k \sin \chi$ values from the ocean tide model and fixed present-day (PD) geometry. Separate time derivative terms associated with tides on Earth, tides within the Moon, and the lunar core-mantle boundary (CMB) are shown in all three frames.

oceanic tidal torques are smaller in magnitude (Figure 10) than the simplified lunar oceanic tidal torques predicted by Bartlett and Stevenson (2016). Our results therefore lend support to their argument for a possible stabilization of Earth's rotation rate, but the inclusion of atmospheric tidal effects into our orbital dynamics model will allow for more definitive conclusions.

7.5. Climatic Implications

Our work has implications for understanding changes in Earth's climate over geological time. Orbital dynamics impact obliquity, the location of solar perihelion with respect to the equinox, the value of solar eccentricity, and precession rate. We discuss the first and last of these here. Obliquity controls Earth's seasons, but there are lesser influences from the other three effects. The 4.5 Ga obliquity ε in our model (Figure 7a; Table 8) is about 3–7° less than it is today. By way of comparison, the 3–7° secular changes in obliquity in our simulations exceed the present-day range (2.4°) of Milankovitch-cycle changes in obliquity, which exerted a significant control on the more recent ice age. The greater precession rates in deep time lie even farther from the chaotic obliquity zone (Laskar & Robutel, 1993, Figure 5c) than the present-day precession rate, lending support to the hypothesis that the Moon serves to stabilize the obliquity, and therefore the climate variability, of Earth (Laskar et al., 1993; Lissauer et al., 2012).

Consistent with the ocean tide model results in Figure 4, trajectories of M_2 and O_1 ocean tide $k \sin \chi$ values in the orbital dynamics model (Figures 11a and 11b) display a general tendency to decrease as one goes farther back in time, due to increases in Earth's rotation rate. However, despite the smaller $k \sin \chi$ values, the modeled M_2 ocean tide energy dissipation rates (Figure 11c) over the period 3–4.5 Ga are generally larger, with Monte Carlo minimum, mean, and maximum 4.5 Ga values of 0.8, 2.7, and 4.8 TW, than the present-day value of about 2.5 TW. The high ocean tide energy dissipation rate in deep time, despite the reduction in $k \sin \chi$ values, is due to the smaller values of semi-major axis a, which increase astronomical tidal forcing.

Some papers in the literature state that the tidal energy dissipation rate over most of Earth's history must have been lower than it is in the present-day,

because the assumption of a "constant present-day tidal dissipation rate" leads to the 1.6 Ga Gerstenkorn event. This argument is not strictly correct. Instead, an assumption of constant " $k \sin \chi$ " yields a Gerstenkorn event at 1.6 Ga. The tidal dissipation rate does not stay constant with constant $k \sin \chi$ values, due to the factors of $1/a^6$ in the energy dissipation rate formulae.

It has been argued (e.g., W. Munk & Wunsch, 1998) that open-ocean tidal dissipation, which ultimately leads to ocean mixing, exerts a strong control on the oceanic meridional overturning circulation, and hence Earth's climate. Our results suggest that deep-time ocean tidal dissipation may have been relatively strong due to the proximity of the Moon to the Earth. A careful examination of the partition between coastal versus open-ocean tidal dissipation is merited in future work. Examination of the dissipation rates in basin geometries with less land mass, which may have characterized the early Earth (Johnson & Wing, 2020; Korenaga, 2013, 2018), also is warranted.

7.6. Implications for Exoplanets

It is essential to use Earth as a proxy for further understanding of coupled orbital and climate evolution, and habitability, on Earth-like extrasolar exoplanets, for which we have limited information. Current observations of terrestrial exoplanets can only infer their mass and orbital period around their star (Winn & Fabrycky, 2015). Numerical models, based on equilibrium tides, are used to simulate potential orbital configurations. Numerical models also are used to simulate climatic conditions and habitability (Grimm et al., 2018; Kasting et al., 1993;

DAHER ET AL. 31 of 39



Table 8Minimum, Mean (With 95% CI, Confidence Intervals), and Maximum 4.5 Ga Values From the Monte Carlo Simulations, for Earth-Moon System Parameters^a

Parameter	Units	Present-day	4.5 Ga Min.	4.5 Ga Mean (95% CI)	4.5 Ga Max.
$2\pi/\omega_E$	hr	23.93	11.40	13.00 (12.95,13.05)	15.54
ε	° (degrees)	23.27	16.47	18.13 (18.08, 18.18)	20.51
a	R	60.27	44.00	45.62 (45.56, 45.67)	49.62
$2\pi/n$	days	27.32	17.03	17.98 (17.95, 18.01)	20.40
e	-	0.0549	0.0714	0.0915 (0.0910, 0.0920)	0.1128
i	° (degrees)	5.145	7.443	15.18 (14.92, 15.49)	26.39
I	° (degrees)	1.570	5.070	12.69 (12.51, 12.85)	16.61
$2\pi/[d\overline{\omega}/dt]$	years	8.864	14.16	17.12 (17.07, 17.16)	18.49
$2\pi/[d\Omega/dt]$	years	18.64	24.61	27.82 (27.77, 27.86)	29.29
ξ	-	0.0226	0.1281	0.3913 (0.3853, 0.3967)	0.5320
K_{Moon}/C_{Moon}	10 ⁻¹⁴ radians/second	9.67	41.46	111.5 (110.1, 113.0)	146.0
$2\pi/[d\psi/dt]$	kiloyears	26.0	6.905	7.880 (7.842, 7.920)	10.86
M ₂ dissipation	TW	2.514	0.8359	2.689 (2.635, 2.745)	4.773
M_2 ocean k sin χ	-	0.0237	0.0011	0.0027 (0.0026, 0.0028)	0.0060
M_2 ocean Q_E	_	12.74	50.53	111.8 (109.7, 114.0)	279.0

^aPresent-day values are provided in the third column.

Seager, 2013; Turbet et al., 2018). All of these modeling results are fraught with uncertainty. For instance, the results shown here and in other papers (Blackledge et al., 2020; Green et al., 2019) demonstrate that tidal dissipation is a strong function of planetary rotation rates and ocean basin geometries, neither of which will be well constrained on exoplanets. In turn, tides impact planetary rotation rate, obliquity, and orbital configuration, all of which are key controllers of habitability, and can yield tidal locking (synchronous rotation; e.g., Barnes, 2017).

The interplay between orbital parameters, obliquity, planetary rotation rate, atmospheric composition, and the amount of starlight received is complex (Del Genio et al., 2018; Way et al., 2016). For example, Venus is uninhabitable due to its proximity to the Sun, dense atmosphere, and very slow retrograde spin (Yang et al., 2014). Yet, in its distant past, it may have been habitable because it had daylengths of tens of days, an ocean, and a different atmospheric composition (Way et al., 2016). This habitable state may have been reached because solar tides in the putative ocean of early Venus rapidly spun it down from daylengths of a few days to tens of days (Green et al., 2019).

8. Summary and Outlook to Future Work

We have investigated the long-term evolution (over 4.5 Ga) of ocean tides and the Earth-Moon system, using ocean tide and orbital dynamics models that are both "high-level," that is, not idealized.

8.1. Summary of Ocean Tide Model Results

We use a global ocean tide model, with realistic ocean basin geometries from the present-day (PD) and from three paleo-reconstructions—55, 116, and 252 Ma. For each of the four geometries, we run separate simulations of the M_2 semi-diurnal tide and O_1 diurnal tide with sidereal Earth rotation periods ranging from approximately 6 to 24 hr, in increments of approximately 2 hr. The ocean tide energy dissipation rate values are translated, via Equations 20, 22 and 23, to the $k \sin \chi$ values employed in the orbital dynamics model. In line with earlier studies based upon idealized ocean tide models (Hansen, 1982; Kagan & Maslova, 1994; Webb, 1982), we find that increasing Earth's rotation rate for a fixed basin geometry generally decreases tidal amplitudes and tidal energy dissipation rates.

DAHER ET AL. 32 of 39



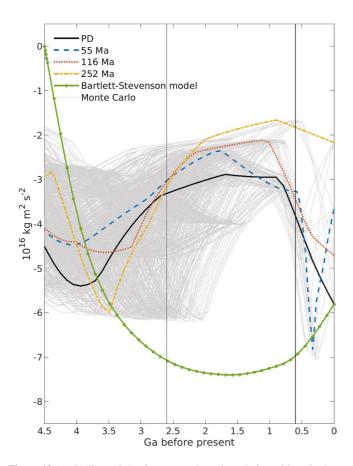


Figure 10. As in Figure 6, but for torques about the pole from tides raised on Earth. Torques from the simplified lunar torque model employed in Bartlett and Stevenson (2016), with semi-major axis values taken from our "PD" fixed geometry simulation, are also given. Thin vertical black lines denote the approximate boundaries of the 0.6–2.6 Ga period of potential Earth rotation rate stabilization explored by Bartlett and Stevenson (2016).

8.2. Summary of Orbital Dynamics Model Results

The Earth-Moon system model, or orbital dynamics model, time-steps the evolution of Earth's rotation rate ω_E , obliquity ε of the Earth's equator plane to the ecliptic plane, the semi-major axis a and eccentricity e of the lunar orbit, and the inclination i of the lunar orbit relative to the ecliptic plane. The Earth-Moon system model is integrated backwards in time to 4.5 Ga before present, the approximate formation time of the Earth-Moon system. The orbital dynamics model includes effects of Earth tides, ocean tides, tides within the Moon, and lunar core-mantle boundary effects. Earth's rotation rate ω_E is of central importance, as it is simultaneously one of the controlling parameters of ocean tide $k \sin \chi$ values, and a key time-stepped variable in the orbital dynamics equations.

The orbital dynamics model employs 14 tidal constituents—the four largest semi-diurnal tides (M_2 , S_2 , N_2 , K_2), the four largest diurnal tides (K_1 , O_1 , P_1 , Q_1), and the two largest long-period tides (M_f , M_m), as well as the diurnal and semi-diurnal node (Ω) and L+F terms, which have a disproportionately large effect on lunar inclination i. The ocean tide $k \sin \chi$ values required at every time-step of the orbital dynamics model are obtained through interpolation of the M_2 and O_1 ocean tide model $k \sin \chi$ values obtained at different discrete rotation rates, to the rotation rate at that particular time-step of the orbital model. Thus, ω_E serves as a conduit for bringing the ocean tide model simulation results into the Earth-Moon system model. The M_2 and O_1 ocean tide $k \sin \chi$ values are assumed to hold for all semi-diurnal and diurnal constituents, respectively. The long-period ocean tide values of $k \sin \chi$, and the Earth tide $k \sin \chi$ values for all 14 constituents, are assumed to be constant in time, and equal to those of the present-day.

We reproduce the Gerstenkorn event (Gerstenkorn, 1955, 1967, 1969)—a collision between Earth and Moon at 1.6 Ga—with ocean tide $k \sin \chi$ values that are assumed constant in time and equal to present-day values. The lunar inclination i takes on values as large as 47°, and the lunar equatorial tilt I changes Cassini state as predicted by Ward (1975).

We perform orbital dynamics simulations with ocean tide model results from all four paleogeometries. We also perform 1,000 Monte Carlo simulations,

which roughly account for our uncertain knowledge of the history of ocean basins, and provide a spread of plausible 4.5 Ga endpoint values of the key Earth-Moon system parameters. The widest ranges in the 4.5 Ga endpoint values are seen in lunar inclination i, lunar equatorial tilt I, lunar CMB parameters ξ and K_{Moon}/C_{Moon} , M_2 tidal dissipation, M_2 $k \sin \chi$, and M_2 Q_E . A drawback for our results is that the semi-major axis at 4.5 Ga ranges from 44.0 to 49.6 Earth radii, much larger than the near-zero values implied by lunar formation models. Therefore, there must be some physics, missing from our current model, that would bring the Earth and Moon closer at 4.5 Ga.

In Section 7, we connect our results to other threads in the literature, including: (a) a discussion of the vertical angular momentum (Tian & Wisdom, 2020); (b) comparison of our modeled results of Earth rotation rate, lunar orbit semi-major axis, and precession rate to results derived from tidal rythmites; (c) comparison of our backwards-in-time trajectories of a to results from forward models of the early Earth-Moon system; and (d) discussion of the hypothesis (Bartlett & Stevenson, 2016; Zahnle & Walker, 1987) that Earth's rotation rate may have been stable for a long (~2 billion year) period during the Precambrian. We also have briefly discussed climatic consequences of the work presented here. The Milankovitch precession period would have been much shorter in the distant past. Ocean tidal dissipation, which affects oceanic meridional overturning circulation and hence Earth's climate, may have been relatively strong in the distant past (e.g., from about 3–4.5 Ga), despite low $k \sin \chi$ values, due to a proximate Moon. Finally, our work has implications for exoplanets, because tidal dissipation affects (and is affected by) planetary rotation rate and orbital configurations, which in turn influence habitability.

DAHER ET AL. 33 of 39



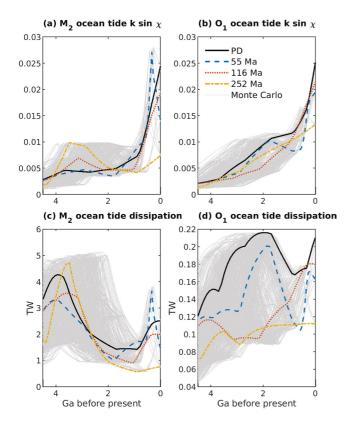


Figure 11. As in Figure 6, but for $k \sin \chi$ values (a–b) and ocean tide energy dissipation rates (c–d) of (a, c) M_2 and (b, d) O_1 .

8.3. Future Work

In future work, we will pursue several improvements to the results presented here.

We will perform ocean tide simulations with all 14 tidal constituents used in our orbital dynamics model, not just M_2 and O_1 . Because ocean tide $k \sin \chi$ values are sensitive to small changes in tidal forcing frequency (Table 5), the assumption made here, that M_2 $k \sin \chi$ values hold for all semi-diurnal constituents and O_1 $k \sin \chi$ values hold for all diurnal constituents, will be revisited. We are likely to use NOAA Modular Ocean Model version 6 (MOM6) for this and other explorations given below. MOM6 was used in early stages of the present study and is currently undergoing important updates, including implementation of a fast SAL solver. More exploration of ocean tide $k \sin \chi$ sensitivity to the reduced semi-major axis a values during orbital evolution will also be undertaken.

We will explore paleogeometries that better sample the range of ocean geometry changes over geological time. Indeed, early Earth may not have had large continental land masses (Johnson & Wing, 2020; Korenaga, 2013, 2018). Furthermore, the reconstructed paleogeometries used here tend to be overly smooth, yielding overestimates of tides and tidal dissipation (Green et al., 2017). To minimize this smoothness, we may use recently developed paleogeography products (Merdith et al., 2021), or fractal models of basin geometries, as in Blackledge et al. (2020). We will also investigate sensitivities of tidal dissipation to uncertainties in the volume of water in the ocean, as in Byrne et al. (2020) and Green et al. (2020). Water volume is most important in resonant states (e.g., at present and around 420 Ma), and those states are short lived in a geological context, probably lasting around 20 Myr or so (e.g., Davies et al., 2020; Green et al., 2018). There is some evidence in the

geological record for water on an early Earth (e.g., Cates & Mojzsis, 2007; O'Neil et al., 2012; Piani et al., 2020), but the details of emerging oceans and continents on the early Earth are still under debate. Another source of uncertainty is the history of large ice caps, which exert a strong control on mean sea level.

We will search for missing physics needed to bring the early Earth and Moon closer together; one candidate mechanism is Earth tide $k \sin \chi$ values in early Earth. Earth tides may have been the predominant tidal energy dissipation mechanism on Earth during early Earth-Moon evolution. Ross and Schubert (1989) argued that Earth tide dissipation in the early Earth may have been larger due to a reduction in viscosity arising from higher temperatures. Therefore, the assumption made here, of Earth tide $k \sin \chi$ values fixed at their current-day values, may need to be changed in future investigations. However, faster rotation rates on early Earth also may result in a predominantly elastic solid Earth response (Lau & Faul, 2019; Lau et al., 2015; Lau et al., 2017). Research on such trade-offs and the resulting Earth tidal dissipation is underway. Related to mantle dissipation is friction arising from coupling between the core and the mantle (e.g., free core nutations; Greff-Lefftz & Legros, 1999) and friction at fluid-solid boundaries (e.g., Correia, 2006). We will build upon theories of length-of-day changes induced by this coupling (e.g., Buffett, 1996; Dumberry & Mound, 2010).

We will consider tides within the cooling Moon, which also may have changed over time. The dissipation at, and flattening of, the lunar CMB likely went through changes as rotation rate slowed, the inner core solidified, the lunar shape underwent changes (Le Bars et al., 2011), and the lunar dynamo weakened and died (Tikoo et al., 2017). In addition, the Moon's rotation can become non-synchronous during the Cassini-state transition (Ćuk et al., 2016) and the Earth-Moon system can undergo periods of chaotic behavior (see also Ćuk et al., 2019).

We will consider how to implement atmospheric thermal tide resonance (Bartlett & Stevenson, 2016; Zahnle & Walker, 1987), into our orbital dynamics equations.

Finally, we will examine how uncertainty envelopes of Earth-Moon system parameters in simulations conducted with the above improvements match uncertainty ranges in both models that forward integrate the early Earth-Moon system (e.g., Ćuk et al., 2016, 2019; Tian & Wisdom, 2020; Touma & Wisdom, 1994) and geological

DAHER ET AL. 34 of 39



Acknowledgments

We thank Mathieu Dumberry (who pointed out the time variable nature of K_{Moon}/C_{Moon}), Luc Lourens (who pointed out the need to discuss ice caps more thoroughly), an anonymous reviewer (who helped trim manuscript length), and the editor (Laurent Montesi) for helpful comments.

B. K. Arbic thanks Robert Krasny for

early discussions about orbital model time-stepping, Richard Ray for information on small tidal constituents. Chris Garrett for comments on tidal resonance. **Dudley Chelton for useful comments** on writing, and Stephen Meyers for discussions on precession rates in Mevers and Malinverno (2018, their Table 2). B. K. Arbic and M. Schindelegger thank Robert Hallberg for discussions on energy dissipation rates due to bed friction in ocean models. Much of B. K. Arbic's contributions to this study took place while he was on sabbatical in France. B. K. Arbic thanks many French colleagues, especially Thierry Penduff, Rosemary Morrow, Nadia Ayoub, and Florent Lyard, for their help in procuring this sabbatical year, J. K. Ansong and B. K. Arbic thank Alistair Adcroft for help in setting up MOM6, and funding from the University of Michigan Associate Professor Support Fund, supported by the Margaret and Herman Sokol Faculty Awards. J. K. Ansong, H. Daher, E. B. Crawford, and B. K. Arbic acknowledge National Science Foundation (NSF) grants OCE-0968783 and OCE-1351837, including Research Experience for Undergraduates (REU) supplements for H. Daher and E. B. Crawford, B. K. Arbic additionally acknowledges NASA grants NNX16AH79G, NNX17AH55G, and 80NSSC20K1135. M. Schindelegger acknowledges Austrian Science Fund (FWF) for grant P30097-N29. S. J. Lock acknowledges NSF grant EAR-1947614. J. X. Mitrovica was supported by Harvard University and NASA grant NNX17AE42G, J. A. M. Green acknowledges the UK's Natural Environment Research Council, grant NE/S009566/1 (MATCH).

A portion of the research described in this study was carried out at the Jet Propulsion Laboratory of the California Institute of Technology, under a contract with the National Aeronautics and Space Administration (80NM0018D0004). Government sponsorship is acknowledged. B. K. Arbic dedicates his contributions to the work presented here to his beloved brother Joel Bernard Arbic, who passed away on December 2, 2017. Joel was passionate about a great many things, especially travel, adventure, family, and friends, and tremendously gifted in ways his older brother Brian was not, especially in endeavors mechanical, athletic, and

proxy results. The largest looming question is whether our Earth-Moon system model can bring the Moon closer to Earth at 4.5 Ga, as expected from the standard paradigm of lunar formation.

Data Availability Statement

The MOM6 simulations used in early drafts of this study were carried out on the Flux supercomputer provided by the University of Michigan Advanced Research Computing Technical Services. Computational resources for the main ocean tide simulations used in this work were provided by the Vienna Scientific Cluster (VSC) and the NASA High-End Computing (HEC) Program through the NASA Advanced Supercomputing (NAS) Division at Ames Research Center. Data sufficient to make Figures 1 and 4–11, the 24 hr results in Figures 2 and 3, and Figures S1 and S2 are provided in Arbic and Schindelegger (2021). A subset of the computational code used in this paper is also provided in Arbic and Schindelegger (2021).

References

Adams, C., Miller, H., Toselli, A., & Griffin, W. (2008). The Puncoviscana Formation of northwest Argentina: U-Pb geochronology of detrital zircons and Rb-Sr metamorphic ages and their bearing on its stratigraphic age, sediment provenance and tectonic setting. *Neues Jahrbuch für Geologie und Paläontologie - Abhandlungen*, 247, 341–352. https://doi.org/10.1127/0077-7749/2008/0247-0341

Arbic, B. K., Alford, M. H., Ansong, J. K., Buijsman, M. C., Ciotti, R. B., Farrar, J. T., et al. (2018). A primer on global internal tide and internal gravity wave continuum modeling in HYCOM and MITgcm. In E. P. Chassignet, A. Pascual, J. Tintore, & J. Verron (Eds.), New frontiers in operational oceanography (pp. 307–392). GODAE OceanView. https://doi.org/10.17125/gov2018.ch13

Arbic, B. K., & Garrett, C. (2010). A coupled oscillator model of shelf and ocean tides. *Continental Shelf Research*, 30, 564–574. https://doi.org/10.1016/j.csr.2009.07.008

Arbic, B. K., Garner, S. T., Hallberg, R. W., & Simmons, H. L. (2004). The accuracy of surface elevations in forward global barotropic and baroclinic tide models. Deep Sea Research Part II: Topical Studies in Oceanography, 51, 3069–3101. https://doi.org/10.1016/j.dsr2.2004.09.014

Arbic, B. K., Karsten, R. H., & Garrett, C. (2009). On tidal resonance in the global ocean and the back-effect of coastal tides upon open-ocean tides. *Atmosphere-Ocean*, 47, 239–266. https://doi.org/10.3137/OC311.2009

Arbic, B. K., MacAyeal, D. R., Mitrovica, J. X., & Milne, G. A. (2004). Paleoclimate: Ocean tides and Heinrich events. *Nature*, 432, 460. https://doi.org/10.1038/432460a

Arbic, B. K., Mitrovica, J. X., MacAyeal, D. R., & Milne, G. A. (2008). On the factors behind large Labrador Sea tides during the last glacial cycle and the potential implications for Heinrich events. *Paleoceanography*, 23, PA3211. https://doi.org/10.1029/2007PA001573

Arbic, B. K., & Schindelegger, M. (2021). Long-term Earth-Moon evolution with high-level orbit and ocean tide models [Dataset]. University of Michigan–Deep Blue Data. https://doi.org/10.7302/ZCK4-0058

Arbic, B. K., St-Laurent, P., Sutherland, G., & Garrett, C. (2007). On the resonance and influence of the tides in Ungava Bay and Hudson Strait. Geophysical Research Letters, 34, L17606. https://doi.org/10.1029/2007GL030845

Barboni, M., Boelnke, P., Keller, B., Kohl, I. E., Schoene, B., Young, E. D., & McKeegan, K. D. (2017). Early formation of the Moon 4.51 billion years ago. *Science Advances*, 3, e1602365. https://doi.org/10.1126/sciadv.1602365

Barley, M. E., Pickard, A. L., & Sylvester, P. J. (1997). Emplacement of a large igneous province as a possible cause of banded iron formation 2.45 billion years ago. *Nature*, 385, 55–58. https://doi.org/10.1038/385055a0

Barnes, R. (2017). Tidal locking of habitable exoplanets. Celestial Mechanics and Dynamical Astronomy, 129, 509–536. https://doi.org/10.1007/s10569-017-9783-7

Bartlett, B. C., & Stevenson, D. J. (2016). Analysis of a Precambrian resonance-stabilized day length. *Geophysical Research Letters*, 43, 5716–5724. https://doi.org/10.1002/2016GL068912

Benz, W., Slattery, W. L., & Cameron, A. G. W. (1986). The origin of the Moon and the single-impact hypothesis I. *Icarus*, 66, 515–535. https://doi.org/10.1016/0019-1035(86)90088-6

Benz, W., Slattery, W. L., & Cameron, A. G. W. (1987). The origin of the Moon and the single-impact hypothesis II. *Icarus*, 71, 30–45. https://doi.org/10.1016/0019-1035(87)90160-6

Benz, W., Slattery, W. L., & Melosh, H. J. (1989). The origin of the Moon and the single-impact hypothesis III. *Icarus*, 81, 113–131. https://doi.org/10.1016/0019-1035(89)90129-2

Bills, B. G., & Ray, R. D. (1999). Lunar orbital evolution: A synthesis of recent results. *Geophysical Research Letters*, 26, 3045–3048. https://doi.org/10.1029/1999GL008348

Blackledge, B. W., Green, J. A. M., Barnes, R., & Way, M. J. (2020). Tides on other Earths: Implications for exoplanet and palaeo-tidal simulations. *Geophysical Research Letters*, 47, e2019GL085746. https://doi.org/10.1029/2019GL085746

Borg, L. E., Connelly, J. N., Boyet, M., & Carlson, R. W. (2011). Chronological evidence that the Moon is either young or did not have a global magma ocean. *Nature*, 477, 70–72. https://doi.org/10.1038/nature10328

Boulila, S., Laskar, J., Haq, B. U., Galbrun, B., & Hara, N. (2018). Long-term cyclicities in Phanerozoic sea-level sedimentary record and their potential drivers. *Global and Planetary Change*, 165, 128–136. https://doi.org/10.1016/j.gloplacha.2018.03.004

Brown, M., Johnson, T., & Gardiner, N. J. (2020). Plate tectonics and the Archean Earth. *Annual Review of Earth and Planetary Sciences*, 48(1), 291–320. https://doi.org/10.1146/annurev-earth-081619-052705

Buffett, B. A. (1996). Gravitational oscillations in the length of day. Geophysical Research Letters, 23, 2279–2282. https://doi.org/10.1029/96GL02083

Byrne, H. M., Green, J. A. M., Balbus, S. A., & Ahlberg, P. A. (2020). Tides: A key environmental driver of osteichthyan evolution and the fish-tetrapod transition? *Proceedings of the Royal Society A: Mathematical, Physical & Engineering Sciences*, 476, 20200355. https://doi.org/10.1098/rspa.2020.0355

Cameron, A. G. W. (1997). The origin of the Moon and the single-impact hypothesis V. *Icarus*, 126, 126–137. https://doi.org/10.1006/icar.1996.5642

DAHER ET AL. 35 of 39



artistic. Joel will forever be missed by his wife, two sons, parents, two brothers, in-laws, two nieces, other relatives, and numerous friends around the world. Cameron, A. G. W., & Benz, W. (1991). The origin of the Moon and the single-impact hypothesis IV. *Icarus*, 92, 204–216. https://doi.org/10.1016/0019-1035(91)90046-V

Cameron, A. G. W., & Ward, W. R. (1976). The origin of the Moon. In 7th lunar and planetary science conference (Vol. 7, pp. 120-122).

Canup, R. M., & Asphaug, E. (2001). Origin of the Moon in a giant impact near the end of the Earth's formation. *Nature*, 412, 708–712. https://doi.org/10.1038/35089010

Cartwright, D. E. (1977). Oceanic tides. Reports on Progress in Physics, 40, 665-708. https://doi.org/10.1088/0034-4885/40/6/002

Cartwright, D. E. (1993). Theory of ocean tides with application to altimetry. In Satellite altimetry in geodesy and oceanography (pp. 100–141). Springer.

Cates, N. L., & Mojzsis, S. J. (2007). Pre-3750 Ma supracrustal rocks from the Nuvvuagittuq supracrustal belt, northern Quebec. Earth and Planetary Science Letters, 255, 9–21. https://doi.org/10.1016/j.epsl.2006.11.034

Chapront-Touzé, M., & Chapront, J. (1988). Elp 2000-85: A semi-analytical lunar ephemeris adequate for historical times. Astronomy and Astro-physics, 190, 342–352.

Chapront-Touzé, M., & Chapront, J. (1991). Lunar tables and programs from 4000 B.C. to A.D. 8000. Willmann-Bell.

Correia, A. C. M. (2006). The core–mantle friction effect on the secular spin evolution of terrestrial planets. Earth and Planetary Science Letters, 252, 398–412. https://doi.org/10.1016/j.epsl.2006.10.007

Ćuk, M., Hamilton, D. P., Lock, S. J., & Stewart, S. T. (2016). Tidal evolution of the Moon from a high-obliquity, high-angular-momentum Earth. Nature, 539, 402–406. https://doi.org/10.1038/nature19846

Ćuk, M., Hamilton, D. P., & Stewart, S. T. (2019). Early dynamics of the lunar core. *Journal of Geophysical Research: Planets*, 124, 2917–2928. https://doi.org/10.1029/2019JE006016

Dahlen, F. A. (1976). The passive influence of the oceans upon the rotation of the Earth. *Geophysical Journal of the Royal Astronomical Society*, 46, 363–406. https://doi.org/10.1111/j.1365-246x.1976.tb04163.x

Darwin, G. H. (1892). The tides and kindred phenomena in the solar system. Nova, 60(1), 213.

Davies, H. S., Green, J. A. M., & Duarte, J. C. (2020). Back to the future II: Tidal evolution of four supercontinent scenarios. Earth System Dynamics, 11, 291–299. https://doi.org/10.5194/esd-11-291-2020

de Azarevich, V. L. L., & Azarevich, M. B. (2017). Lunar recession encoded in tidal rhythmites: A selective overview with examples from Argentina. *Geo-Marine Letters*, 37, 333–344. https://doi.org/10.1007/s00367-017-0500-z

Dehler, C. M., Fanning, C. M., Link, P. K., Kingsbury, E. M., & Rybczynski, D. (2010). Maximum depositional age and provenance of the Uinta Mountain Group and Big Cottonwood Formation, northern Utah: Paleogeography of rifting western Laurentia. *The Geological Society of America Bulletin*, 122, 1686–1699. https://doi.org/10.1130/B30094.1

Del Genio, A. D., Way, M. J., Amundsen, D. S., Aleinov, I., Kelley, M., Kiang, N. Y., & Clune, T. L. (2018). Habitable climate scenarios for Proxima Centauri b with a dynamic ocean. *Astrobiology*, 19, 99–125. https://doi.org/10.1089/ast.2017.1760

Dickey, J. O., Bender, L., Faller, J. E., Newhall, X. X., Ricklefs, R. L., Ries, J. G., et al. (1994). Lunar laser ranging: A continuing legacy of the Apollo program. Science, 265, 482–490. https://doi.org/10.1126/science.265.5171.482

Dumberry, M., & Mound, J. (2010). Inner core—mantle gravitational locking and the super-rotation of the inner core. Geophysical Journal International, 181, 806–817. https://doi.org/10.1111/j.1365-246X.2010.04563.x

Efron, B. (1987). Better bootstrap confidence intervals. Journal of the American Statistical Association, 82, 171–185. https://doi.org/10.1080/01621459 1987 10478410

Egbert, G. D., & Erofeeva, S. Y. (2002). Efficient inverse modeling of barotropic ocean tides. *Journal of Atmospheric and Oceanic Technology*, 19, 183–204. https://doi.org/10.1175/1520-0426(2002)019<0183:eimobo>2.0.co;2

Egbert, G. D., & Ray, R. D. (2000). Significant dissipation of tidal energy in the deep ocean inferred from satellite altimeter data. *Nature*, 405, 775–778. https://doi.org/10.1038/35015531

Egbert, G. D., & Ray, R. D. (2001). Estimates of M₂ tidal energy dissipation from TOPEX/Poseidon altimeter data. *Journal of Geophysical Research Oceans*, 106, 22475–22502. https://doi.org/10.1029/2000jc000699

Egbert, G. D., & Ray, R. D. (2003). Semi-diurnal and diurnal tidal dissipation from TOPEX/Poseidon altimetry. *Geophysical Research Letters*, 30, 1907. https://doi.org/10.1029/2003GL017676

Egbert, G. D., Ray, R. D., & Bills, B. G. (2004). Numerical modeling of the global semidiurnal tide in the present day and in the Last Glacial Maximum. *Journal of Geophysical Research Oceans*, 109, C03003. https://doi.org/10.1029/2003JC001973

Einšpigel, D., & Martinec, Z. (2017). Time-domain modeling of global ocean tides generated by the full lunisolar potential. *Ocean Dynamics*, 67, 165, 189. https://doi.org/10.1007/s.10236.016.1016.1

165–189. https://doi.org/10.1007/s10236-016-1016-1 Evans, D. A. D. (2013). Reconstructing pre-Pangean supercontinents. *The Geological Society of America Bulletin*, 125(11–12), 1735–1751.

Farrell, W. E. (1972). Deformation of the Earth by surface loads. Reviews of Geophysics and Space Physics, 10, 761–797. https://doi.org/10.1029/re010i003p00761

Garrett, C. (1972). Tidal resonance in the Bay of Fundy and Gulf of Maine. Nature, 238, 441-443. https://doi.org/10.1038/238441a0

Garrett, C. J. R., & Munk, W. (1971). The age of the tide and "Q" of the oceans. Deep-Sea Research, 38, 493-503. https://doi.org/10.1016/0011-7471(71)90073-8

Gerstenkorn, H. (1955). Über Gezeitenreibung beim Zweikörperproblem. Zeitschrift für Astrophysik, B36, 245–274.

Gerstenkorn, H. (1967). On the controversy over the effect of tidal friction upon the history of the Earth-Moon system. *Icarus*, 7, 160–167. https://doi.org/10.1016/0019-1035(67)90060-7

Gerstenkorn, H. (1969). The earliest past of the Earth-Moon system. Icarus, 11, 189-207. https://doi.org/10.1016/0019-1035(69)90044-x

Gill, A. E. (1982). Atmosphere-ocean dynamics. International Geophysics Series (Vol. 30). Academic Press.

https://doi.org/10.1130/B30950.1

Goldreich, P. (1966). History of the lunar orbit. Reviews of Geophysics, 4, 411-439. https://doi.org/10.1029/RG004i004p00411

Green, J. A. M. (2010). Ocean tides and resonance. Ocean Dynamics, 60, 1243-1253. https://doi.org/10.1007/s10236-010-0331-1

Green, J. A. M., Davies, H. S., Duarte, J. C., Creveling, J. R., & Scotese, C. (2020). Weak tides during Cryogenian glaciations. *Nature Communications*, 11, 6227. https://doi.org/10.1038/s41467-020-20008-3

Green, J. A. M., & Huber, M. (2013). Tidal dissipation in the early Eocene and implications for ocean mixing. Geophysical Research Letters, 40, 2707–2713. https://doi.org/10.1002/grl.50510

Green, J. A. M., Huber, M., Waltham, D., Buzan, J., & Wells, M. (2017). Explicitly modelled deep-time tidal dissipation and its implication for lunar history. Earth and Planetary Science Letters, 461, 46–53. https://doi.org/10.1016/j.epsl.2016.12.038

Green, J. A. M., Molloy, J. L., Davies, H. S., & Duarte, J. C. (2018). Is there a tectonically driven super-tidal cycle? *Geophysical Research Letters*, 45, 3568–3576. https://doi.org/10.1002/2017GL076695

DAHER ET AL. 36 of 39



- Green, J. A. M., Way, M. J., & Barnes, R. (2019). Consequences of tidal dissipation in a putative Venusian ocean. *The Astrophysical Journal Letters*, 876, L22. https://doi.org/10.3847/2041-8213/ab133b
- Greff-Lefftz, M., & Legros, H. (1999). Core rotational dynamics and geological events. Science, 286, 1707–1709. https://doi.org/10.1126/science.286.5445.1707
- Griffiths, S. D., & Peltier, W. R. (2009). Modeling of polar ocean tides at the Last Glacial Maximum: Amplification, sensitivity, and climatological implications. *Journal of Climate*, 22, 2905–2924. https://doi.org/10.1175/2008JCL12540.1
- Grimm, S. L., Demory, B.-O., Gillon, M., Dorn, C., Agol, E., Burdanov, A., et al. (2018). The nature of the TRAPPIST-1 exoplanets. Astronomy and Astrophysics, 613, A68. https://doi.org/10.1051/0004-6361/201732233
- Hansen, K. S. (1982). Secular effects of oceanic tidal dissipation on the Moon's orbit and the Earth's rotation. Reviews of Geophysics, 20, 457–480. https://doi.org/10.1029/rg020i003p00457
- Hartmann, W. K., & Davis, D. R. (1975). Satellite-sized planetesimals and lunar origin. *Icarus*, 24, 504–515. https://doi.org/10.1016/0019-1035(75)90070-6
- Heath, R. A. (1981). Estimates of the resonant period and Q in the semi-diurnal tidal band in the North Atlantic and Pacific Oceans. *Deep Sea Research Part A: Oceanographic Research Papers*, 28, 481–493. https://doi.org/10.1016/0198-0149(81)90139-4
- Hendershott, M. C. (1972). The effects of solid Earth deformation on global ocean tides. *Geophysical Journal International*, 29, 389–402. https://doi.org/10.1111/j.1365-246x.1972.tb06167.x
- Hendershott, M. C. (1981). Long waves and ocean tides. In B. A. Warren, & C. Wunsch (Eds.), Evolution of physical oceanography (pp. 292–341). MIT Press.
- Herold, N., Buzan, J., Seton, M., Goldner, A., Green, J. A. M., Müller, R. D., et al. (2014). A suite of early Eocene (~55 Ma) climate model boundary conditions. *Geoscientific Model Development*, 7, 2077–2090. https://doi.org/10.5194/gmd-7-2077-2014
- Jayne, S. R., & St Laurent, L. C. (2001). Parameterizing tidal dissipation over rough topography. Geophysical Research Letters, 28, 811–814. https://doi.org/10.1029/2000g1012044
- Johnson, B. W., & Wing, B. A. (2020). Limited Archaean continental emergence reflected in an early Archaean ¹⁸O-enriched ocean. Nature Geoscience, 13, 243–248. https://doi.org/10.1038/s41561-020-0538-9
- Kagan, B. A., & Maslova, N. B. (1994). A stochastic model of the Earth-Moon tidal evolution accounting for cyclic variations of resonant properties of the ocean: An asymptotic solution. Earth, Moon, and Planets, 66, 173–188. https://doi.org/10.1007/bf00644130
- erties of the ocean: An asymptotic solution. Earth, Moon, and Planets, 66, 1/3–188. https://doi.org/10.1007/bf00644130

 Kagan, B. A., & Sundermann, J. (1996). Dissipation of tidal energy, paleotides, and evolution of the Earth-Moon system. In R. Dmowska, & B.
- Saltzman (Eds.), Advances in geophysics (Vol. 38, pp. 179–266). Academic Press. https://doi.org/10.1016/s0065-2687(08)60021-7
 Kasting, J. F., Whitmire, D. P., & Reynolds, R. T. (1993). Habitable zones around main sequence stars. *Icarus*, 101, 108–128. https://doi.org/10.1006/jcar.1993.1010
- Kaula, W. M. (1964). Tidal dissipation by solid friction and the resulting orbital evolution. *Reviews of Geophysics*, 2, 661–685. https://doi.
- org/10.1029/RG002i004p00661 Kaula, W. M. (1966). *Theory of satellite geodesy: Applications of satellites to geodesy.* Blaisdell Publishing Co. Reprinted in 2000 by Dover.
- Korenaga, J. (2013). Initiation and evolution of plate tectonics on Earth: Theories and observations. Annual Review of Earth and Planetary Sciences, 41, 117–151. https://doi.org/10.1146/annurev-earth-050212-124208
- Korenaga, J. (2018). Estimating the formation age of distribution of continental 494 crust by unmixing zircon ages. Earth and Planetary Science Letters, 482, 388–395, https://doi.org/10.1016/j.epsl.2017.11.039
- Kruijer, T. S., & Kleine, T. (2017). Tungsten isotopes and the origin of the Moon. Earth and Planetary Science Letters, 475, 15–24. https://doi.org/10.1016/j.epsl.2017.07.021
- Kvale, E. P., Johnson, H. W., Sonett, C. P., Archer, A. W., & Zawistoski, A. (1999). Calculating lunar retreat rates using tidal rhythmites. *Journal of Sedimentary Research*, 69, 1154–1168. https://doi.org/10.2110/jsr.69.1154
- Lambeck, K. (1977). Tidal dissipation in the oceans: Astronomical, geophysical and oceanographic consequences. Philosophical Transactions of the Royal Society of London A: Mathematical, Physical and Engineering Sciences, 287, 545–594. https://doi.org/10.1098/rsta.1977.0159
- Laskar, J., Fienga, A., Gastineau, M., & Manche, H. (2011). La2010: A new orbital solution for the long-term motion of the Earth. Astronomy and Astrophysics, 532, A89. https://doi.org/10.1051/0004-6361/201116836
- Laskar, J., Joutel, F., & Robutel, P. (1993). Stabilization of the Earth's obliquity by the Moon. Nature, 361, 615–617. https://doi.org/10.1038/361615a0
- Laskar, J., & Robutel, P. (1993). The chaotic obliquity of the planets. Nature, 361, 608-612. https://doi.org/10.1038/361608a0
- Laskar, J., Robutel, P., Joutel, F., Gastineau, M., Correia, A. C. M., & Levrard, B. (2004). A long-term numerical solution for the insolation quantities of the Earth. Astronomy and Astrophysics, 428, 261–285. https://doi.org/10.1051/0004-6361:20041335
- Lau, H. C. P., & Faul, U. H. (2019). Anelasticity from seismic to tidal timescales: Theory and observations. Earth and Planetary Science Letters, 508, 18–29. https://doi.org/10.1016/j.epsl.2018.12.009
- Lau, H. C. P., Faul, U., Mitrovica, J. X., Al-Attar, D., Tromp, J., & Garapić, G. (2017). Anelasticity across seismic to tidal timescales: A self-consistent approach. Geophysical Journal International, 208, 368–384. https://doi.org/10.1093/gji/ggw401
- Lau, H. C. P., Yang, H.-Y., Tromp, J., Mitrovica, J., Latychev, K., & Al-Attar, D. (2015). A normal mode treatment of semi-diurnal body tides on
- an aspherical, rotating and anelastic Earth. *Geophysical Journal International*, 202, 1392–1406. https://doi.org/10.1093/gji/ggv227 Le Bars, M., Wieczorek, M. A., Karatekin, O., Cébron, D., & Laneuville, M. (2011). An impact–driven dynamo for the early Moon. *Nature*, 479,
- Levrard, B., & Laskar, J. (2003). Climate friction and the Earth's obliquity. Geophysical Journal International, 154, 970–990. https://doi.org/10.1046/j.1365-246X.2003.02021.x
- Lissauer, J. J., Barnes, J. W., & Chambers, J. E. (2012). Obliquity variations of a moonless Earth. *Icarus*, 217, 77–87. https://doi.org/10.1016/j.
- icarus.2011.10.013

 Lock, S. J., Bermingham, K. R., Parai, R., & Boyet, M. (2020). Geochemical constraints on the origin of the Moon and preservation of ancient terrestrial heterogeneities. *Space Science Reviews*, 216, 109. https://doi.org/10.1007/s11214-020-00729-z
- Lock, S. J., Stewart, S. T., Petaev, M. I., Leinhardt, Z., Mace, M. T., Jacobsen, S. B., & Ćuk, M. (2018). The origin of the Moon within a terrestrial synestia. *Journal of Geophysical Research: Planets*, 123, 910–951. https://doi.org/10.1002/2017JE005333
- Lourens, L. J., Wehausen, R., & Brumsack, H. J. (2001). Geological constraints on tidal dissipation and dynamical ellipticity of the Earth over the past three million years. *Nature*, 409, 1029–1033. https://doi.org/10.1038/35059062
- MacDonald, G. J. F. (1964). Tidal friction. Reviews of Geophysics, 2, 467–541. https://doi.org/10.1029/RG002i003p00467
- MacDonald, G. J. F. (1966). Origin of the Moon: Dynamical considerations. In The earth-moon system (pp. 165–209). Springer. https://doi.org/10.1007/978-1-4684-8401-4_12

DAHER ET AL. 37 of 39

215-218. https://doi.org/10.1038/nature10565



- Maurice, M., Tosi, N., Schwinger, S., Breuer, D., & Kleine, T. (2020). A long-lived magma ocean on a young Moon. Science Advances, 6, eaba8949. https://doi.org/10.1126/sciadv.aba8949
- Melosh, H. J., & Kipp, M. E. (1989). Giant impact theory of the Moon's origin: First 3-D hydrocode results. In 20th lunar and planetary science conference (Vol. 20, pp. 685–686).
- Merdith, A. S., Williams, S. E., Collins, A. S., Tetley, M. G., Mulder, M. L., Blades, J. A., et al. (2021). Extending full-plate tectonic models into deep time: Linking the Neoproterozoic and the Phanerozoic. *Earth-Science Reviews*, 214, 103477. https://doi.org/10.1016/j. earscirev.2020.103477
- Meyers, S. R., & Malinverno, A. (2018). Proterozoic Milankovitch cycles and the history of the solar system. Proceedings of the National Academy of Sciences of the United States of America, 115, 6363–6368. https://doi.org/10.1073/pnas.1717689115
- Morrow, E., Mitrovica, J. X., Forte, A., Glišović, P., & Huybers, P. (2012). An enigma in estimates of the Earth's dynamic ellipticity. *Geophysical Journal International*. https://doi.org/10.1111/j.1365-246X.2012.05703.x
- Müller, J., Murphy, T. W., Jr., Schreiber, U., Shelus, P. J., Torre, J.-M., Williams, J. G., et al. (2019). Lunar laser ranging—a tool for general relativity, lunar geophysics and earth science. *Journal of Geodesy*, 93, 2195–2210. https://doi.org/10.1007/s00190-019-01296-0
- Müller, M. (2007). The free oscillations of the World Ocean in the period range 8 to 165 hours including the full loading effect. *Geophysical Research Letters*, 34, L05606. https://doi.org/10.1029/2006g1028870
- Müller, M. (2008a). Synthesis of forced oscillations, Part I: Tidal dynamics and the influence of the loading and self-attraction effect. Ocean Modelling, 20, 207–222. https://doi.org/10.1016/j.ocemod.2007.09.001
- Müller, M. (2008b). A large spectrum of free oscillations of the World Ocean including the full ocean loading and self-attraction effects. In *Hamburg studies on maritime affairs*. Springer Berlin.
- Müller, R. D., Sdrolias, M., Gaina, C., & Roest, W. R. (2008). Age, spreading rates, and spreading asymmetry of the world's ocean crust. Geochemistry, Geophysics, Geosystems, 9, Q04006. https://doi.org/10.1029/2007gc001743
- Müller, R. D., Sdrolias, M., Gaina, C., Steinberger, B., & Heine, C. (2008). Long-term sea-level fluctuations driven by ocean basin dynamics. Science, 319, 1357–1362. https://doi.org/10.1126/science.1151540
- Müller, R. D., Seton, M., Zahirovic, S., Williams, S. E., Matthews, K. J., Wright, N. M., et al. (2016). Ocean basin evolution and global-scale plate reorganization events since Pangea breakup. Annual Review of Earth and Planetary Sciences, 44, 107–138. https://doi.org/10.1146/annurev-earth-060115-012211
- Munk, W. (1968). Once again-tidal friction. The Quarterly Journal of the Royal Astronomical Society, 9, 352-375.
- Munk, W., & Wunsch, C. (1998). Abyssal recipes II: Energetics of tidal and wind mixing. Deep Sea Research Part I: Oceanographic Research Papers, 45, 1977–2010. https://doi.org/10.1016/s0967-0637(98)00070-3
- Munk, W. H., & MacDonald, G. J. F. (1960). The rotation of the Earth. Cambridge University Press.
- Nance, R. D., & Murphy, J. B. (2013). Origins of the supercontinent cycle. Geoscience Frontiers, 4, 439–448. https://doi.org/10.1016/j.gsf.2012.12.007
- O'Neil, J., Carlson, R. W., Paquette, J.-L., & Francis, D. (2012). Formation age and metamorphic history of the Nuvvuagittuq Greenstone Belt. Precambrian Research, 220–221, 23–44. https://doi.org/10.1016/j.precamres.2012.07.009
- Ooe, M. (1989). Effects of configuration and bathymetry of the oceans on the tidal dissipation of the Earth's rotation. *Journal of Physics of the Earth*, 37, 345–355. https://doi.org/10.4294/jpe1952.37.345
- Park, R. S., Folkner, W. M., Williams, J. G., & Boggs, D. H. (2021). The JPL planetary and lunar ephemerides DE440 and DE441. *The Astronomical Journal*, 161, 105. https://doi.org/10.3847/1538-3881/abd414
- Petit, G., & Luzum, B. (2010). IERS conventions (2010), IERS Technical Note No. 36, International Earth Rotation and Reference Systems Service (IERS). (Tech. Rep.). Verlag des Bundesamts für Kartographie und Geodäsie, Frankfurt am Main. Retrieved from http://www.iers.org/TN36/
- Piani, L., Marrocchi, Y., Rigaudier, T., Vacher, L. G., Thomassin, D., & Marty, B. (2020). Earth's water may have been inherited from material similar to enstatite chondrite meteorites. *Science*, 369, 1110–1113. https://doi.org/10.1126/science.aba1948
- Piper, J. (2018). Dominant Lid Tectonics behaviour of continental lithosphere in Precambrian times: Palaeomagnetism confirms prolonged quasi-integrity and absence of supercontinent cycles. *Geoscience Frontiers*, 9(1), 61–89. https://doi.org/10.1016/j.gsf.2017.07.009
- Platzman, G. W. (1984). Normal modes of the World Ocean. Part IV: Synthesis of diurnal and semidiurnal tides. *Journal of Physical Oceanog-raphy*, 14, 1532–1550. https://doi.org/10.1175/1520-0485(1984)014<1532:nmotwo>2.0.co;2
- Poliakow, E. (2004). Numerical modelling of the paleotidal evolution of the Earth-Moon system. *Proceedings of the International Astronomical Union*, 2004(IAUC197), 445–452. https://doi.org/10.1017/s174392130400897x
- Ray, R. D. (1994). Tidal energy dissipation: Observations from astronomy, geodesy, and oceanography. In S. K. Majumdar, E. W. Miller, G. S. Forbes, R. F. Schmalz, & A. A. Panah (Eds.), *The oceans* (pp. 171–185). Pennsylvania Academy of Sciences.
- Ray, R. D. (1998). Ocean self-attraction and loading in numerical tidal models. Marine Geodesy, 21, 181–192. https://doi. org/10.1080/01490419809388134
- Ray, R. D., Eanes, R. J., & Lemoine, F. G. (2001). Constraints on energy dissipation in the Earth's body tide from satellite tracking and altimetry. Geophysical Journal International, 144, 471–480. https://doi.org/10.1046/j.1365-246x.2001.00356.x
- Rooney, A. D., Strauss, J. V., Brandon, A. D., & Macdonald, F. A. (2015). A cryogenian chronology: Two long-lasting synchronous Neoprotero-zoic glaciations. *Geology*, 43, 459–462. https://doi.org/10.1130/G36511.1
- Ross, M. N., & Schubert, G. (1989). Evolution of the lunar orbit with temperature-and frequency-dependent dissipation. *Journal of Geophysical Research Solid Earth*, 94, 9533–9544. https://doi.org/10.1029/jb094jb07p09533
- Rubincam, D. P. (2016). Tidal friction in the Earth-Moon system and Laplace planes: Darwin redux. *Icarus*, 266, 24–43. https://doi.org/10.1016/j.icarus.2015.10.024
- Schaeffer, N. (2013). Efficient spherical harmonic transforms aimed at pseudospectral numerical simulations. Geochemistry, Geophysics, Geosystems, 14, 751–758. https://doi.org/10.1002/ggge.20071
- Schaffer, J., Timmermann, R., Arndt, J. E., Kristensen, S. S., Mayer, C., Morlighem, M., & Steinhage, D. (2016). A global, high-resolution data set of ice sheet topography, cavity geometry, and ocean bathymetry. *Earth System Science Data*, 8, 543–557. https://doi.org/10.5194/ essd-8-543-2016
- Schindelegger, M., Green, J. A. M., Wilmes, S.-B., & Haigh, I. D. (2018). Can we model the effect of observed sea level rise on tides? *Journal of Geophysical Research: Oceans*, 123, 4593–4609. https://doi.org/10.1029/2018JC013959
- Schmitz, M. D., & Davydov, V. (2012). Quantitative radiometric and biostratigraphic calibration of the Pennsylvanian—Early Permian (Cisuralian) time scale and pan-Euramerican chronostratigraphic correlation. *The Geological Society of America Bulletin*, 124, 549–577. https://doi.org/10.1130/B30385.1
- Schubert, G., & Sandwell, D. (1989). Crustal volumes of the continents and of oceanic and continental submarine plateaus. *Earth and Planetary Science Letters*, 92, 234–246. https://doi.org/10.1016/0012-821x(89)90049-6

DAHER ET AL. 38 of 39



- Scotese, C. R., & Golonka, J. (1992). Paleogeographic atlas: PALEOMAP progress report. Progress report 20-0692 (p. 34). Department of Geology, University of Texas at Arlington.
- Seager, S. (2013). Exoplanet habitability. Science, 340, 577-582. https://doi.org/10.1126/science.1232226
- Skiba, A. W., Zeng, L., Arbic, B. K., Müller, M., & Godwin, W. J. (2013). On the resonance and shelf/open-ocean coupling of the global diurnal tides. *Journal of Physical Oceanography*, 43, 1301–1324. https://doi.org/10.1175/jpo-d-12-054.1
- Sonett, C. P., & Chan, M. A. (1998). Neoproterozoic Earth-Moon dynamics: Rework of the 900 Ma Big Cottonwood Canyon tidal laminae. Geophysical Research Letters, 25, 539–542. https://doi.org/10.1029/98GL00048
- Stein, C. A., & Stein, S. (1992). A model for the global variation in oceanic depth and heat flow with lithospheric age. *Nature*, 359, 123–129. https://doi.org/10.1038/359123a0
- Stepanov, V. N., & Hughes, C. W. (2004). Parameterization of ocean self-attraction and loading in numerical models of the ocean circulation. Journal of Geophysical Research, 109, C03037. https://doi.org/10.1029/2003JC002034
- Taylor, G. I. (1919). Tidal friction in the Irish Sea. Philosophical Transactions of the Royal Society of London, A220, 1–93. https://doi.org/10.1098/rspa.1919.0059
- Tian, Z., & Wisdom, J. (2020). Vertical angular momentum constraint on lunar formation and orbital history. Proceedings of the National Academy of Sciences of the United States of America, 117, 15460–15464. https://doi.org/10.1073/pnas.2003496117
- Tikoo, S. M., Weiss, B. P., Shuster, D. L., Suavet, C., Wang, H., & Grove, T. L. (2017). A two-billion-year history for the lunar dynamo. *Science Advances*, 3, e1700207. https://doi.org/10.1126/sciadv.1700207
- Touma, J., & Wisdom, J. (1994). Evolution of the Earth-Moon system. The Astronomical Journal, 108, 1943–1961. https://doi.org/10.1086/117209
 Turbet, M., Bolmont, E., Leconte, J., Forget, F., Selsis, F., Tobie, G., et al. (2018). Modeling climate diversity, tidal dynamics and the fate of volatiles on TRAPPIST-1 planets. Astronomy and Astrophysics, 612, A68. https://doi.org/10.1051/0004-6361/201731620
- Tyler, R. H. (2021). On the tidal history and future of the Earth-Moon orbital system. *The Planetary Science Journal*, 2, 70. https://doi.org/10.3847/PSJ/abe53f
- Vinogradova, N. T., Ponte, R. M., Quinn, K. J., Tamisiea, M. E., Campin, J.-M., & Davis, J. L. (2015). Dynamic adjustment of the ocean circulation to self-attraction and loading effects. *Journal of Physical Oceanography*, 45, 678–689. https://doi.org/10.1175/JPO-D-14-0150.1
- Wahr, J. M. (1981). Body tides on an elliptical, rotating, elastic and oceanless Earth. Geophysical Journal of the Royal Astronomical Society, 64, 677–703. https://doi.org/10.1111/j.1365-246x.1981.tb02690.x
- Wahr, J. M., & Sasao, T. (1981). A diurnal resonance in the ocean tide and in the Earth's load response due to the resonant free "core nutation". Geophysical Journal of the Royal Astronomical Society, 64, 747–765. https://doi.org/10.1111/j.1365-246x.1981.tb02693.x
- Walker, J. C. G., & Zahnle, K. J. (1986). Lunar nodal tide and distance to the Moon during the Precambrian. *Nature*, 320, 600–602. https://doi.org/10.1038/320600a0
- Waltham, D. (2015). Milankovitch period uncertainties and their impact on cyclostratigraphy. *Journal of Sedimentary Research*, 85, 990–998. https://doi.org/10.2110/jsr.2015.66
- Wang, H., Xiang, L., Jia, L., Jiang, L., Wang, Z., Hu, B., & Gao, P. (2012). Load Love numbers and Green's functions for elastic Earth models PREM, iasp91, ak135, and modified models with refined crustal structure from Crust 2.0. Computational Geosciences, 49, 190–199. https://doi.org/10.1016/j.cageo.2012.06.022
- Ward, W. R. (1975). Past orientation of the lunar spin axis. Science, 189, 377-379. https://doi.org/10.1126/science.189.4200.377
- Way, M. J., Del Genio, A. D., Kiang, N. Y., Sohl, L. E., Grinspoon, D. H., Aleinov, I., et al. (2016). Was Venus the first habitable world of our solar system? Geophysical Research Letters, 43, 8376–8383. https://doi.org/10.1002/2016GL069790
- Webb, D. J. (1976). A model of continental-shelf resonances. In *Deep sea research and oceanographic abstracts* (Vol. 23, pp. 1–15). https://doi.org/10.1016/0011-7471(76)90804-4
- Webb, D. J. (1982). Tides and the evolution of the Earth-Moon system. *Geophysical Journal International*, 70, 261–271. https://doi.org/10.1111/j.1365-246x.1982.tb06404.x
- Williams, G. E. (1989). Late Precambrian tidal rhythmites in South Australia and the history of the Earth's rotation. *Journal of the Geological Society*, 146, 97–111. https://doi.org/10.1144/gsjgs.146.1.0097
- Williams, G. E. (1990). Tidal rhythmites: Key to the history of the Earth's rotation and the lunar orbit. *Journal of Physics of the Earth*, 38, 475–491. https://doi.org/10.4294/jpe1952.38.475
- Williams, G. E. (2000). Geological constraints on the Precambrian history of Earth's rotation and the Moon's orbit. *Reviews of Geophysics*, 38, 37–59. https://doi.org/10.1029/1999rg900016
- Williams, J. G., & Boggs, D. H. (2015). Tides on the Moon: Theory and determination of dissipation. *Journal of Geophysical Research: Planets*, 120, 689–724. https://doi.org/10.1002/2014JE004755
- Williams, J. G., & Boggs, D. H. (2016). Secular tidal changes in lunar orbit and Earth rotation. Celestial Mechanics and Dynamical Astronomy, 126, 89–129. https://doi.org/10.1007/s10569-016-9702-3
- Williams, J. G., Boggs, D. H., Park, R. S., & Folkner, W. M. (2021). DE440 lunar orbit, physical librations, and surface coordinates. JPL IOM.
 Williams, J. G., Boggs, D. H., Yoder, C. F., Ratcliff, J. T., & Dickey, J. O. (2001). Lunar rotational dissipation in solid body and molten core.
 Journal of Geophysical Research, 106, 27933–27968. https://doi.org/10.1029/2000JE001396
- Williams, J. G., Konopliv, A. S., Boggs, D. H., Park, R. S., Yuan, D.-N., Lemoine, F. G., et al. (2014). Lunar interior properties from the GRAIL mission. *Journal of Geophysical Research: Planets*, 119, 1546–1578. https://doi.org/10.1002/2013JE004559
- Williams, J. G., Sinclair, W. S., & Yoder, C. F. (1978). Tidal acceleration of the Moon. Geophysical Research Letters, 5, 943–946. https://doi.org/10.1029/GL005i011p00943
- Wilson, J. T. (1966). Did the Atlantic close and then re-open? *Nature*, 211, 676-681. https://doi.org/10.1038/211676a0
- Winn, J. N., & Fabrycky, D. C. (2015). The occurrence and architecture of exoplanetary systems. *Annual Review of Astronomy and Astrophysics*, 53, 409–447. https://doi.org/10.1146/annurev-astro-082214-122246
- Wunsch, C. (1972). Bermuda sea level in relation to tides, weather, and baroclinic fluctuations. Reviews of Geophysics, 10, 1–49. https://doi.org/10.1029/rg010i001p00001
- Yang, J., Boué, G., Fabrycky, D. C., & Abbot, D. S. (2014). Strong dependence of the inner edge of the habitable zone on planetary rotation rate. The Astrophysical Journal Letters, 787, L2. https://doi.org/10.1088/2041-8205/787/1/L2
- Zaffos, A., Finnegan, S., & Peters, S. E. (2017). Plate tectonic regulation of global marine animal diversity. Proceedings of the National Academy of Sciences of the United States of America, 114(22), 5653–5658. https://doi.org/10.1073/pnas.1702297114
- Zahnle, K., & Walker, J. C. G. (1987). A constant daylength during the Precambrian Era? *Precambrian Research*, 37, 95–105. https://doi.org/10.1016/0301-9268(87)90073-8
- Zhang, S., Wang, E. U., Hammarlund, X., Wang, H., Costa, M. M., Bjerrum, C. J., et al. (2015). Orbital forcing of climate 1.4 billion years ago. Proceedings of the National Academy of the United States of America, 112, E1406–E1413. https://doi.org/10.1073/pnas.1502239112

DAHER ET AL. 39 of 39