## UC Merced

Biogeographia - The Journal of Integrative Biogeography

#### Title

Areas of endemism conservation hot spots of Paraguay: A study using a multiscale and diverse taxa approach

Permalink

https://escholarship.org/uc/item/3h91w7h0

Journal

Biogeographia — The Journal of Integrative Biogeography, 38(2)

ISSN

1594-7629

Authors

Avila-Torres, Ruben Ignacio D'Elia, Guillermo Vogt, Christian <u>et al.</u>

Publication Date

2023

DOI 10.21426/B638259055

Copyright Information

Copyright 2023 by the author(s). This work is made available under the terms of a Creative Commons Attribution License, available at <u>https://creativecommons.org/licenses/by/4.0/</u>

 $Peer\ reviewed$ 

Biogeographia – The Journal of Integrative Biogeography 2023, 38 (2): a030 https://doi.org/10.21426/B638259055

# Areas of endemism conservation hot spots of Paraguay: A study using a multiscale and diverse taxa approach

### RUBEN IGNACIO AVILA-TORRES<sup>1,\*</sup>, GUILLERMO D'ELIA<sup>2</sup>, CHRISTIAN VOGT<sup>1</sup>, BOLIVAR GARCETE-BARRETT<sup>1,3</sup>, SARA ESCOBAR<sup>1</sup>, GABRIELA MALDONADO<sup>1</sup>

<sup>1</sup> Universidad Nacional de Asunción, Facultad de Ciencias Exactas y Naturales, Departamento de Biología, Campus UNA, San Lorenzo, Paraguay

<sup>2</sup> Instituto de Ciencias Ambientales y Evolutivas, Facultad de Ciencias, Universidad Austral de Chile, Valdivia, Chile

<sup>3</sup> Museo Nacional de Historia Natural del Paraguay, Ministerio del Ambiente y Desarrollo Sustentable, Paraguay

\* email corresponding author: riavilat@facen.una.py

Keywords: analysis of endemicity, areas of endemism, biodiversity, biogeography, ecoregions, Paraguay.

#### SUMMARY

Areas of endemism are the basic units for the analysis of historical biogeography, in addition to representing areas of conservation importance. An area of endemism is understood to be the congruence of the distribution areas of two or more species, which are considered primary biogeographic homologies resulting from a presumed common biogeographic history of the taxa that are shared by these areas. The objective of this work was to establish biogeographic patterns in Paraguay through the analysis and identification of areas of endemism. The analyses are based on a matrix composed of 8,117 records of 300 species, including 100 species of Plantae, 50 species of Insecta, 50 species of Amphibia, 50 species of Reptilia, and 50 species of Aves. The analyses performed included an endemicity analysis with cells of 0.3, 0.4, and 0.5 degrees of latitude and longitude. Using the endemicity analysis method, 129 areas of endemism were identified, which were summarized in 13 consensus areas, 2 in the Chaco and 11 in the Eastern Region. By comparing the areas of endemism found, we can identify and propose three hot spot priority areas for conservation based on the endemic richness of the biota.

#### **INTRODUCTION**

Knowledge of the geographic distribution of organisms is relevant in various fields of research such as biogeography and conservation. Historical biogeography is used to understand the distribution patterns of taxa in space and time (Morrone 2012).

The concept of area of endemism has been extensively discussed (Anderson 1994, Mendoza-Fernández et al. 2014, Apodaca and Crisci 2018). An endemic taxon is a species or supraspecific taxa, that occupies exclusively, in natural way, a spatially delimited area, therefore, every taxon is endemic within the limits of its natural distribution (Morrone 2008). Meanwhile, an area of endemism is a region where the ranges of two or more species overlap for non-random reasons related to historical and ecological factors (Platnick 1991, Noguera-Urbano and Escalante 2015). Therefore, the limits of the endemism areas are generally diffuse (Noguera-Urbano 2016, Apodaca and Crisci 2018). Endemism areas are considered primary biogeographic homologies, as they have a common biogeographic history among the taxa that share these areas (Noguera-Urbano and Escalante 2015, Sánchez et al. 2019). In turn, such a common history is assumed to explain the clustering of areas based on the shared taxa (Löwenberg-Neto and Carvalho 2004, Morrone 2012). Therefore, areas of endemism are basic units in biogeographic studies that are useful for studying conservation (Escalante 2015, Oliveira et al. 2015).

Martínez-Hernández et al. (2015) argued that the definition of areas of endemism is crucial for identifying and prioritizing areas in terms of biodiversity conservation. Likewise, applying biogeographic principles and methods is desirable for prioritizing and choosing an area representativeness to evaluate its and effectiveness in terms of conservation (Giraudo Arzamendia 2018). As such. and the conservation of species' geographic ranges and identifying areas of endemism are essential not only for historical biogeography studies but also for the application of public policies that help establish criteria for determining and choosing protected wild areas (Mendoza-Fernández et al. 2014).

Moreover, despite the presence of several continental and global scale schemes (e.g., Holdridge 1947, Cabrera and Willink 1973, Udvardy 1975, Huek 1978, Dinerstein et al. 1995), the biogeography of Paraguay has been poorly studied; see Avila et al. (2018) for a review on the subject. The most recent study of biogeography in Paraguay was that conducted by Cabral et al. (2020). Paraguay is a Mediterranean republic located in the center of South America. Its name comes from the Paraguay River, which crosses the country from northeast to southwest and divides the country into two areas that have typically been used to divide the country into separate regions. These are the Eastern Region and the Western Region, also known as Chaco. Paraguay is typically further divided into five ecoregions, according to Dinerstein et al. (1995) (Figure 1).

Currently, most public policies for conservation and habitat development in Paraguay use the ecoregion regionalization scheme presented by Acevedo et al. (1990), Dinerstein et al. (1995), and Mereles et al. (2013). Some of these proposals were developed at a continental scale for only a fraction of Paraguay or are based on limited sets of taxa and without an explicit methodology. A proposal that integrates a broad group of taxa and applies well-defined methods is much needed to establish a more robust zonation. The objective of this study is to identify conservation hot spots by detecting areas of endemism.

#### MATERIALS AND METHODS

The study area was the entire territory of Paraguay (Figure 1). For the identification of areas of endemism, we performed analyses on a data set matrix composed of 8,117 records of 300 species comprising 100 species of Plantae, 50 species of Insecta, 50 species of Amphibia, 50 species of Reptilia, and 50 species of Aves, which were analyzed together. Datasets are freely accessible at https://www.researchga te.net/publication/328074919\_Lista\_sppxlsx.

The following criteria were established for selecting species: Any species whose range of distribution exceeded 75% of the territory was excluded. This criterion was used following the protocol established by Morrone (2012) that established that the distribution areas of analyzed species should be relatively minor in relation to the area under study. The primary data sources were as follows:

For plants, the database of the National Forest Inventory of Paraguay, the Arecaceae dataset used in Gauto (2015), the main scientific collections on the flora of Paraguay held at the Conservatoire et Jardin Botaniques de la Ville de Genève accessed from https://www.villege.ch/cjb/fdp/publications/familias\_publicadas. html, and the Missouri Botanical Garden database of the flora of Paraguay found at http://www.tropicos.org/ were used.

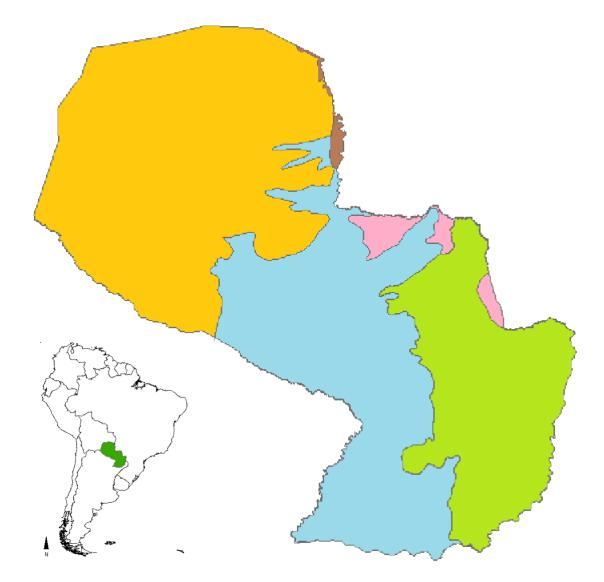


Figure 1. Paraguayan ecoregions (Dinerstein et al. 1995). Green: Alto Parana Atlantic Forest. Light Blue: Humid Chaco. Pink: Cerrado. Orange: Dry Chaco. Brown: Pantanal.

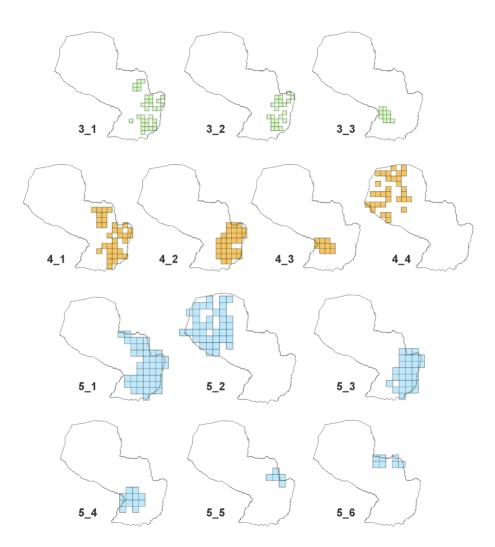


Figure 2. Areas of consensus: Grid size of 0.3° x 0.3°: 3\_1, 3\_2, 3\_3. Grid size of 0.4° x 0.4°: 4\_1, 4\_2, 4\_3, 4\_4. Grid size of 0.5° x 0.5°: 5\_1, 5\_2, 5\_3, 5\_4, 5\_5, 5\_6.

For insects, the Hymenoptera dataset of Garcete-Barrett (2014) was used.

For amphibians, the data set of Weiler et al. (2013) was used.

For reptiles, the dataset from Cacciali et al. (2016) and Cacciali and Ubilla (2016) was used.

For birds, we used an authoritative dataset provided by the Cornell Lab of Ornithology from Paraguay records (Cornell Lab of Ornithology 2017).

We used the endemicity analysis proposed by Szumik et al. (2002) and optimized by Szumik and Goloboff (2004) to search for and identify areas of endemism. The analysis was run with NDM/VNDM (Goloboff, 2004) software ver. 3.1.

The endemicity analysis required a grid of cells of the territory to be analyzed, for which three grid sizes (0.3 by 0.3 degrees, 0.4 by 0.4 degrees, and 0.5 by 0.5 degrees of latitude and longitude) were used; in this way, the effect caused by this variable was analyzed, enabling us to observe the stability of the areas of endemism identified at different spatial scales. All areas rescued at a single grid size were discarded.

The optimization criterion used to determine areas of endemism using

NDM/VNDM can result in a large number of candidate areas of endemism, especially when the data set is ambiguous, thus requiring a consensus technique to summarize the results. We used the flexible consensus criterion offered by the software, by which an individual endemism area was included in the consensus as long as it shared a minimum percentage of 30% endemic species with any other endemism area (Aagesen et al. 2013).

#### **RESULTS AND DISCUSSION**

In total, 129 areas of endemism were obtained, summarized in 13 consensus areas. For a better understanding, the consensus areas found with a cell size of  $0.3^{\circ}$  were given the acronym "A3\_n," those with a cell size of  $0.4^{\circ}$  were labeled "A4\_n," and those with a cell size of  $0.5^{\circ}$  were labeled "A5\_n," where n is the consensus area number (Figure 2).

# Areas of endemism, multiscale analysis at different grid sizes

A biogeographic analysis based on areas of endemism under Platnick's (1991) concept seeks to explore to what extent different taxonomic groups can coexist in these areas, as generally, one or several factors, either historical or ecological, affect the distribution of taxa. All repetitive patterns that are not the result of sampling artifacts are the result of some common factor (Szumik et al. 2012).

The multiscale analysis was performed by comparing the areas of endemism found at different scales, as studying different grid sizes can influence the recognition of biogeographic shape. Thus, areas of endemism are better supported when identified at more than one grid size (Cabral et al. 2020). The results show some of the areas we identified at two or all three study scales, regardless of grid size.

In this framework, a group of sympatric areas found in two different grid sizes  $(0.4^{\circ} \text{ and } 0.5^{\circ})$  corresponding to consensus areas A4\_4

and A5\_2 (Figure 3A), consistent with the Dry Chaco ecoregion, supported by 12 endemic species for A5\_2, including three species from the solution of consensus area A4\_4 (Table 1).

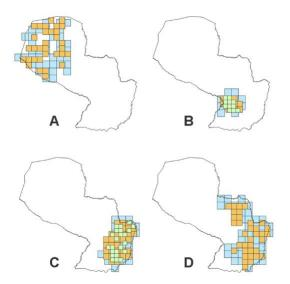


Figure 3. A. Overlapping of consensus areas: 4\_4 (orange) and 5\_2 (light blue). B. Overlapping of consensus areas: 3\_3 (green), 4\_3 (orange) and 5\_4 (light blue). C. Overlapping of consensus areas: 3\_2 (green), 4\_2 (orange), 5\_3 (light blue). D. Overlapping of consensus areas: 4\_1 (orange), 5\_1, 5\_5 and 5\_6 (light blue).

Dinerstein et al. (1995) identified three ecoregions in western Paraguay: The Humid Chaco, which surpasses the boundaries of the Paraguay River and enters the Eastern Region; the Dry Chaco and a narrow margin running parallel to the Paraguay River; and the Pantanal ecoregion in Eastern Chaco (Figure 1). In this study, only the Chaco Seco showed areas of endemism, making it an important area for conservation policies in this sense. Most of the protected wild areas are located north of this region, sustaining a good system of protected areas that continues with the system of protected wild areas in southern Bolivia.

The remaining areas of endemism are found to the east of the Paraguay River plateau forming three groups of sympatric areas in each grid size (Figures 3B, 3C, and 3D), making all these areas of endemism well supported. One of these areas coincides with the Asunción Rift (Figure 3B), through which the Cordillera de Los Altos and associated valleys run and in which Lake Ypacarai is located. This area, which corresponds to the center of the country, is the most inhabited area in Paraguay and, therefore, has been heavily impacted by humans. There are also no consolidated protected wildlife areas in this zone, which makes it a high priority for biodiversity conservation. The endemic area is supported by all six species, all of which were found in A5\_4, while five were found in A4\_3, and four were found in A3\_3 (Table 1).

The other two areas are not only sympatric at different grid sizes but are also partially sympatric within the same grid size one of them (corresponding to solution D5 1 of Figure 2) covers all other consensus areas at all three study scales. Szumik et al. (2019) argued that the idea that endemism areas cannot be sympatric stems from the belief that they are only produced by vicariant events. However, because spatial patterns are caused by historical and/or ecological factors, when a certain region is affected by a causal factor, some species may be modified in their distribution ranges, while others are not (or they are affected in different ways). Thus, the distribution pattern of each is modified, which explains why areas of endemism may overlap. This is a real and natural phenomenon, Noguera-Urbano and Escalante (2015) called these areas of overlap "unions" or "transitions" obtaining patterns with multiple or diffuse boundaries. This is consistent with the concept of biogeographic transition zones, which are defined as geographical areas of overlap with a gradient of substitution and partial segregation between biotic components (Ferro and Morrone 2014). In ecological terms, transition zones are equivalent to ecotones or ecotonal zones (Acha et al. 2015), where ecological interactions and historical relationships of biota are shared with the zone (Brown et al. 1996, Noguera-Urbano and Escalante 2015, Yackulic and Ginsberg 2016).

These overlapping endemic areas are consistent with the hypothesis of Mereles et al. (2013), who observed that the Eastern Region is a phytogeographic zone influenced by different plant formations originating in Brazil and Argentina, making the region a large ecotonal zone. Similarly, Spichiger et al. (2006) considered the entire phytogeographic region corresponding to the flooded valley of the Paraguay River as ecotonal zones, thus making this area transitional. Prado. Darién E: Gibbs (1993) and Oakley and Prado (2011), who studied the Neotropical Seasonal Dry Forest Domain, concluded that this area's flora extends along the left bank of the Paraguay River and part of the Upper Paraná from Mato Grosso do Sul in Brazil. This flora is particularly distinctive of the Cerrado but also has an important presence in the Humid Chaco and in the hills that run north-south through the center of the Eastern Region, providing further evidence of the ecotonal and transitional character of eastern Paraguay.

In this context, C3\_2, C4\_2, and C5\_3 (Figure 3C) are sympatric and share 8 species (Table 1), and the other sympatric group, D3\_1, D4\_1, and D5\_1 (Figure 3D), shares 15 species (Table 1).

Morrone (2014) argues that the origins or causes of areas of endemism result from barriers that arise due to historical or ecological factors. These barriers lead to the isolation of specific biotas over time. Consequently, when two or more species share congruent distribution areas, even if they are not phylogenetically related, it can indicate common factors that shape speciation and the distribution of different groups. This agreement in distribution delineates areas of endemism (Szumik et al. 2012, Noguera-Urbano and Escalante 2015, Noguera-Urbano 2016). Recognizing the importance of conserving these areas becomes paramount, as and irreplaceable they represent unique reservoirs of biodiversity.

Table 1. Species found at consensus areas.

Species	$A4_{-}4$	A5_2	$B3_{-3}$	$B4_{-}3$	$B5_4$	$C3_2$	$C4_2$	C5_3	$D3_{-1}$	$D4_{-1}$	$D5_{-1}$	Taxon
Acacia praecox	Х	Х										Plant
Shinopsis lorentzii	Х	Х										Plant
Aspidosperma quebracho-blanco	Х	Х										Plant
Buddleja tubiflora			Х	Х	Х							Plant
Vernonia brasiliana			Х	Х	Х							Plant
Veronia chamaedrys				Х	Х							Plant
Melabophriniscus paraguayensis			Х	Х	Х							Amphibian
Tropidurus guarani			Х	Х	Х							Reptile
Inga laurina							Х	Х				Plant
Alchornea triplinervia							Х	Х				Plant
Cupania vernalis						Х	Х	Х				Plant
Allophylus edulis						Х	Х	Х				Plant
Guarea kunthiana						Х	Х	Х				Plant
Bastardipsis densiflora							Х	Х				Plant
Cabralea canjerana						Х	Х	Х				Plant
Piculus aurulentus							Х	Х				Bird
Eugenia uniflora										Х	Х	Plant
Nectandra megapotamica										Х	Х	Plant
Sorocea bonplandii									Х	Х	Х	Plant
Plinia rivularis									Х	Х	Х	Plant
Helietta apiculata									Х	Х	Х	Plant
Chrysophyllum gonocarpum										Х	Х	Plant
Lochocarpus campestris									Х	Х	Х	Plant
Diatenopteryx sorbifolia									Х	Х	Х	Plant
Machaerium paraguariensis									Х	Х	Х	Plant
Cordia trichotoma										Х	Х	Plant
Campomanesia xanthocarpa									Х	Х	Х	Plant
Cordia ecalyculata									Х	Х	Х	Plant
Trichilia catigua										Х	Х	Plant
Banara arguta										Х	Х	Plant
Maclura tinctoria										Х	Х	Plant

#### CONCLUSIONS

We found 129 areas of endemism, summarized in 13 consensus areas. Three areas in a multiscale analysis formed three sympatric endemism area solutions. Among them was the group of consensus areas located in the center of the country, where the Cordillera de los Altos hills range is located. This area was identified as a priority hot spot for conservation purposes, mainly because there are no protected wild areas of adequate size or conservation management. This is also the region where the highest percentage of Paraguay's population lives.

Two other groups of endemism areas were identified. Almost half of the surface of the one in the dry Chaco ecoregion (in the north and northwest of the country) is protected wild areas. The other one, which is located in the Eastern Region of Paraguay, is where most of Paraguay's intensive agriculture is located, although there are areas of different sizes in some categories of protection. In this context, this work provides valuable information for the prioritization of biological corridors between these protected areas in areas of high endemism.

We hope this study will be useful for better planning efforts to collect wild species and provide better prioritization policies for protected wilderness areas and legal reserves in productive areas of Paraguay.

#### ACKNOWLEDGMENTS

Special thanks to Jake Magnum for proofreading the manuscript and thoroughly reviewing this document for English language, grammar, punctuation, spelling, general style, and readability. This work was supported by the National Council of Science and Technology -CONACYT, for co-financing with resources from the Fund for Excellence in Education and Research - FEEI, project PINV 15-751 "Biogeographic Analysis of Paraguay".

#### REFERENCES

- Aagesen, L., Szumik, C. & Goloboff, P. (2013) Consensus in the search for areas of endemism. Journal of Biogeography 40, 2011–2016. DOI: 10.1111/jbi.12172
- Acevedo, C., Fox, J., Gauto, R., Granizo, T., Keel,
  S., Pinazzo, J., Spinzi, L., Sosa, W. & Vera, V.
  (1990) Áreas prioritarias para la conservación en la Región Oriental del Paraguay.
  CDC/DPNVS/SSRNMA/MAG, Asunción.
- Acha, E.M., Piola, A., Iribarne, O. & Mianzan, H. (2015) Comparisons of Fronts with Terrestrial Boundaries and the "Ecotone" Concept. In: Ecological Processes at Marine Fronts. SpringerBriefs in Environmental Science., pp. 47–51, Springer Briefs in Environmental Science. DOI: 10.1007/978-3-319-15479-4\_6
- Anderson, S. (1994) Area and endemism. The Quarterly Review of Biology 69, 451–471.
- Apodaca, M.J. & Crisci, J. V (2018) Dragging into the open: The polythetic nature of areas of endemism. Systematics and Biodiversity 16, 522–526. DOI: 10.1080/14772000.2018.1457 101
- Avila, I., D'Elia, G., Vogt, C. & Garcete-Barrett, B.
  (2018) Análisis crítico de la biogeografía del Paraguay. Reportes Científicos de la FACEN 9, 42–50. DOI: 10.18004/rcfacen.2018.9.1.42
- Brown, J.H., Stevens, G.C. & Kaufman, D.M. (1996)
  The geographic range: size, shape, and internal structure. Annual Review of Ecology and Systematics 27, 597–623. DOI: 10.114
  6/annurev.ecolsys.27.1.597
- Cabral, H., Casagranda, M.D., Brusquetti, F., Netto, F., Ferreira, V. & Lavilla, E. (2020) Multiscale endemism analysis for amphibians of Paraguay. Herpetological Journal 30, 35–46. DOI: 10.33256/hj30.1.3546
- Cabrera, A. & Willink, A. (1973) Biogeografía de América Latina. Monografía 13. Serie de Biología. Secretaría General de la Organización de los Estados Americanos, Washington D.C.
- Cacciali, P., Scott, N.J., Luz, A., Ortíz, A., Fitzgerald, L.A. & Smith, P. (2016) The Reptiles of Paraguay: Literature, Distribution, and an Annotated Taxonomic Checklist. Special

Publication of the Museum of Southwestern Biology, 1–373.

- Cacciali, P. & Ubilla, M. (2016) Distribución de reptiles en Paraguay: un aporte al conocimiento de su biogeografía. Boletin del Museo Nacional de Historia Natural del Paraguay 20, 5–30.
- Cornell Lab of Ornithology (2017) eBird Basic Dataset Version: EBD\_relNov-2017.
- Dinerstein, E., Olson, D.M., Graham, D.J., Webster,
  A.L., Primm, S.A., Bookbinder, M.P. & Ledec,
  G. (1995) Una evaluación del estado de conservación de las ecoregiones terrestres de América Latina y el Caribe. WWF World Bank, Washington D.C.
- Escalante, T. (2015) Parsimony analysis of endemicity and analysis of endemicity: A fair comparison. Systematics and Biodiversity 15, 391–398. DOI: 10.1080/14772000.2015.104 6966
- Ferro, I. & Morrone, J. (2014) Biogeographical transition zones: a search for conceptual synthesis. Biological Journal of the Linnean Society 113, 1–12. DOI: 10.1111/bij.12333
- Garcete-Barrett, B.R. (2014) A filogenia dos Odynerini (Hymenoptera: Vespidae: Eumeninae) da região Neotropical. (Doctoral dissertation, Thesis. Universidade Federal do Paraná: 1–148).
- Gauto, I. (2015) Palmeras del Paraguay: Guía de Identificación. Itaipu Binacional, Paraguay Biodiversidad.
- Giraudo, A.R. & Arzamendia, V. (2018) Descriptive bioregionalisation and conservation biogeography: What is the true bioregional representativeness of protected areas? Australian Systematic Botany 30, 403–413. DOI: 10.1071/SB16056
- Goloboff, P. (2004). NDM VNDM. Programs for identification of areas of endemism. Program and documentation.
- Holdridge, L. (1947) Determination of World Plant Formations from Simple Climatic Data. Science 105, 367–368. DOI: 10.1126/science.105.27 27.367
- Huek, K. (1978) Los bosques de Sudamérica: ecología, composición e importancia

económica. Sociedad Alemana de Cooperación Técnica GTZ.

- Löwenberg-Neto, P. & Carvalho, C.J. (2004) Análise Parcimoniosa de Endemicidade (PAE) na delimitação de áreas de endemismos: inferências para conservação de biodiversidade da região sul do Brasil. Natureza e Conservação 2, 58–65.
- Martínez-Hernández, F., Mendoza-Fernández, A.J., Pérez-García, F.J., Martínez-Nieto, M.I., Garrido-Becerra, J.A., Salmerón-Sánchez, E., Merlo, M.E., Gil, C. & Mota, J.F. (2015) Areas of endemism as a conservation criterion for Iberian gypsophilous flora: a multi-scale test using the NDM/VNDM program. Plant Biosystems 149, 483–493. DOI: 10.1080/1126 3504.2015.1040481
- Mendoza-Fernández, A.J., Pérez-García, F.J., Martínez-Hernández, F., Salmerón-Sánchez, E., Medina-Cazorla, J.M., Garrido-Becerra, J.A., Martínez-Nieto, M.I., Merlo, M.E. & Mota, J.F. (2014) Areas of endemism and threatened flora in a Mediterranean hotspot: Southern Spain. Journal for Nature Conservation, 35–44. DOI: 10.1016/j.jnc.2014.08.001
- Mereles, F., Cartes, J.L., Clay, R.P., Cacciali, P., Paradeda, C., Rodas, O. & Yanosky, A. (2013) Análisis cualitativo para las definición de las ecorregiones de Paraguay Occidental. Paraquaria Natural 6, 12–20.
- Morrone, J. (2008) Endemism. In: Encyclopedia of Ecology. (ed. by S.E. Jørgensen and B.D. Fath), pp. 1254–1259, Elsevier B.V.
- Morrone, J. (2012) Sistemática, biogeografía, evolución. Los patrones de la biodiversidad en tiempo-espacio. Universidad Nacional Autónoma de México Facultad de Ciencias., México, D. F.
- Morrone, J.J. (2014) Parsimony analysis of endemicity (PAE) revisited. Journal of Biogeography 41, 842–854. DOI: 10.111 1/jbi.12251
- Noguera-Urbano, E. (2016) Areas of endemism: travelling through space and the unexplored dimension dimension. Systematics and Biodiversity 14, 131–139. DOI: 10.1080/1477 2000.2015.1135196

- Noguera-Urbano, E.A. & Escalante, T. (2015) Áreas De Endemismo De Los Mamíferos (Mammalia) Neotropicales. Acta Biológica Colombiana 20, 47–65. DOI: 10.15446/abc.v20n3.46179
- Oakley, L.J. & Prado, D.E. (2011) El dominio de los Bosques Secos Estacionales Neotropicales y la presencia del Arco Pleistocénico en la República del Paraguay. 10, 55–75.
- Oliveira, U., Brescovit, A.D. & Santos, A.J. (2015) Delimiting areas of endemism through kernel interpolation. PLoS ONE 10, 1–19. DOI: 10.1371/journal.pone.0116673
- Platnick, N.I. (1991) On areas of endemism. Australian Systematic Botany 4, 11–12.
- Prado, Darién E; Gibbs, P. (1993) Patterns of species distributions in the dry seasonal forest of South America. Annals of the Missouri Botanical Garden 80, 902–927. DOI: 10.1086/331357
- Sánchez, I.E., García-Cruz, J., Espejo-Serna, A. & Lópezortega, G. (2019) Identification of areas of endemism in the Mexican cloud forests based on the distribution of endemic epiphytic bromeliads and orchids. Phytotaxa 397, 129– 145. DOI: 10.11646/phytotaxa.397.2.1
- Spichiger, R., Bise, B., Calenge, C. & Chatelain, C. (2006) Biogeography of the Forest of the Paraguay-Paraná Basin. In: Neotropical Savanas and Seasonally Dry Forest. Plant Diversity, Biogeography and Conservation. (ed. by R.T. Pennington, G.P. Lewis, and J.A. Ratter), pp. 193–211, CRC Press Taylor & Francis Group, Boca Raton
- Szumik, C. A., Cuezzo, F., Goloboff, P. A. & Chalup, A.E. (2002) An optimality criterion to determine areas of endemism. Systematic Biology 51, 806–816. DOI: 10.1080/10635150 290102483

- Szumik, C., Aagesen, L., Casagranda, D., et al. (2012) Detecting areas of endemism with a taxonomically diverse data set: plants, mammals, reptiles, amphibians, birds, and insects from Argentina. Cladistics 28, 317–329. DOI: 10.1111/j.1096-0031.2011.00385.x
- Szumik, C. & Goloboff, P. (2004) Areas of endemism: an improved optimality criterion. Systematic Biology 53, 968–977. DOI: 10.1080/10635150490888859
- Szumik, C., Pereyra, V. V. & Casagranda, M.D. (2019) Areas of endemism: to overlap or not to overlap, that is the question. Cladistics 35, 198– 229. DOI: 10.1111/cla.12343
- Udvardy, M. (1975) A classification of the biogeographical provinces of the world. IUCN Occasional Paper, International Union for Conservation of Nature and Natural Resources, 48-.
- Weiler, A., Nuñez, K., Airaldi, K., Lavilla, E., Peris,
  S. & Baldo, D. (2013) Anfibios del Paraguay.
  Facultad de Ciencias Exactas y Naturales, Universidad Nacional de Asunción – Universidad de Salamanca, San Lorenzo, Paraguay.
- Yackulic, C.B. & Ginsberg, J.R. (2016) The scaling of geographic ranges: implications for species distribution models. Landscape Ecology 31, 1195–1208. DOI: 10.1007/s10980-015-0333-y

Submitted: 29 September 2022 First decision: 15 December 2022 Accepted: 17 July 2023 Edited by Emiliano Mori