UCLA

Cotsen Institute of Archaeology Press

Title

Rock Art of East Mexico and Central America: An Annotated Bibliography

Permalink

https://escholarship.org/uc/item/68r4t3dg

ISBN

978-1-938770-25-8

Publication Date

1979

Data Availability


The data associated with this publication are within the manuscript.

Peer reviewed

Rock Art of East Mexico and Central America: An Annotated Bibliography

Second, Revised Edition

Matthias Strecker



MONOGRAPH X Institute of Archaeology University of California, Los Angeles

Rock Art of East Mexico and Central America: An Annotated Bibliography

Second, Revised Edition
Matthias Strecker

MONOGRAPH X
Institute of Archaeology
University of California, Los Angeles

Publication of this monograph was made posssible in part by the generous contributions of the Ahmanson Foundation and Franklin Murphy.

Illustration credits:

Cover and Figure 3: After Covarrubias, 1957: fig. 107.

Figure 1: After various sources.

Figure 2: After M. Strecker's original drawing.

Figure 4: After Ricketson, 1936: fig. 2b.

Figure 5: After Haberland's original drawing.

Figure 6: After Reyes Mazzoni, 1976b. Figure 7: After Bancroft, 1875: 37. Figure 8: After Meighan. n.d. Figure 9: After Holmes, 1888: fig. 5.

Second Edition: Design, Layout, Figures Redrawn by Brian D. Dillon.

> INSTITUTE OF ARCHAEOLOGY: Director: Giorgio Buccellati Publications: Ernestine Elster

Copyright: Regents of the University of California. First Edition: 1979, ISBN #0-917956-07-9 Second, Revised Edition: 1982, ISBN #0-917956-36-2

eBook ISBN: 978-1-938770-25-8

TABLE OF CONTENTS

PREFACE By Brian D. Dillon	١.														i
ACKNOWLEDGEMENTS	з.						•					•	•	٠.	vi
INTRODUCTION								•							1
PART I: BIBLIOGRA Tabasco and Chiap Peninsula of Yucat	as									•				<i>:</i>	7 9
Roo, Belize	•		•	•	•		•	•	•	•	•	•	•	•	11
Guatemala			•	•	•	•	•	•	•	•	•	•	•	•	13
El Salvador	•		•		٠	•	•	•	•	•	•	•	•	•	15
Honduras			•			•		•		•	•	•	•		17
Nicaragua				•	•		•	•	•		•	•	•		19
Costa Rica											•	•			21
Panama	•	•	•	•	•	•	•	•	•	•	•	•	•	•	23
PART II: BIBLIOGRA	APH	łΥ	ВУ	Α	UT	'HC	R		•						25
NOTES															81

PREFACE Brian D. Dillon

Matthias Strecker's Rock Art of East Mexico and Central America: An Annotated Bibliography originally appeared as a small edition in 1979 and quickly went out of print. Because of the volume of requests for additional copies and the influx of new or overlooked citations received since the first printing, production of a second, revised edition became necessary. More than half a hundred new references in Spanish, English, German and French have been incorporated into this new edition and help Strecker's work to maintain its position as the most comprehensive listing of rock art studies undertaken in Central America. Both editions have been published under the sponsorship of the Rock Art Archive of the Institute of Archaeology at the University of California, Los Angeles. The Rock Art Archive is the only permanent facility dedicated exclusively to rock art research currently in existence in the New World, and has since its inception provided a focus for the international community of rock art scholars through concentrating published and unpublished data and disseminating research results in published form. Circulation of this new edition of Strecker's Bibliography should facilitate new comparative work by rock art students in Central America and East Mexico, and it is to be hoped that as projects are completed and copies of the resulting reports are received the Archive's holdings in this area will continue to expand. As this occurs, periodic revisions and updates of the present volume should be produced.

The first printing was introduced by C.William Clewlow (1979) who set the relatively little-known subject of Central American rock art into a wider intellectual perspective through comparisons with North American examples, particularly those of California, the Great Basin, and Baja California. Clewlow also reviewed the extent of progress to date along three lines of investigation originally suggested by Meighan (1978) in application to Baja California, evaluating levels of success in the accuracy of recording, in dating the rock art of different regions, and in rock art interpretations. Clewlow concluded (1979: iv) that "Central American rock art studies are truly in their infancy, and yet they have already had substantial results. It is predicted and hoped that in the next few years a quantum leap will occur, both in our specific knowledge of Central American rock art itself, and in our understanding of the cultures and forces that produced it." While interest in the subject has not yet, unfortunately, expanded to "quantum leap" proportions, recognition of rock art as an independent and valid field of study within Central American archaeology as a whole has become general in the three years since Clewlow's comments appeared, and the increase in factual information on rock art throughout the region has been constant.

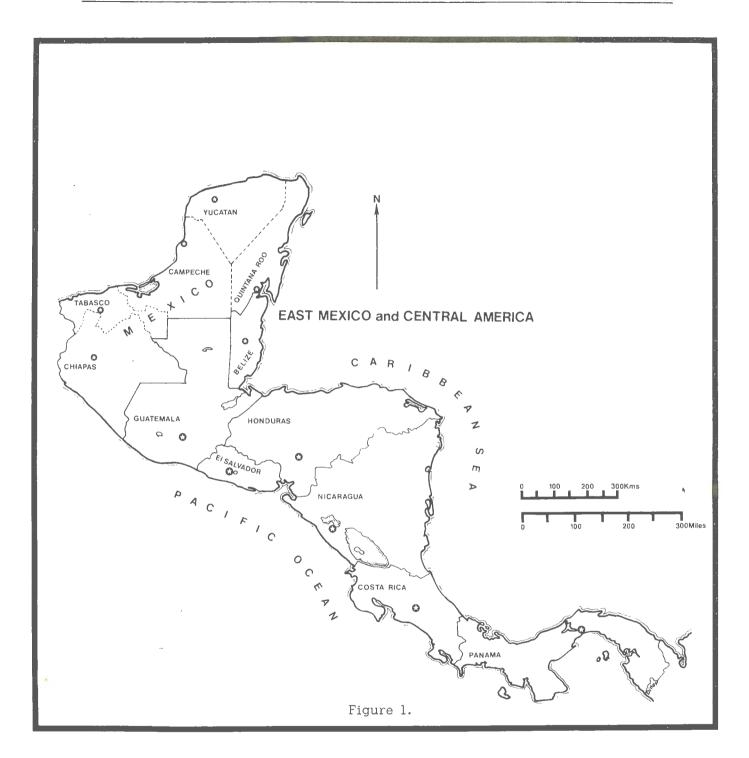
Strecker's introduction to the first edition, reprinted here largely unchanged, raises questions about the techniques of production and avenues of interpretation, then concludes with a stylistic summary of Lower Central American rock art based upon the earlier work of Stone (1948) and Krickeberg (1949). Partially because of the lack of discussion of rock art styles in Upper Central America and some need for clarification in usage, elsewhere I have attempted (Dillon, 1982) to define the rock art styles of Precolumbian Guatemala and to suggest a standardized descriptive

terminology which can be used throughout the New World in rock art contexts. Because Central America presents special problems to the rock art researcher not normally found in other more culturally unified areas, it may be useful here to reiterate some points of definition.

"Rock art" is a general term representing a specific kind of archaeological evidence, and this category incorporates only two subsets which can be differentiated from each other through distinctions in their technical means of manufacture: pictographs and petroglyphs. The technological distinction is best expressed as follows; petroglyphs are created through removal of some portion of the background surface while pictographs are created through additions to the background surface. What sets rock art in Central America apart from other forms of artistic expression is not so much the technology involved in its production nor the canons dictating its artistic content or style of execution, but the relative lack of attention to the background surface before the rock art is created. Rock art exclusively incorporates decorations on naturally created and non-portable surfaces; thus, rock art cannot be confused with monumental sculpture, portable art, architectural murals or frescoes and other media where at least minimal attention is directed towards improving or creating the surface destined for decoration.

If we are still struggling for a terminological consensus for rock art descriptive vocabulary, we are no less unified when dealing with the concept of "Central America." Throughout history, and probably prehistory also, it has been difficult to characterize Central America in geographical as well as cultural terms. The most basic contexts for the study of rock art in Central America are a knowledge of the physical geography as well as the cultural makeup of the area and here the student must choose from a variety of definitions. As a physiographic unit, Central America forms the link between the North and South American continents and is best defined as reaching from the Isthmus of Tehuantepec in Mexico on the north to the Darien division between Panama and Colombia on the south. In modern political terms, then, Central America includes the five southernmost states of Mexico and the seven Republics to the south and contains both the oldest and youngest nations in the New World. In cultural terms each country today is quite distinct from its neighbors and this pattern is surely reflective of the situation in Precolumbian times as well. Ancient cultural regionalism in Central America was fostered by localized linguistic, technological and artistic traditions, but this regionalism does not in any great way replicate the present political divisions. Above and beyond the high degree of regionalism in Precolumbian times is a more fundamental division that argues for the separation of Central America into two different macrocultural zones: Upper Central America (otherwise known as Southern Mesoamerica) was characterized by civilization with all of the features that the term connotes in the objective sense, while Lower Central America was not. If the goal of rock art studies in Central America should be to understand pictographs and petroglyphs within the context of the cultures that produced them, then this distinction is of importance because civilization is qualitatively and quantitatively different from other kinds of culture. In Central America the specific function and meaning of rock art between civilizations and simpler cultures can therefore be considered equally different.

Although scholars have not always agreed as to the geographical location of the southernmost limit of civilization in Precolumbian Central America, most would concur with Kirchhoff (1943) who places the southern frontier of Mesoamerica at the west end of the Gulf of Honduras on the Caribbean coast and through the Gulf of Nicoya on the Pacific (see figure 1). My own feeling is that Kirchhoff's extension of Mesoamerican civilization to include the Pacific coast of Nicaragua and Guanacaste Province in Costa Rica is perhaps too generous, and that while this decision might be



defended for the period immediately prior to the Spanish Conquest, it is probably incorrect for the long span of centuries leading up to this time. Few would deny that eastern Honduras, western Nicaragua and northwestern Costa Rica feature many Mesoamerican traits throughout their own prehistoric sequences, just as southern Costa Rica and Panama contain many elements more properly considered to be South American in origin, but if we consider the primary characteristic of true "Mesoamerican" status to be the development of civilization in situ, then perhaps a more realistic southern boundary for the culture area would run through western Honduras nearly due north from the Gulf of Fonseca at the Nicaraguan border.

"Civilization" can be defined either generally or specifically, but in any case did not develop in Central America beyond the new limit proposed above for Mesoamerica. The most general kind of definition of civilization would be that proposed by a number of scholars for both the Old World and the New: "culture with cities." Here, the parallel definition of "city" assumes great importance and should be determined on strictly quantitative grounds only as a last resort because examples of non-nucleated settlements with large populations or of "urban" settlements without concentrated urban facilities are known to exist ethnographically and could have existed archaeologically as well. Specific definitions since the time of Childe (1950) have tended to feature multiple criteria, although a single criterion such as the presence or absence of hieroglyphic writing has frequently been used to qualify or disqualify a culture for the status of a "civilization". Willey (1971) offers a set of criteria by which one might recognize the existence of an archaeological civilization in diachronic perspective as it develops from something simpler; these same criteria are useful in determining the geographical extent of civilization in Central America in synchronic terms as well. In somewhat modified form these criteria might be expressed as 1) monumental public architecture; 2) great art styles incorporating artistic representations in many media; 3) the development of practical sciences and means of recording (including but not limited to writing); 4) populations of relatively great size and density; 5) the differentiation of the population into social classes hierarchically ordered through differential access to practical or ideological skills or knowledge; 6) concentration of natural and human resources for public enterprises, and 7) extensive foreign trade. According to either the specific or the general definition offered above, Upper Central America featured civilization while Lower Central America did not. Is the difference between civilization and simpler culture important in the context of Central American rock art? I have previously argued (Dillon, 1982) that this distinction is crucial not only for the formal definition of rock art styles but also for any interpretations along chronological or intellectual lines.

In nonliterate societies such as those of Precolumbian Lower Central America where traditions of monumental sculpture or architecture in imperishable mediums never advanced very far, rock art becomes the only form of expression to which the status of "great art" might conceivably be ascribed (metallurgy and lapidary achievements notwithstanding). Here, a single medium constitutes the "style" of artistic expression most characteristic of the creating culture although individual elements may be shared with other media. In archaeological civilizations, conversely, rock art exists as only one medium among many that combine to make up what might be referred to as "national styles" and in Upper Central America these are familiar to us as the "Olmec", "Maya" and "Cotzumalhuapa" styles, for example. Specific iconographic elements, glyphs or postures within such "national styles" are shared between rock art and monumental sculpture, architectural decoration, murals, frescoes, portable stone and wood carvings, textiles, codices, and so forth, and the technical processes involved in creating pictographs and petroglyphs may also show up in the decoration of fine pottery or stela art as well.

Because of its contextual isolation in nonliterate cultures, much debate has flour-ished over the function or purpose that rock art was put to. Some suggest that the meanings behind the graphic expressions were not only understood by all members of the culture that created them, but that they were originally created for public consumption while others insist that rock art is the record of the most esoteric thoughts of a small and secretive portion of the population, and was sacrosanct to this group exclusively. Still other students suggest that rock art had little meaning to its creators and was more akin to "doodling" than to a permanent means of expressing information. The reason for this interpretive uncertainty is that in Lower Central America nowhere can complete functional understanding be achieved through the direct study of the art itself. The observer must corroborate what he perceives by making use of ethnographic, historic or even hypothetical analogy; since the selection and expression of such analogies is often as subjective as the original interpretive perception, the chances for accuracy in ascribing function are quite small.

While the same problems also exist in most cases in Upper Central America, interpretive pitfalls can be avoided in some circumstances because we are dealing with literate peoples and occasionally we may assess the meaning and purpose of rock art simply though the translation of one written language system into our own. Throughout Upper Central America systems of hieroglyphic writing were developed and incorporated into almost all forms of artistic expression, including rock art. When glyphic passages accompany rock art elements and these passages can be translated or at least understood, we may receive a measure of the ancient intellectual meaning of the rock art that is unobtainable in Lower Central America. While the interpretation of function and meaning in specific contexts is perhaps the most rewarding of rock art research directions at the present time, this should wait until a more basic task has been completed. Very few regional rock art styles in Central America have been adequately defined, and almost nowhere have the maximum geographical distributions of such styles been plotted. Likewise, the rock art of a given area is often studied without much reference to the cultural context that produced it and this activity almost automatically guarantees that any and all interpretations advanced about its meaning will be fanciful. Rock art should, then, be studied in combination with all other material aspects of the producing culture or civilization. The more we understand about the cultural context of the petroglyphs or pictographs, the more comparative material we have available for specific interpretations.

The special nature of Central America, both as a link between the two land masses of the Precolumbian New World and as a zone of transition between high civilizations and simple, nonliterate cultures, makes it one of the most productive locations the rock art researcher could select. Because rock art as an independent field of study is comparatively young, few entrenched theories founded upon incomplete evidence within the region exist to stifle innovative thinking or the development of untried avenues of research. Best of all, large areas of Central America yet remain to be explored for rock art, and a determined individual can still travel to many localities and become the world's leading authority (for better or for worse) on the rock art of a region, a province, and in some cases, even an entire country simply because he or she will be the first to discover and record it. As more and more scholars and students become aware of the opportunities in Central America, we can expect to see rock art studies proliferate and the land between the continents and between the seas take its rightful place in the forefront of rock art research locations.

Brian D. Dillon Rock Art Archive Institute of Archaeology UCLA May 9,1982

ACKNOWLEDGEMENTS

This bibliography could never have been compiled without the assistance of many colleagues. Campbell Grant commented on the preliminary version of the manuscript and gave valuable advice. I wish to thank, for many supplements, K. H. Mayer of Graz, and Wolfgang Haberland who kindly put his private library at my disposal.

Matthias Strecker

INTRODUCTION

"Little has been published, but when competent archaeologists can be enticed to set aside their spades long enough to ponder petroglyphs, we may expect a much better understanding of this interesting subject" (Julian H. Steward, 1937, "Petroglyphs of the United States," in: Annual Report of the Board of Regents of the Smithsonian Institution, for 1936. Washington 1937, pp. 405-425-p. 406). Since Steward wrote these lines about North American rock art 40 years ago, the situation in the USA has changed insofar as a great number of archaeological reports on rock art have been produced. A magnificent study comprising all known petroglyphs and rock painting styles of North America was published by Campbell Grant in 1967 (Campbell Grant, "Rock Art of the American Indian," New York: 1967). In 1974 an organization for North American rock art research was founded--later called ARARA--with an annual rock art symposium and a newsletter. "La Pintura." A similar organization (CRARA) exists in Canada. Recently, Klaus Wellman, president of ARARA, has written a comprehensive study of rock art of North America, (Wellmann, 1979).

In comparison to the USA and Canada, the rest of America has little to offer in recent rock art research. For the Caribbean area some efforts have been made by Ripley P. Bullen and other participants of the Fourth, Fifth, and Sixth International Congress for the Study of Pre-Columbian Cultures of the Lesser Antilles. Some interesting results have been published. For East Mexico and Central, America, however, Steward's remarks as quoted above still hold true. We only have a few recent publications and no one has yet attempted to coordinate rock art research in this area, although Chiapas and Yucatan are included in a comprehensive study of Mexican rock paintings by Claire Cera (Ms. 1977b). I hope that the annotated bibliography will be a first step to such a badly needed research program.

Although this is an attempt towards a complete bibliography, I must have omitted a lot of material which did not come to my attention. Besides, only a few entries contain remarks about the characteristics of the respective petroglyphs or rock paintings. In a revised version, it might be found useful to characterize all the available material according to a standard scheme--which would have to be devised in the first place. Obviously this would enlarge the bibliography immensely. At present I have only tried to give the exact location of the site and to state whether the item is a petroglyph or a rock painting.

In the beginning I had hoped to find enough material to be able to write a detailed study, not only of styles but also of the distribution of rock art throughout Central America. I soon realized that at present this aim can be achieved only by systematic field work, and

for a limited region, since the published material covers only a fragment of rock art in Central America. Moreover, in literature there are a great number of references to petroglyphs and rock paintings, but these do not go into detail. Often the authors do not even care to distinguish between "petroglyph" or "pictograph" so that the reader is left to guess whether the item in question is an engraving or a painting.

A discussion of terms for rock art can be found in Hno. Hildeberto María (1965: 14) and Campbell Grant (1967:12). To end all confusion Grant has suggested that "rock pecking, carving or any other method of breaking the surface of the rock" should be named petroglyph, whereas he favors the term rock painting over the formerly widely used pictograph (Campbell Grant, 1976, "The need for consistency in rock art terminology," in: American Indian Rock Art, Volume 2, Papers presented at the Second Annual Rock Art Symposium (K. Sutherland, ed.), El Paso. pp. 88-91). It seems sound to stick to these simple, unequivocal names though a different nomenclature was proposed by the Commission of Terminology of the Second International American Symposium of Rock Art (C. Hernández Reyes, ed., Apendice I, in: "III Simposio Internacional Americano de Arte Rupestre," México D. F. 1973). A necessary criterion for both petroglyph and rock painting is that the form of the rock has not been changed as a whole; thus an engraving on a stone column is not a petroglyph, nor is a boulder sculpture which would change the original overall outline of the boulder.

As a matter of fact, most of the publications listed in the bibliography do not come up to the standard of accurate scientific records. Apart from the question of denomination, most reports lack adequate drawings or photos; these ought to include a scale if the size is not stated otherwise, and the drawings of engravings on boulders should indicate the direction north. It is to be hoped that future investigations will follow scientific methods of recording (including tabulation) of rock art sites.

Another problem which has to be solved by archaeologists all over America is that of the protection of rock art sites. Petroglyphs, and more so, rock paintings, are by their very nature an easy target for vandalism. As more and more sites with rock art are discovered, it is evident that something must be done for their protection.

Rock Art Techniques

Hno. Hildeberto María (1965:17) states that it was a laborious procedure to make petroglyphs; this apparently holds true for most engravings. In all cases the designs had to be adapted to the natural form of the boulders, cave walls, etc. Sometimes advantage was taken of natural outcrops to create reliefs.

A number of different techniques are known for the making of East Mexican and Central American petroglyphs:

1. Pecked linear

a. Dots joined into a continuous line (cf. Hno. Hildeberto María 1965:17):
'marca puncteada...por medio de la cual identifica el experto las

- legitimidad de los trabajos indígenas"). This technique was also used for the making of petroglyphs in North America (Grant 1967:12).
- b. On the Finca Palmas, Chiapas (Weber and Strecker n.d.), as well as at the Peñol de Cerquin, Honduras (Lunardi 1948, Pl. XLV; Stone 1957, Fig. 82), designs occur which consist of a series of unconnected dots.
- 2. Pecked solid: continuous close pecking to cover large surfaces; e.g., in the cave of Espírito Santo, El Salvador, the body of a human figure was pecked out in contrast to the usual method of outlining the shape of the figure by a single line (Haberland 1972:288).
- 3. Incised or chiselled: smooth, deep-cut lines.
- 4. Scratched: shallow graffiti-like engravings on smooth surfaces which seem to have been scratched in rather than hewn out; e.g., in Tenampua (Popenoe 1936, Pl. 4) and Antigua, Guatemala (Helbig 1956a, Pl. 2, Fig. 8), Honduras.
- 5. Cup-and-groove or cupules: hemispherical or bowl-like depressions pecked or ground into a rock surface, frequently arranged in rows and sometimes accompanied by deep-cut grooves. They have been reported from Chiapas (Weber and Strecker n.d.), Yucatán (Strecker, ms. 1976), Belize (Pendergast 1970), Guatemala (Bastian 1878; Girard 1969a), Nicaragua (Hno. Hildeberto María 1968), and Panama (Stone 1972).
- 6. Rectangular basins ground into the horizontal rock surface, sometimes with an extension at one corner which would drain off liquid shed into it. Among the petroglyphs on the Finca Las Palmas these carefully ground basins reach a depth of up to 4 cm.

The technique of rock paintings has been summarized by Hno. Hildeberto María (1965: 16). Sometimes a combination of engraved and painted designs occurs, i.e., petroglyphs which are painted (cf. Part I: El Salvador).

The Meaning of the Petroglyphs and Rock Paintings

"Probably nothing in the entire field of archaeology has produced greater excess of misinformation than the significance and authorship of petroglyphs" (Steward 1937:105; cf. also Hildeberto María 1965, Ch. 2). Numerous speculative reports have been published and, most likely, still will be written on the "deep and mysterious" meaning of American rock art. Most of these articles omit the tedious method of scientific analysis of the making of rock art, its ways of arrangement, stylistic values, etc. They start right away with the assumed subject matter and their respective interpretations.

As a reaction to this unscientific approach, some archaeologists developed what

Steward classified as 'the idle markings school, which bravely holds that petroglyphs are mere random fancies created in leisurely moments' (Steward 1937:411). The adherents of this school point attention to the fact that most petroglyphs and rock paintings are not arranged in a specific pattern, but scattered over the rock surface. Moreover, sometimes there is an indication that a design was altered several times after its original making. Steward states in regard to North America: 'a great many, if not most, of the complex petroglyphs are composite in origin, consisting of elements added from time to time by persons who were probably inspired by the original design (ibid:412). Haberland expresses the same opinion of petroglyphs in El Salvador and discusses an example of such a superimposition (1954:170).

On the other hand, it cannot be denied that there does exist a number of conventionalized abstract forms among Central American rock art which seem to convey a particular meaning (though the concept behind a symbol needs not be necessarily the same in all cases of its occurrence); e.g., spirals, (concentric) circles, so-called "sun-emblems" ("wheels"), crosses, and "rakes." Hildeberto María presents a summary and interpretation of these figures (Hildeberto María 1965:43-48, 58-59). They definitely suggest a religious meaning, but it remains an unsolvable task to elucidate the particular significance of each of these symbols at a given site.

A religious idea, too, seems to be implied in the engraved skeletons (Strecker n.d.; Weber 1978), and with some zoomorphic representations, e.g., the owls which occur among rock art of Central America as well as of the Caribbean Islands, and of South America (Hildeberto Maria 1965:72; Morban Laucer, F.A., "Pintura Rupestre y Petroglifos en Santo Domingo," Universidad Autonoma de Santo Domingo, Vol. CXLVII, 1972, p.17). However, before speaking about a possible religious meaning of these figures, one has to define their standard forms and identify the animals they represent. Hildeberto Maria, 1965:72 pictures a petroglyph which he describes as "aguila", but which to author's mind more likely represents a bat or vampire.

Rocks with basins and bowl-like depressions, sometimes arranged in lines, give another, perhaps less controversial, clue for a religious significance of the petroglyphs. It seems very likely that these boulders functioned as altars. In most cases, the basins and holes can be clearly distinguished from mortar holes by their form. Sometimes they occur interconnected by lines, or in relation to other petroglyphs (Weber and Strecker n.d.; Hildeberto María 1968:17, 19, 39; Kennedy 1970:77, 93). A bloodletting rite has been suggested as a possible meaning of the artifical depressions (Hildeberto María 1965:60; Stone 1972:101).

Of course, petroglyphs and rock paintings must have been manufactured for a great variety of purposes (Hildeberto María 1965:26-35). Bonilla P. pictures a boulder with engravings of animals and human heads adorned with a headdress at Tucurrique, Costa Rica (Bonilla P. 1974:330-331). This boulder has the form of a seat, and therefore she regards the petroglyphs as "indicador del status de la persona que se sentaba en la piedra" (ibid:321). As far as regards the numerous engraved heads, mostly consisting only of a circle and three small holes, I think they may partly be related to the widespread trophy cult of Central America. Sometimes these heads are lined up (Kennedy 1970:63-64). Bransford pictures among the Ometepe petroglyphs two heads arranged

above each other and joined by lines (Bransford 1881:67, Fig. 133), as well as what appears to be a decapitated body (ibid:66, Fig. 129).

Some Remarks on Central American Rock Art Styles

I know only of two authors who have attempted an overall view of Central American rock art: Doris Stone (1948) and Walter Krickeberg (1949). Krickeberg tried to establish a number of distinct styles and correlate them to specific ethnic groups. He arrived at five different styles for the region of southern Middle America:

- 1. His first style is represented by the "Piedra pintal" near Caldera, Panama. He points out similarities to the petroglyphs of Puerto Rico, Colombia and Venezuela. Therefore he considers the possibility that this type was made by Arawaks.
- 2. The second style can be found in Panama (Chiriquí) as well as in Costa Rica and consists of meandering lines ending in spirals. Krickeberg compares them to petroglyphs in Colombia and suggests that they were made by Chibcha tribes. This type of scroll design, however, can be found over large areas in Central America and even in Mexico.
- 3. The third style is confined to Nicaragua (Ometepe, Zapatero, La Ceiba, Jinotepe, Masaya, Salinas Bay); dominant is the human figure (apparently not in Ometepe which has been called "Isla de circulos y espirales" by Hildeberto Maria). From a month sign similar to the Mexican speech scroll depicted as petroglyph on the island of Ceiba, Krickeberg concludes that this style was the work of the Nicaraos.
- 4. The fourth style consists of animal figures which include intricate geometric designs (San Rafael and Jinotepe, Nicaragua). They have been frequently compared to engravings on Chorotegan "metates."
- 5. The fifth style is represented by the rock paintings of Lake Nehapa (Nijapa). Krickeberg remarks that the famous plumed serpent shows similarity to paintings on Chorotegan pottery.

Obviously, Krickeberg's distinction between the five different styles and his association of these types with certain tribes is not without its contradictions and has still to be refined. The material upon which he drew his assumptions was far too limited, and his results can only be regarded as hypotheses.

Doris Stone, on the other hand, was extremely cautious in her interpretations: "At present petroglyphs in Central America cannot be assigned to any particular culture center" (Stone 1948:191). She listed the petroglyphs as part of a concept of "Basic Cultures" of Central America. She was right in recognizing certain common traits of numerous petroglyphs, but disregarded the fact that there exists a great stylistic diversion in Central American rock art and that a number of petroglyph and

rock painting styles can be distinguished.

In my opinion, future investigators should try to find a way running somewhere between these two extremes. With the extended knowledge of Central American rock art, it might be seen that a great number of different styles exist which could reflect similar artistic differences such as pottery styles. Of course, relating the engravings and paintings to specific cultures or peoples still remains the greatest problem. However, once a system of classification and distribution of rock art styles has been established, it may be found that a cultural framework is implied in these results. Some progress will also be made by comparing the subjects and art styles of the petroglyphs and rock paintings with those of other archaeological objects (cf. Haberland 1970: 113-114 who relates a petroglyph motif of Ometepe to certain stone sculptures). It should go without saying that the rock engravings and paintings always reflect a specific culture and can only be distinguished from other cultural manifestations by the special medium which they utilize.

Future research will most likely reveal that rock art is proof of strong ties between Central America and the Caribbean on the one hand and South America on the other (cf. Part I: Nicaragua/Panama). It is also worthwhile to investigate to what extent Central American rock art can be traced back to Nahua speaking peoples.

PART I: BIBLIOGRAPHY IN GEOGRAPHICAL ORDER

Tabasco and Chiapas

Only one site with rock art in Tabasco has been published so far (Strecker 1978b). I do not consider the Olmec boulder sculpture of La Venta (Monument 19) to be a petroglyph, as I suppose that at least one side of the rock was flattened and the form of the boulder fashioned to conform to the engraved design. Krickeberg ("Altamexikanische Felsbilder" in Tribus, No. 9:172-184, Stuttgart 1960) lists this monument among Mexican petroglyphs. The engraved heads and spirals on a boulder in the Río Teapa are petroglyph motifs well known from other parts of Mesoamerica and Central America.

Chiapas, on the other hand, possesses a great variety of rock art discussed in numerous publications, ranging from reliefs in Olmec style at Xoc (Ekholm-Miller 1973) and Pijijiapan (Navarrete 1969, 1974), Classic Maya paintings in the caves of Joloniel and Golontón (Aguilar Zinzer 1974, Mercer 1975), Postclassic paintings in an art style similar to that in the mixtecoid Borgia Codices (Navarrete 1960), to Postclassic and Colonial paintings at the Abrigos Niedo de Aguilar (Navarrete and Martínez 1961). Though a large amount of the existing rock art in the state may have been studied, documentation of most of the site is still incomplete, and no report has ever been published covering a larger area or reviewing the spatial and temporal distribution of rock art styles.

The most extensive petroglyph sites known occur on the Finca Las Palmas in northwest Chiapas (Weber and Strecker 1980) and at the so-called "Planchón de las Figuras" at the Lacantún River (Maler 1903, Müllerried 1927, Bullard 1965). The latter site is unique insofar as it includes the representation of a ceremonial center consisting of miniature temples grouped around a plaza. Unfortunately, only a fraction of its engravings have been documented owing to their poor state of preservation, and, as Bullard points out, drawings made by Teobert Maler are unreliable.

The petroglyphs on the Finca Las Palmas represent various cultural influences, including an olmecoid face carved in relief, and an incised design related to the Oaxacan glyph "C". The bulk of the engravings on the 110 boulders, as usual, cannot be assigned to any particular culture or tribe. They most likely have sprung from religious motifs, e.g., skeletons, "life-and-death" representations, and depressions in form of a double-T or Mexican ball-court, which were possibly used in a sacrificial cult.

REFERENCES:

Aguilar Zinzer, 1974 Atlas, 1939 Becerra, 1932 Blom and Duby, 1957 Bruce, 1968 Bullard, 1965 Cera, ms. 1977; 1980 Cordan, 1959; 1964 Culebro, 1939 Davis, 1975 Duby-Blom, n.d. Ekholm-Miller, 1973; n.d. Ferdon, 1953 Garcia-Barcena, 1976 Garcia Soto, 1969 Gussinyer, 1976 Ifler, 1979 Krickeberg, 1969 Lee, 1969 Maler, 1885; 1901; 1903 Mercer, 1896 [1975] Miles, 1965

Mullerried, 1927 Navarrete, 1960; 1966a; 1966b; 1969; 1974; n.d. Navarrete and Martinez, 1961; 1977 Nicholson, 1962 Norman, 1976 Orellana, 1952 Palacios, 1928 Petterson, 1969 Pina Chan, 1967 Riese, 1981 Sapper, 1895 Soustelle, 1966 Stein, 1979 Strecker, ms. 1974; 1978b Termer, 1964 Tozzer, 1907 Villa Rojas, 1968 Weber and Strecker, ms. 1974; 1976; 1977; 1980 Westphal, 1973




Figure 2: Pictograph from Chicoasen, Chiapas.

Peninsula of Yucatán: Campeche, Yucatán, Quintana Roo, Belize

Most of the rock art in the peninsula undoubtedly occurs in the innumerable caves, above all in the "Sierra" south of Oxkutzcab and Calcehtok. Petroglyphs and paintings in these caves were already recorded in the 19th century by Teobert Maler (Ms. 1886-1895, Strecker n.d.), E. H. Thompson (1897) and H. C. Mercer (1896/1975); however, they did not enter into a systematic and comprehensive exploration. In 1976, the author undertook a preliminary investigation of rock art in ten caves which gave ample evidence that the bulk of the engravings and paintings had not yet been recorded (Strecker Ms. 1976).

Most publications listed above deal with one site, the cave of Loltún. Particular attention was given to the Preclassic relief at the Hunacab entrance of this cave; the best drawing rendered of it so far was made in 1975 by Eric von Euw (published in Norman 1976 and Zavala Ruíz 1978). Although Loltún had been visited by scores of tourists even before electric light was installed in 1977, and was thoroughly looted by inhabitants of Oxkutzcab, a systematic archaeological exploration of the cave was begun as late as 1977 by Ricardo Velázquez Valadéz of the INAH in Mérida; as a result, numerous rock paintings were discovered.

Despite the great diversity encountered in Yucatan rock art, it is apparent that most petroglyphs and rock paintings fall out of the stylistic range of known cultures in the peninsula. Notable exceptions are the relief at the Hunacab entrance of the cave of Loltún, paintings in the cave Ch'on, Oxkutzcab, including Maya hieroglyphs (Strecker Ms. 1976a), paintings in Loltún cave of elaborate faces (Thompson 1897, Fig. 17-18; Zavala Ruiz 1978:26), and a rock sculpture of bound prisoners in Calakmul, Campeche (Morley 1933a, 1933b; Ruppert and Denison 1943). At present it remains an unsolvable task to prove whether the more primitive engravings of "ladders," faces, spirals, etc. and paintings of stick figures, as found in the Oxkutzcab caves, belong to an earlier or later, i.e., decadent, tradition. Possibly related petroglyphs in the cave of Tancah, Quintana Roo, include forms resembling glyph-blocks which have been interpreted as "crude attempts to cut glyphs after the real knowledge of the art had passed away" (Lothrop 1924:132; cf. also for a discussion of this cave Robina 1956; Miller 1975, 1977).

Only one site with rock art in Belize has been published so far; Rio Frio Cave E with a stalagmite in which basin-like depressions and diagonal scores were carved (Anderson 1962; Pendergast 1970). A cave with extensive rock art, "Petroglyph Cave," was investiated by Barbara MacLeod (D. Pendergast, personal communication).

REFERENCES:

Anderson, 1962 Andrews IV, 1970 Andrews IV and Andrews, 1975 Blom, 1929 Cera, ms. 1977 M. Coe, 1976 Cottier, ms. 1967 Covarrubias, 1957 Gann, 1924; 1926 Hatt, et al., 1953 Hewen, ms. n.d. Joesink-Mandeville and Meluzin, 1976 Kilmartin, 1924 Krickeberg, 1969 Lines, 1967a Lizardi Ramos, 1971 Lothrop, 1924 Maler, ms. 1886-1889; 1944 Mercer, 1896 [1975] Miller, 1975; 1977

Morley, 1920; 1933a; 1933b; 1936 Norman 1976 Pearse, et al., 1938 Pemex, 1964 Pendergast, 1970 Proskouriakoff, 1950 Ratsch, 1979 Robina, 1956 Ruppert and Denison, 1943 Shook, 1955 Strecker, ms. 1976a; 1976b; 1976c; 1978a; ms. 1978c; 1981; 1982; n.d. Strömsvik, 1953 Thompson, 1897 Valentine, 1965 Vazquez Pacho, 1955; ms. 1965; 1968 Zavala Ruiz, 1978




Figure 3: Petroglyph from Loltun Cave, Yucatan.

Guatemala

Guatemala's rock art naturally reflects the influence of the Mayan and Mexican cultures to a much greater extent than the Central American states to the south. Of the scattered notes published on petroglyphs and rock paintings of Guatemala, a great number deal with the rock carvings in Santa Lucia Cotzumalhuapa or Bilbao and neighboring sites. These petroglyphs belong to a clearly recognizable art style which is confined to a small region around Cotzumalhuapa. They have nothing in common with the rest of Central American rock art.

In the Classic Maya center of Yaxha a stela bearing the data 9.3.?.?.? occurs whose base shows spirals and curvilinear lines. A rubbing of the stela was published in Greene, Rands and Graham, "Maya Sculpture from the Southern Lowlands, High-lands and Pacific Piedmont," Berkeley, 1972. "It appears that the lower fifth of the Stela 6 stone was quarried from where it protruded into an already carved bedrock outcrop" (Hellmuth 1971:2). Curvilinear petroglyphs were found 200 meters southeast of Yaxha Plaza C, and since the same motifs occur on the base of Stela 6, these petroglyphs apparently antedate the stela. This is one of the rare instances that we have at least a clue for the age of the petroglyphs.

The present Indians have preserved a veneration of places with petroglyphs where native "brujos" often celebrate their rites (Sapper 1925:393; Termer 1930:417; Ritzenthaler 1967). Rock paintings are reported from Cinaca Mecallo, south of Comapa (Garcia Salas 1891; Squier 1858), Lake Ayarza (Ricketson 1936), and the volcano of Tajumulco (Burkitt 1924; Sapper 1924). Those of Lake Ayarza show a close similarity to Mexican Postclassic rock paintings.

REFERENCES:

Bancroft, 1875 Bastian, 1876; 1878 Burkitt, 1924; 1930 Carot, 1980 Carranza, 1897 Covarrubias, 1957 Dillon, 1982; n.d. Elgueta, 1880 Garcia Salas, 1891 Girard, 1969a; 1969b Greene, Rands and Graham, 1972 Guthe, 1921 Habel, 1878 Helbig, 1956a Hellmuth, 1971; 1978 Krickeberg, 1958; 1961 Lines, et al., 1967a Lothrop, 1933 Lundell, 1934 Maler, 1903 Mallery, 1893 McDougall, 1946 Miles, 1965

Parsons, 1966; 1967; 1969; 1969b; 1973 Parsons, et al., 1963 Ricketson, 1936 Ritzenthaler, 1967 Robicsek, 1972 Sapper, 1924; 1925 Seler, 1901 Seler-Sachs, 1900 Shook and Clewlow, n.d. Siffre, 1979a; 1979b Siffre and Cappa, 1981 Squier, 1858 Stone, 1948 Strebel, 1894 Stuart, 1981 Termer, 1930; 1957 Thompson, 1943; 1948 Tracey, 1975 Trejo, 1980 Urrutia, 1891 Villacorta and Villacorta, 1927 Weber, 1979 Williamson, 1877



Figure 4: Pictograph from Lake Ayarza, Santa Rosa, Guatemala.

El Salvador

Various archaeological site lists with references to rock art exist for El Salvador. Longuear and Boggs (in Longuear 1944) list a number of places with petroglyphs or rock paintings. Unfortunately they do not make clear their terminology; e.g., they report on "petroglyphs" at San Francisco Chinameca which consist of paintings; on the other hand, they mention a "rock engraved with petroglyphs" at Berlin, Department of Santa Ana (p. 80). The so-called "pictographs" on Finca Potosi, Department of Santa Ana (pp. 22, 80) are most likely engravings, since Longuear compares them to the petroglyphs of Igualtepeque, Lake Guija.

Apart from the site lists, a number of reports on single sites with rock art have appeared but the published material is too scanty to allow a recognition of prevailing stylistic trends. Petroglyphs and rock paintings appear on isolated boulders, as in the case of the petroglyphs of Igualtepeque, Lake Guija (Sapper 1924; Longyear 1944; Lardé y Larín 1950; Jiménez 1959, 1965a) and the paintings of Chinameca, Department of La Paz (Longyear 1944:78) and of Sesori, Department of San Miguel (Lardé y Larín 1950:49), but also in caves or rock shelters. The most famous of the caves with paintings is the "Gruta de Corinto," also called "Cueva de Sumcuyo" or "Cueva del Espíritu Santo," near the town of Corinto, Department of Morazán (Peccorini 1913; Paz 1950; Barbarena 1905, 1950; Haberland 1972, 1976, 1977; Ball 1978). Although these reports contain contradicting statements, e.g., about the color of the paintings, they all deal with the same cave (Haberland, personal communication). Besides red and yellow paintings, in this cave there are also pecked figures (Haberland 1972). In the "Cueva del Toro," region of Tecomatal, Department of Usulután, Maya hieroglyphic forms appear among the engravings (Haberland 1956).

There is evidence for a very early manufacture of petroglyphs in the case of the engravings of Olmec style at Las Victorias, in the vicinity of the city of Chalchuapa (Boggs 1950; Anonymous 1950a; Lardé y Larín 1951; Baudez 1970; Stone 1972), but also for a very late one: those of Guatajiagua, Department of Morazán seem to have been made after the Spanish conquest (Haberland 1959:25).

One of the best known petroglyphs of El Salvador is the "Piedra Pintada" at San Jose Villanueva, Department of La Libertad (Sol 1930; Longyear 1944; Anonymous 1950b). These carvings as well as those in a cave on the bank of Rio Torola originally must have been painted red, as traces of red color were found (Longyear 1944:76; Galicia 1950:65).

REFERENCES:

Anonymous, 1950a; 1950b Ball, 1978 Barbarena, 1905; 1914; 1950 Baudez, 1970 Boggs, 1950; 1979 Brasseur de Bourbourg, 1858 Cuneo-Vidad, 1930 Galicia, 1950 Haberland, 1954; 1956; 1959; 1972; 1976; 1977 Jimenez, 1959; 1965a; 1965b Larde y Larin, 1926; 1948; 1950; 1951 Lines, et al., 1965c Longyear, 1944 Lothrop, 1926a Paz, 1950 Peccorini, 1913 Pector, 1891 Sapper, 1924 Sharer, 1978 Sol, 1930 Spinden, 1915 Stone, 1948; 1972 Vollmberg, 1932




Figure 5: Pictographs from Espiritu Santo Cave, Corinto, El Salvador.

Honduras

Rock paintings were found in a number of caves (Lunardi 1948; Stone 1948). Gordon (1898:145) reports on a stalactite "carved into a rude likeness of a human head" in a cave at Copán. A possibly worked stalagmite was found in a cave on Helena Island, Bay Islands (Strong 1935).

Petroglyphs abound in the Miskito region of Honduras and Nicaragua (Conzemius 1932; Helbig 1956a, 1956b). They depict faces, concentric rings and stylized animals. In the valley of Sesesmil, in the vicinity of Copán, five sites with a few carved rocks each were discovered by the Proyecto Arqueológico Copán in 1978 (B. Riese, personal communication). The carved spirals, stylized faces, "ladders" (horizontal bars set above one another), and basins closely recall petroglyph designs from other areas.

Shallow carvings consisting of interwoven double lines occur at Tenampua, valley of Comayagua (Popenoe 1956; "Tablet F), and at "Antigua, Guatemala" in the Paya region, Department of Colón (Helbig 1956a). The latter shows a sign well known from ancient Mexico. It occurs as graffito at Chichén Itzá and was used by the Aztecs to signify gold (cf. Tozzer, "Chichén Itzá and Its Cenote of Sacrifice," Mem. Peabody Museum of Archaeology and Ethnology XII, Cambridge 1957, Figs. 91-94).

A recurrent motif among the rock art of Honduras is the serpent, sometimes depicted with feathers. Serpents occur in the following settings:

- 1. Among the rock paintings in the cave of Guapinola, in the vicinity of Calamuya (Stone 1957:47).
- 2. As petroglyphs at the hill fortress of Cerquin, Department of Gracias (Stone 1957:113).
- 3. As engravings in the ravine of Santa Rosa, near Cerro Tenampua (Reyes Mazzoni 1976a, 1976b; Zelaya and Reyes Mazzoni 1976).
- 4. In a very stylized form engraved on the rock called "Walpurban Sirpe" in the Rio Platano (Helbig 1956, Pl. 2, Photo 9).
- 5. Engraved on the wall of a rock shelter at Santa Elena de Izopa (Stone 1957, Fig. 73; 1972:133). Stone remarks that:

 "There are suggestions of feathers on the tail of one and the southern snake is obviously feathered!" (1957:91). They represent "a mixture of

culture types, just as we find in much of the pottery in the Tegucigalpa Basin' (1957:96). The plumed serpents of Santa Elena seem to be related to those painted on Chorotegan pottery (cf. Spinden 1925, Fig. 6).

An investigation of the serpent motif in the rock art of Honduras and Nicaragua (cf. Hildeberto María 1965:63-67) will probably yield interesting results about different cultural influences.

REFERENCES:

Agurcia Fasquelle, 1976 Bancroft, 1875 Conzemius, 1927; 1928; 1932 Farrington, 1896 Gordon, 1898 Helbig, 1956a; 1956b King, 1976 Lines, et al., 1966 Lunardi, 1941-42; 1948 Palmer, 1945 Popenoe, 1936 Reyes Mazzoni, ms. 1975a; 1975b; 1976a; 1976b; 1976c; 1977 Riese, ms. 1978 Spinden, 1925 Squier, 1908 Stone, 1948; 1957; 1972 Strong, 1935 Warren and Warren, 1978 Yde, 1938 Zelaya and Reyes Mazzoni, 1976



Figure 6: Petroglyphs from Quebrada de Santa Rosa Tenampua, Honduras.

Nicaragua

Nicaragua takes the first place among Central American states with regard to publications on rock art, thanks mainly to the outstanding efforts of Hno. Hildeberto María. His three volumes on Nicaraguan petroglyphs and rock paintings (1965-1973) are a "must" for all students of Central American rock art. They reveal the great wealth of rock art in Nicaragua, and at the same time show how much still remains to be done in a more detailed work on individual sites and a careful analysis of motifs, arrangement, etc.

A mine of archaeological information on Nicaragua is contained in travellers' reports of the 19th and 20th centuries. Some details of the rock paintings of Lake Asososca (Nihapa) have only been preserved in Squier's recordings. Hildeberto María (1965:95) remarks on the famous feathered serpent: "Los que han visitado la Serpiente Emplumada se han dado sin duda cuenta de la falta de continuidad del cuerpo del ofidio..." However, Squier's sketch (1851, Pl. I, facing p. 407) shows the whole body of the snake as well as three feathers left out in Hildeberto María's drawing. On the other hand, drawings of petroglyphs published in early reports can be useful as a comparison to recently published "chalked interpretations." Compare the photo of a chalked-out engraving at Cailagua, Masaya,in Hildeberto María (1965:204, Fig. 30), with drawings published in Squier(1851) and Bancroft(1875:36). According to the old recordings, this design represents a quadruped.

Perhaps the densest concentration of petroglyphs in all of Central America is to be found on two islands of Lake Nicaragua (Ometepe, El Muerto). The engravings range from realistically depicted animals to extremely stylized ones, a few human figures, and numerous geometric forms. The most common design is the spiral. In a few cases, advantage was taken of naturally protruding portions of the rock to create reliefs. For example, on Finca La Primavera, island of Ometepe, a relief of a jaguar was carved in this way (Hildeberto María 1973:186-187).

A clearly recognizable petroglyph style of its own occurs in the Sierra de Managua, at Jinotepe and in the vicinity of San Rafaél (San Andrés, Cave of Riachuelo, Santa Clara). It is "based on animal figures which have become geometric complexes" (Lothrop 1926b:94) cf. Sapper 1899, p. 630; Lothrop 1926b Vol. 1, p. 94, Fig. 13, Pl. VIII; Hno. Hildeberto María 1965, pp. 104-106: "La Piedra Pintada de Montetimar." A few engravings in the same style also occur on the island of "El Muerto" cf. Hno Hildeberta María 1968, p. 36 Fig. 31-34. Krickeberg (1949:78) attributes this style to the Chorotegans.

The petroglyphs of the Miskito coast of Nicaragua seem to be closely related to those of Honduras (Belt 1874; Sapper 1900; Conzemius 1929, 1932; Palmer 1945; Jenkins 1972).

In the Department of Chontales a few petroglyphs were discovered by Jenkins and De Stefano (1972), among which are human representations with marked triangular faces. One figure (photo on p. 18) shows an astonishing similarity to a rock painting in a cave in Santo Domingo, West Indies. The only rock paintings known in Nicaragua occur at Lake Asososca or Nihapa (Squier 1851:405-408; Boyle 1868:160-161; Hildeberto María 1965:93-96).

REFERENCES:

Andree, 1878
Anonymous, 1955
Bancroft, 1875
Belt, 1874
Bovallius, 1886; 1887
Boyle, 1868
Bransford, 1881
Brasseur de Bourbourg, 1855
Conzemius, 1929; 1932
Farrington, 1896
Haberland, 1963; 1964; 1968; 1970
Heine, 1857
Hernandez Reyes, 1973
Hildeberto Maria, 1958-59;
1963; 1965; 1968; 1969; 1973

Jenkins, 1972 Jenkins and De Stefano, 1972 Joyce, 1916 Krickeberg, 1949 Le Baron, 1912 Lines, et al., 1965b Lothrop, 1926b Mallery, 1893 Palmer, 1945 Perez Estrada, 1971 Pim and Seemann, 1869 Sapper, 1899; 1900 Squier, 1850; 1851-52 Stone, 1948; 1972



Figure 7: Pictograph from Lake Nijapa, Nicaragua.

Costa Rica

Costa Rica has been scarcely investigated by archaeologists. The recent studies by Kennedy and Bonilla P. suggest that a great number of petroglyphs is still to be found. Kennedy's survey in the Reventazón area "revealed more than twice the number of petroglyph sites previously reported for the entire country" (1973:47).

As in Panama, often "over-all design patterns are made to fill the particular configuration of the stone" (Kennedy 1973:48). Anthropomorphic and zoomorphic figures are relatively rare; a few examples are pictured in Lothrop 1926 (Fig. 286) and Bonilla P. (Photo Nos. 1, 2, 8).

The most frequent designs are human heads and abstract-geometric forms: spirals, concentric circles, rakes, etc. (Kennedy 1973:50). In some cases cup-like depressions appear (see Kennedy 1970, Fig. 16C, 17A, 22A).

It may be significant that in a few cases typical petroglyph designs are engraved on stone columns (in the region of Nicoya; cf. Stone 1958, Fig. 1). In the site of Guayabo petroglyphs were used (re-used?) as part of the pavement (Aguilar Piedra 1972). A special type of sculpture carved on boulders exists in Las Mercedes (Meléndez Ch. 1962). No rock paintings have been reported.

REFERENCES:

Aguilar Piedra, 1972 Alfaro, 1892 Bonilla P., 1974 Bransford, 1884 Hartmann, 1901 Kennedy, 1968; 1970; 1971-72; 1973 Lange, 1969 Lines, 1953 Lines, et al., 1967b Lothrop, 1926b Meighan, ms. 1979 Melendez Ch., 1962 Norr, ms. 1979 Richards and Bozzoli de Wille, 1964 Sajonia Altenburgo, 1959 Snarskis, et al., 1975 Stone, 1948; 1958; 1972



Figure 8: Petroglyphs from La Espanola, Guanacaste, Costa Rica.

Panama

No rock paintings have been reported from Panama.

Although some of the petroglyphs were already published as early as 1853, the first comprehensive report appeared more than a hundred years later. The author remarks that at one of the petroglyph sites, natives still practice religious ceremonies, although the meaning of the engravings has been lost (E. M. Harte 1960:62). MacCurdy (1911:44) states that the petroglyph designs are different from the decorative motifs used on the pottery found in the graves: "This fact suggests the probability of their belonging to a different age and civilization." The prevailing petroglyph motifs are:

- stylized animals and, seldom, human beings (a human figure seems to be represented in a petroglyph at Palo Verde; cf. N. A. Harte 1960:48)
- spirals (single or interconnected)
- "sun" designs: concentric circles with "rays" on the outside
- circles filled with geometric designs (e.g., crosses)
- "mazes" consisting of curvilinear lines, frequently in connection with small circles.

A study of the 110 photos published in N. A. Harte (1960) reveal that different stylistic trends appear among the petroglyphs. On the one hand, there are very complicated interwoven patterns which tend to cover most of the surface of the stone; on the other hand, isolated designs of a style which I am tempted to call "narrative" (N. A. Harte 1960:32-33, 43-45, 56). The first style belongs to the abstract-geometric class, the other displays more animal or anthropomorphic figures, though of a highly stylized nature. Among the latter appear spiked circles ("suns") of the same types which has been found in the Orinoco region.⁴

As Krickeberg (1949:75) has pointed out, the engraved spirals are practically indistinguishable from those found in other parts of Central America (e.g., Orosí, Costa Rica) and also similar to engravings in Colombia. Linné (1929:88) noted a relationship between an engraved face found by him on the island of Contadora and petroglyphs of southern Colombia. On the other hand, Fewkes (1907:151) noted a similarity between Puerto Rican petroglyphs and those of Chiriquí; this does not contradict a South American cultural influence, since certain petroglyph motifs seem to have spread from Guiana to the Antilles.

REFERENCES:

Andree, 1878 Bateman, 1861 Bollaert, 18?? Farrington, 1896 Fewkes, 1903 Haberland, 1961 Harte, E.M., 1960 Harte, N.A., 1960; 1961; n.d. Holmes, 1888 Kennedy, 1973 Krickeberg, 1949 Lines, <u>et al.</u>, 1965a Linne, 1929 Lutz, 1922 Mac Curdy, 1911 Miranda, 1967 Pim and Seeman, 1869 Rau, 1882 Seeman, 1853; 1866 Stirling, 1953 Stone, 1972 Yanguez, 1966



Figure 9: Petroglyphs from "Piedra Pintal", Caldera (near David), Panama.

PART II: BIBLIOGRAPHY BY AUTHOR

			4
			. 6

BIBLIOGRAPHY BY AUTHOR

Agurcia Fasquelle, Ricardo

1976

"Los Petroglifos de Valladolid, Comayagua" (Honduras)

In: Las Fronteras de Mesoamérica (XIV Mesa Redonda), Sociedad

Mexicana de Antropología, tomo 2, pp. 211-219.

México, D.F.

Aguilar Piedra, Carlos Humberto

1972

"Guayabo de Turrialba. Arqueología de un Sitio Indígena Prehispánica"

San José (Editorial Costa Rica)

[p. 126: petroglyphs of Guayabo de Turrialbo, Costa Rica.]

Aguilar Zinzer, Carmen

1974

"Enseñanza Objetiva Teológica del Inframundo Maya, en la Cueva de Joloniel, en Chiapas"

Excelsior, 4 Ago. 1974, pp. 1-2, 11 photos

México, D.F.

[Photo 4: rock paintings in the Cueva de Golonton, Chiapas.

Photos 8-9: rock paintings in the Cueva de Joloniel, Chiapas. Photos

are printed backwards; cf. Mercer 1975; Duby-Blom n.d.]

Alfaro, Anastasio

1892

"Arqueología Costarricense"

El Centenario, No. 31, pp. 5-12.

Madrid

[p. 11: petroglyphs at Guayabo, Costa Rica.]

Anati, E.

1977

"Methods of recording and analyzing rock engravings," Studi Camuni,

Vol. 7, Capo di Ponte, Italy

Anderson, A. H.

1962

"Cave sites in British Honduras"

Akten des 34. Internationalen Amerikanisten-Kongresses, Wien 1960,

pp. 326-331.

Vienna

[p. 331: carved bowl-like depressions and diagonal scores on the sides of a stalagmite in Rio Frio Cave E, <u>Belize</u>; cf. Pendergast 1970. Similar depressions, also set in vertical rows, occur on a boulder in the cave of Loltún (Strecker Ms. 1976) and among the petroglyphs of the Finca Las Palmas (Weber and Strecker 1980).]

Andree, Richard

1878

"Ethnographische Parallelen und Vergleiche" (I)

Stuttgart

1970

1975

Anonymous

1950a

1950b

1955

[summarizes and reviews Seemann 1853-1866, Bateman 1861 and Squier 1851-1852: p. 282 + Pl. IV 28: petroglyphs of Caldera near David, Panama, according to Seemann 1853 p. 283 + Pl. IV 29: petroglyphs of San Miguel, Chiriqui, Panama, according to Bateman 1861 p. 284 + Pl. IV 30: petroglyphs of Zapatero, Lake of Nicaragua, according to Squier 1852 p. 284 + Pl. IV 31: petroglyphs, Quebrada de los Inscripciones near Masaya, Nicaragua, according to Squier 1852 p. 284 + Pl. IV 32: rock paintings, lake of Nihapa, Nicaragua, according to Squier 1851 (but printed in reverse) Andrews IV, E. Wyllys "Balankanche, Throne of the Tiger Priest" (Yucatan) Middle American Research Institute, Tulane University, Publication 32 New Orleans [p. 11, Fig. 49a: red imprints of hands in the cave of Balankanche.] Andrews IV, E. Wyllys and Anthony P. Andrews "A Preliminary Study of the Ruins of Xcaret, Quintana Roo, Mexico. With notes on other archaeological remains on the central East Coast of the Yucatan Peninsula" Middle American Research Institute, Tulane University, Publication 40 New Orleans [pp. 49-50: petroglyph in cave "Y" of Xcaret.] "Petrograbados del grupo de Las Victorias" Anales del Museo Nacional "David J. Guzman", Vol. 1, No. 2; photo facing p. 64 San Salvador, Cuzcatlan [petroglyphs in Olmec style at Las Victorias, El Salvador.] "La Piedra Pintada de San José Villanueva (Depto. de La Libertad)" Anales del Museo Nacional "David J. Guzman", Vol. 1, No. 3; photo facing p. 28 San Salvador, Cuzcatlan [petroglyphs of San José Villanueva, La Libertad, El Salvador.]

"Nicaragua Indígena" (Organo del Instituto Indigenista Nacional),

Atlas Arqueológico de la Republica Mexicana

1939

Formado por el Instituto Nacional de Antropología e Historia de la Sacretaría de Educación Pública.

Instituto Panamericano de Geografía e Historia, Publicación No. 41. Mexico, D.F.

[pp. 29-53: Chiapas. For the following sites petroglyphs or rock paintings are mentioned:

Petha, Lago: "Petroglifos" (in reality, rock paintings; cf. Maler 1901)

Zacualpa, Hacienda: Dep. Pichucalco: "Dibujo en una loza de piedra consistiendo en unas incisiones circulares y algunas ranuras. Además existe en el mismo lugar un grabado en una roca representando un jaguar." Ref. Sapper 1895 (map), Jappee 1895 (=Sapper 1895?).]

Ball, Hal C., Ed.

1978

"La Cueva del Espíritu Santo"

Newsletter of the Institute of Maya Studies, Vol. 7, No. 4, p. 3 Museum of Science, Miami

[recording of paintings in the Cueva del Espíritu Santo, Corinto, El Salvador, by W. Haberland in 1977.]

Bancroft, Hubert Howe

1875

"The Native Races of the Pacific States of North America" Vol. IV: Antiquities

London

[p. 27: rock paintings, Río Mico, Nicaragua

pp. 31, 36, 38: petroglyph and rock basin ('El Baño'') at Cailagua near Masaya, Nicaragua; pictographs at Lake Nijapa, <u>Nicaragua</u> (six drawings after Squier)

p. 35: petroglyphs in cave at Guaximala, Nicaragua (refers to Heine)

p. 62: petroglyph at Zapatero, Nicaragua (drawing after Squier)

p. 77: petroglyphs near Aramacina, Honduras

p. 115: petroglyphs and rock paintings at Cimaca-Mecallo, south of Comapa, <u>Guatemala</u> (refers to Urrutia).]

Barbarena, Santiago I.

1905

''Elevado Simbolismo de las manos dibujadas en la gruta de Corinto en El Salvador''

La Quincena, Vol. V, No. 57, August 1, 1905, pp. 290-292

1914 "Historia de El Salvador"

Tomo I.

San Salvador, El Salvador.

[pp. 248-249: petroglyphs 12 km. north of Corinto in NE El Salvador p. 256: rock pictures in the Departamento La laz, at Talpa, Estanzuelas, Sesori, Sesuntepeque (Piedra Bruja), Rio Titihuapa (P. Pintada).]

1950 "La Gruta de Corinto"

Anales del Museo Nacional "David J. Guzman", Vol. 1, No. 3, pp.

68-71 (one drawing)

[rock paintings in the cave of Corinto, the "Cueva del Espíritu Santo", Depto. of Morazán, El Salvador. Drawing facing p. 68: petroglyphs in a cave at Rio Torola (by R. I. Galicia; cf. Galicia 1950).]

Bastian, Adolph

1876 "Die Monumenten in Santa Lucia Cotzumalguapa" (Guatemala)

Zeitschrift für Ethnologie, 8. Band, pp. 322-326, Tafel XVIII-XIX

Berlin

[general discussion of the relief carvings at Santa Lucia Cotzumal-

huapa (Bilbao), among which are several petroglyphs.]

1878 "Die Culturländer des Alten Amerika," Vol. 1.

Berlin

[p. 385; worked boulder (pit & groove), Hacienda de Naranjo, Guatemala.]

Bateman, J. F.

1861 Letter in: Bulletin of the American Ethnological Society, Proceedings,

September 1860, p. 12.

New York

[petroglyphs of San Miguel, Chiriquí, Panama (one drawing).]

Baudez, Claude F.

1970 ''Mittelamerika''

Nagel Verlog, Genf.

[pp. 36, 239, photo facing p. 36: petroglyphs of Olmec style at Las

Victorias, near Chalchuapa, El Salvador.]

Becerra, Marcos E.

1932 "Nombres Geográficos Indígenas del Estado de Chiapas"

Tuxtla Gutiérrez. Chiapas.

(Talleres Tipográficos del Gobiernos del Estado)

[pp. 9, 242: rock paintings in the vicinity of the village of Osumasinta.

p. 242: "Cerca del pueblo, en la desembocadura del cañon de El Sumidero, sobre el acantilado izquierdo, formado por la montaña llamada "Cerro de la Sombra" se ven el lo alto, ciertas figuras

dibujadas, entre los que se advierte un mono. "]

Belt, Thomas

1874 "The Naturalist in Nicaragua. A Narrative of a Residence at the Gold

Mines of Chontales; Journeys in the Savannahs and Forests. With Observations on Animals and Plants in Reference to the Theory of Evol-

ution of Living Forms."

London

[pp. 52-53: petroglyphs of the Misquito, Nicaragua.

Blom, Franz

1929 'Preliminary Report of the John Gray Memorial Expedition conducted by the Tulane University of Louisiana, New Orleans, LA in 1928."

Dept. of Middle American Research, Tulane University, New Orleans.

[p. 22: black and red paintings in cave at Kaua, Yucatan.]

Blom, Franz and Gertrude Duby

1957 "La Selva Lacandona, Andanzas Arqueologicas" (Segunda Parte) Editorial Cultura, Mexico D. F.

[pp. 230-244, "Indice descriptiva de vestigios Arqueologicos...de la Selva Lacandona" (Chiapas), includes reference to the following sites with rock art:

p. 239: Planchon de las Figuras (cf. Maler 1903, Mullerried 1927, Bullard 1965)

p. 240: San Antonio, Colonia. En un lugar llamado Chan-huitz (Carro chico) a veces tambien llamado "el cerro de los cuarenta hombres" o "de los hombres muertos" hay monticulas y entierres. Una mano de hombre, de color rojo pintada sobre un peñasco... Visitado por Jacques Soustelle. Informe del Prof. Flores.

p. 240: San Lorenzo (=Planchon de las Figuras)

p.243: Xoc. Entre Martinica y Porvenir... Una figura de un sacerdote o dios-tigre labrado sobre una roca. Blom, 1929. Basauri, en Palacios, 1928, p. 155. Foto de la figura tomada por el ingeniero Traven Torsvan (alias Bruno Traven) en 1928. (cf. Ekholm-Miller 1973)]

Boggs, Stanley H.

1950 "'Olmec' Pictographs in the Las Victorias Group, Chalchuapa Archaeological Zone, El Salvador''

Carnegie Institution of Washington, Notes on Middle American Archaeology and Ethnology, Vol. 4, No. 99, pp. 85-92. Washington, D.C.

[These so-called "pictographs" are carvings on one boulder (five photos, four drawings). El Salvador]

"Current Archaeological Research in El Salvador" Mexicon, Vol. I, No. 4, 43-44. Berlin

[mentions documentation of rock art in the lower Lempa Valley]

Bollaert, W.

18?? "On the Ancient Tombs of Chiriqui in Veraguas (south-west of Panama), on the Isthmus of Darien"

Journ. Ethnol. Soc. Vol. II, pp. 147-166

[pp. 148-149, 151, 159; petroglyphs of Chiriqui, Panama.]

Bonilla P., Janina

1974 "Algunos petroglifos de Costa Rica"

América Indígena. Organo Trimestral del Instituto Indígenista Interamericano, Vol. 34, No. 2, pp. 319-332.

Mexico, D.F.

[petroglyphs in the province of Cartago, Costa Rica]

pp. 324-325: petroglyph at a finca between Juan Viñas and Turrialba (two photos)

pp. 326-329: four petroglyphs at a finca near Cervantes, one of which was already published by Kennedy 1970:72 (four photos).

pp. 330-331: petroglyph, 6 km. from Tucurrique (three photos).

Bovallius, Carl

1886

"Nicaraguan Antiquities"

Swedish Society of Anthropology and Geography

Stockholm

[pp. 7, 42-47, Pls. 37-40: rock carvings on the island of Ceiba or El

Muerto (cf. Hildeberto María 1968)

p. 31, Pl. 18: stone figure at Punta del Sapote, whose pedestal is decorated with a cross motif which likewise occurs among the petro-

glyphs (Pls. 38-39). Nicaragual

1887

"Resa I Central-Amerika, 1881-1883"

Vol. II, pp. 277-483

Uppsala

[Figs. 111-123 on pp. 408-414 show drawings of petroglyphs on the island of Ceiba or El Muerto (identical with the figures on Pls. 37-39 in Bovallius 1886).]

Boyle, Frederick

1868

"A Ride Across a Continent (A Personal Narrative of Wanderings through Nicaragua and Costa Rica)"

Vols. I-II

London

[Vol. I, p. 161: engraved figure on a rock near Juigalpa, Chontales,

Nicaragua

Vol. II, pp. 161-162: rock paintings of Lake Nihapa.]

Bransford, J. F.

1881

"Archaeological Researches in Nicaragua"

Smithsonian Contributions to Knowledge, No. 383

Washington, D.C.

[pp. 63-67, 82: petroglyphs on the island of Ometepec, Tierra Blanca,

Madeo, Los Cocos. Nicaragua]

1884

"Report on Explorations in Central America, in 1881"

Annual Report of the Board of Regents of the Smithsonian Institution...

for the year 1882, pp. 803 ff.

Washington, D.C.

[p. 817: plateau of Las Huacas, Costa Rica (boulder with parallel

grooves)

p. 827: rock with "sundry marks and scratches".]

Brasseur de Bourbourg

1855

In: "Nouvelles Annales de Voy"

Vol. CXLVII

[contains reference to petroglyphs and rock paintings near Masaya,

Nicaragua (p. 147) according to Bancroft 1875:35.]

1958

"Histoire des Nations Civilisées du Mexique et de l'Amérique-Centrale durant les siècles autérieurs a Christophe Colombe, écrite sur des documents originaux et entièrement inédits, puisés aux anciennes archives de indigénes"

Vol. 2 Paris

[p. 81: petroglyph of Metapa, lake of Güija (Guixa, Huixa, Quixa), El Salvador.]

Bruce, Roberto D.

1968

"Gramática del Lacandon"

Instituto Nacional de Antropología e Historia. Departamento de Investigaciones Antropológicas

[Appendix 5.3: "Representaciones gráficas"

pp. 145-146, Fig. 5, p. 148, Fig. 6: rock paintings on Lake Metzaboc and Lake Itzanohkú (Pethá), Chiapas.]

Bullard, William R.

1965

"Ruinas Ceremoniales Mayas en el Curso Inferior del Río Lacantún, México"

Estudios de Cultura Maya, Vol. V, U.N.A.M., pp. 41-51 (+ three plates with photos)

Mexico

[pp. 45-48, Figs. 4-5: "El Planchón de las figuras," <u>Chiapas</u>. The author discusses in detail the engravings of buildings ("un centro ceremonial de templos agrupados alrededor de una plaza").]

Bullen, R.P.

1974

"Certain Petroglyphs of the Antilles"

Proceedings of the 5th International Congress for the Study of Pre-Columbian Cultures of the Lesser Antilles; Gainesville, Florida pp. 99, 101.

Burkitt, R.

1924

"A Journey in Northern Guatemala"

The Museum Journal (University of Pennsylvania) 15, pp. 114-137

[rock painting, volcano of Tajumulco, Guatemala.]

1930

"Explorations in the Highlands of Western Guatemala"

The Museum Journal (University of Pennsylvania), Vol. 21, No. 1,

pp. 41-72, eight photos

Philadelphia

[p. 51: petroglyph or painting at the entrance of a cave near the ruins of Chipal.]

Carot, Patricia

1980

"L'Occupation Prehispanique des Grottes de l'alta Verapaz"
Bulletin/Boletin, 2, p. 13-19. Mission Archaeologique et Ethnologique
Française au Mexique, Mexico, D.F.
[p. 15-16: petroglyphs & rock paintings in caves northeast of Copan, Guatemala].

Carranza, Jesus E.: see Elgueta

Cera, Claire

1980

"Hallazgo de Pinturas Rupestres en la Cueva de La Chepa, Chiapas." Bulletin/Boletin, 2, p. 7-13. Mission Archeologique et Ethnologique Francaise au Mexique. Mexico, D. F.

Ms. 1977

"Peintures rupestres prehispaniques au Mexique."

M.A. dissertation, University of Paris, I. Paris.

[Chap. 19 is devoted to Chiapas, with brief descriptions of the following sites: Cerro Naranjo, Cueva Cuatro Hachas, Cueva de la Media Luna, Nido de Aguilas, Cueva de la Chepa, sites in the Presa de Chicoasen, Canon del Sumidero, Nandzinbak, Cueva Ramecete, Soyatitan, Cima de la Cotorra, Lake Itzanohku, Lake Metzabok, Cerro de la Acabalna, Cueva de Golonton, Cueva de Joloniel. Chap. 20 discusses rock paintings in Yucatan, based primarily on Strecker Ms. 1976a, 1976b, 1976c.]

Chavez, Adrian I.

1973 "Escritura Antigua Descubierta."

Quezaltenango (3 pp.). [Guatemala].

1974 "Analisis Grafico de la Escritura."

Quezaltenango (1 p.)

[boulder with petroglyphs in the Museo A

[boulder with petroglyphs in the Museo Arqueologico of Chichicastenango, Guatemala].

Childe, V. Gordon

1950 "The Urban Revolution."

Town Planning Review, vol. 21, no. 1, pp. 3-17. University of Liverpool, England.

Clewlow, C. William, Jr.

"Introduction to the Study of Central American Rock Art," in Rock Art of East Mexico and Central America: An Annotated Bibliography, by Matthias Strecker, 1st ed., pp. i-vi. Monograph X, Institute of Archaeology, University of California, Los Angeles.

Clewlow, C.W. Jr., and Mary Ellen Wheeling

1978 Rock Art: An Introductory Recording Manual for California and the Great Basin. Occasional Paper 3.
Institute of Archaeology, University of California, Los Angeles.

Coe, Michael D.

1976. "Early Steps in the Evolution of Maya Writing," in

H.B. Nicholson, ed., Origins of Religious Art and Iconography in Preclassic Mesoamerica, pp. 107-122. University of California, Los Angeles. [pp. 118-119, fig. 14: rock relief at the Hunacab entrance, cave of Loltun, Yucatan.].

Coe, William R.

1967 "Tikal. A Handbook of the Ancient Maya Ruins" The University Museum,

University of Pennsylvania

[p. 84: rock sculpture along the course of the Maler Causeway, Tikal, Guatemalal

Conzemius, E.

1927- "Los Indios Payas de Honduras!"

1928 Journal de la Société des Américanistes de Paris, n.s., Vol. 19,

pp. 245-303; Vol. 20, pp. 253-360

Paris

[Vol. 19, p. 250: petroglyph called "Walpulban" by the Mosquito

Indians, in the River Platano, not far from the mouth of the River

Cuyamel.]

1929 "Die Rama-Indianer von Nicaragua"

Zeitschrift für Ethnologie, 59. Jahrgang 1927, pp. 291-362

Berlin 1929

[pp. 327-328: petroglyphs in the area around the spring of Río Punta

Gorda, as well as in Río Indio and Río Maiz.]

1932 "Ethnographical survey of the Miskito and Sumu Indians of Honduras

and Nicaragua''

Smithsonian Institution, Bureau of American Ethnology, Bulletin No. 106

Washington, D.C.

[p. 45: petroglyphs in the Rio Cocos, Honduras.]

Cordan, Wolfgang

1959 "Geheimnis im Urwald"

Düsseldorf/Köln (Diesterweg)

[pp. 132-134, 136-139, photo facing p. 97: Olmec rock carving of

Xoc, Chiapas, and excavations in its vicinity; cf. Ekholm-Miller 1973.]

1964 "Secret of the Forest"

[translation of the German version of 1959.] Doubleday & Co., Garden City.

Cottier, John W.

Ms. 1967

"Preliminary Archaeological Investigations at X'Kukican, Yucatan,

Mexico"

University of Alabama

[pp. 71, 81, 90-100, 104: paintings of hands and petroglyphs in the

cave of X'Kukican.]

Covarrubias, M.

1957

"Indian Art in Mexico and Central America"

New York

[Fig. 25: Olmec Petroglyph at Abaj Takalik, Guatemala:

Fig. 107: Early Maya petroglyph at Loltun Cave, Yucatan]

Culebro, C. A.

1939 "Chiapas Prehistórico. Su Arqueología"

Folleto No. 1. Oct. 1939

Huixtla, Chiapas

[p. 35: Delicias, Tonalá: "inscripciones en las rocas"; Ocuilapa, Tonalá: "Una roca de tres metros de altura con bajorrelieve figurando un caballero disfrazado se toro con astas y el rabo echado hacia la espalda y arriba de la cabeza."

p. 41: Amatenango, Mariscal: "altos dinteles enclavados en las rocas y figuras talladas a increible altura".]

Cuneo-Vidad, R.

1930 'Opinión del Etnólogo Peruano R. Cuneo-Vidad sobre nuetra Piedra Parada" (El Salvador)

> Revista del Departamento de Historia, Vol. 1, No. 4, pp. 45-47 San Salvador

Davis, Dave D.

1975 "Patterns of Early Formative Subsistence in Southern Mesoamerica,

1500-1100 B.C."

Man, Vol. 10, No. 1, pp. 41-59

[p. 45: refers to the Olmec petroglyphs at Xoc, Chiapas.]

DeAbate, John

1974 "A Key to the Interpretation of the Petroglyphs of the Orinoco," Proceedings of the Fourth International Congress for the Study of Pre-Columbian Cultures

of the Lesser Antilles, St. Lucia, 1973, pp. 57-64.

DeKorne, J. B.

"How to photograph rock art." 1970

El Palacio, vol. 77, no. 1. Museum of New Mexico, pp. 14-17.

Dillon, Brian

'Rock Art in Mesoamerican Boundary Definition." n.d.

"Guatemalan Rock Art: A Review of Research Problems" in 1982

Latin American Indian Literatures, 6 (1); Rock Art Reports.

University of Pittsburgh, PA.

Duby-Blom, Gertrude

Photos of rock paintings in the cave Ixtelha (Joloniel), Chiapas, n.d.

Archives, Na-Bolom, San Cristobal Las Casas (unpublished, except two

photos in Mercer 1975, figs. 2, 3).

Ekholm-Miller, Susanna

"The Olmec Rock Carving at Xoc, Chiapas, Mexico." 1973

> Papers of the NWAD, no. 32. Brigham Young University, Provo, UT. [The carving no longer exists, having been hacked off the rock face

sometime between 1968 and 1972].

"Xoc: an Olmec Rock Carving in the Rio Jatate Area, Chiapas, Mexico." n.d.

Paper read at the XXXIX International Congress of the Americanists,

Lima. Peru (to be published in the Actas).

Elgueta, Manuel G.

1880

in the Guatemalan newspaper "El Bien Público"

(1897)

(reprinted in: Carranza, J. E. 1897; "Un pueblo de los Altos. Apuntamientos para su Historia." Totonicapán) [Carranza 1897, p. 55: petroglyphs in the cave of K'axtum, Muchulik, between Pakahak and Paxukukab, in the vicinity of Totonicapán, Guatemala (according to Termer 1930:415-416).]

Farrington, William D.

1896

"Carved Rocks on the Mosquito Shore"

The American Antiquarian, Vol, XVII, pp. 325-328

[pp. 327-328: petroglyphs of Chiriqui, Panama; Rio Mico, Nicaragua;

Plantain River (Río Plátano), Honduras.

p. 326 (drawing): petroglyphs at Walpulbun, Río Plátano, Honduras.]

Ferdon, Edwin N., Jr.

1953

"Tonala, Mexico; An Archaeological Survey" Monographs of the School of American Research, No. 16 Santa Fe, New Mexico

[pp. 91-92, 94, Plate 23: petroglyphs at Tonala, Chiapas.]

Fewkes, J. Walter

1903

"Prehistoric Porto Rican Pictographs"
American Anthropologist, N.S., 5, pp. 441-467
[pp. 445-446: similarities between the petroglyphs in Puerto Rico and those in Chiriquí, Panama.]

1907

"The aborigines of Porto Rico and neighboring islands"
25th Annual Report of the Bureau of American Ethnology to the
Secretary of the Smithsonian Institution. 1903-04, pp. 1-220.
Washington, D.C.
[pp. 151-152 = Fewkes 1903:445-446.]

Galicia, Remberto I.

1950

"Petrograbados en una gruta a orillas del Torola"

Anales del Museo Nacional "David J. Guzman", Tomo 1, No. 2, pp. 65-66

San Salvador, Cuzcatlan, El Salvador
[petroglyphs in a cave on the river Torola, Dept. of Morazan.]

Gann, Thomas

1924

"In an Unknown Land"

New York

[p. 234: petroglyphs in the cave of Loltún, Yucatán.]

1926

"Ancient Cities and Modern Tribes: Explorations and Adventure in Mayan Lands"
London

[pp. 93, 98-99: petroglyphs in the cave of Loltún, Yucatán.]

García-Bárcena, Joaquín

1976

"Pinturas y Petroglifos" (in the Abrigo de Santa Marta, Chiapas) in: "Excavaciones en el abrigo de Santa Marta, Chis. (1974)" Informes, Departamento de Prehistoria, No. 1, pp. 56-59 Instituto Nacional de Antropología e Historia México, D.C.

García Salas, José Mariá: see Urrutia

García Soto, J. Mario

1969

"Geografía General de Chiapas"

Mexico, D.F.

[p. 117: rock paintings in the "gruta de Tenán", district of Comitan p. 286: "En terrenos de la finca cafetalera Muxbal, Unión Juárez, hay grutas con bellas pinturas en las paredes laterales casi en el límite guatemalteco."]

Girard, Rafael

1969a

"La Misteriosa Cultura Olmeca"

3a. edicion.
 Guatemala.

[pp. 27-28, photo 18: "roca con tres cavidades hemisféricas" (Finca San Antonio, jurisdicción de La Gomera, <u>Guatemala</u>). "Por su posición al pie del montículo central...puede presumirse que se trata de un altar."

1969b

"Descubrimineto reciente de culturas 'pre-olemcas' en Guatemala" Proceedings of the 38th International Congress of Americanists. Stuttgart-München, 1968, Vol. I, pp. 203-213. Munich.

[p. 205, Fig. 8; p. 206 = Girard 1969a, pp. 27-28, photo 18.]

Gordon, George Byron

1898

"Caverns of Copan, Honduras"

Memoirs of the Peabody Museum of American Archaeology and

Ethnology, Harvard University, Vol. 1, No. 5

Cambridge, Massachusetts

(reprinted in: Revista del Archivo y Biblioteca Nacionales de Honduras,

Vol. X, 1932)

[p. 141: statactite carved into a rude likeness of a human head.]

Grant, Campbell

1967

Discussion of appropriate methods of recording rock paintings. Man (N.S.), Vol. 1, London 1966, pp. 104, 559-560.

Greene, Merle, Robert L. Rands, and John A. Graham

1972 ''Maya Sculpture from the Southern Lowlands, Highlands, and Pacific Piedmont'' Berkeley

Gussinyer, Jordi

"Pinturas Rupestres de Chiapas: El Abrigo Juy-Juy"
Revista de la Universidad Autónoma de Chiapas, Vol. I, No. 2,
pp. 79-94 (eight photos)
Tuxtla Gutiérrez, Chiapas
[discusses rock paintings of two sites in the vicinity of Chicoasén,
Chiapas: abrigo Juy-Juy, abrigo "Los Monos".]

Guthe, C. W.

"Report on the excavations at Tayasal" (Guatemala)
Carnegie Institutions of Washington, Yearbook No. 20, pp. 364-368
[p. 365: petroglyphs.]

Habel, S.

"The Sculptures of Santa Lucia Cosumalwhuapa in Guatemala. With Account of Travels in Central America and on the Western Coast of South America." Smithsonian Contributions to knowledge, Vol. XXII Washington, D.C. [references to petroglyphs of Cotzumalhuapa (Bilbao) on pp. 23-24]

Haberland, Wolfgang

1954- "Apuntes sobre petrograbados de El Salvador"

1956, Communicaciones del Instituto Tropical de Investigaciones Científicos

de la Universidad de El Salvador

Año 3, No. 4, Dic. 1954, pp. 167-171

Año. 5, Nos. 2/3, Abr./Sep. 1956, pp. 95-96

Año 8, Nos. 3/4, Jul./Dic. 1959, pp. 23-25 (+ 11 figures)
[includes "Los Petrograbados del Rio Titihuapa", "La Cueva del Toro" (petroglyphs, partly in imitation of Maya glyphs). "Los Pictograbados de Siguenza", "Piedra de la Luna" (petroglyphs),
"Petrograbados de la Cueva del Cerro El Carbón", "Los fierros de Guatajiuga" (petroglyphs, possibly of post-Hispanic origin).]

"Archäologische Untersuchungen in der Provinz Chiriquí, Panama"
Acta Humboldtiana. Serie Geographica et Ethnographica, No. 3
Wiesbaden
[p. 2, Pl. XIX a,b; p. 33, Pl. XXII a: petroglyphs in Valle de Santa Clara and Valle de Cotito, and in the vicinity of La Concepción (spirals).]

"Ometepe 1962-63"
Archaeology, Vol. 16, No. 4, Dec. 1963, pp. 287-289
[p. 288, photo: petroglyphs of Boulder 4, Corozal Viejo, Ometepe Island, Nicaragua; includes the engraving of a stylized human figure not depicted in Haberland 1968.]

- ''Neue archaologische Ergebnisse in Nicaragua''
 Umschau in Wissenschaft und Technik, No. 20, 1964, pp. 622-625
 Frankfurt a.M.
 [p. 623, photo 1: petroglyph of El Corozal III (a drawing of this engraving is published in Haberland 1970, p. 108, Fig. 19d).]
- "Corozal Viejo. Eine Felsbildergruppe auf Ometepe, Nicaragua"
 Tribus (Linden-Museum, Stuttgart), No. 17, August 1968, pp. 41-50
 (eight illustrations including one map)
 Stuttgart
 [petroglyphs of Corozal Viejo (Om-38), island of Ometepe, Lake of Nicaragua.]
- "Felsbilder von Ometepe, Nicaragua"
 Tribus (Publications of the Linden-Museum, Stuttgart), No. 19,
 November 1970, pp. 97-116 (22 illustrations including one map)
 Stuttgart
 [petroglyph sites on the island of Ometepe: Tirejeta (Om-21), La
 Palma I (Om-23), La Palma II (Om-24), El Cairo I (Om-26), El
 Cairo III (Om-27), La Fuente (Om-29), Pulman (Om-31), El Corozai
 I (Om-35), El Corozal III (Om-37). Some of the petroglyphs are
 related by subject matter to the large stone sculptures of the same
 area.]
- 1972 "The Cave of the Holy Ghost"
 Archaeology, Vol. 25, No. 4, October 1972, pp. 286-291
 [paintings in the Cueva de Espírito Santo near Corinto, El Salvador.]
- "La Cueva del Espíritu Santo"
 Anales del Museo Nacional 'David J. Guzman', No. 49, pp. 93-106
 San Salvador, El Salvador
 [Spanish translation of the 1972 article, and additional notes by editor.
 The paintings in the cave are still clearly visible contrary to the statement in the notes; they were photographed once again by Haberland in 1977 (Haberland, personal communication).]
- "Frühe Funde in Zentralamerika"

 Hamburgs Museum, July 1977, pp. 2-3

 Hamburg

 [reference to the paintings in the cave "Espíritu Santo," Corinto,
 El Salvador.]

Harte, Eva M. 1960

"Petroglyphs in Panama"
Panama Archaeologist, Vol. II, No. 1, 1949-1950, pp. 57-69
[general remarks on the nature and possible meaning of the petroglyphs. Figs 11-13: illustrations of the petroglyphs of Caldera, Concepción, El Volcan, Remedios, San Felix (Chiriqui); Sona

(Veraguas); La Pintada, Sitio Conte, El Valle (Cocle); Bejuco, Cabuya (Panama).]

Harte, Neville A.

"Preliminary report on petroglyphs of the republic of Panama" 1960 Panama (privately published)

1961 "Petroglyphs of Panama, an Introductory Study" Panama

"Panorama of Panama Petroglyphs" n.d. Panama

Hartmann, C. V.

1901 "Archaeological Researches in Costa Rica" The Royal Ethnographical Museum in Stockholm Stockholm

> [p. 41, Pl. 15, Figs. 1-3: hacienda of Williamsburg, near Columbiana Station.

Fig. 1: boulder fashioned into "something of human shape"

Figs. 2-3: petroglyphs

p. 186, Fig. 479: upright stone with petroglyphs in the Valley of Orosi (spirals and scrolls).]

Hatt, Robert T. et al.

"Faunal and Archaeological Researches in Yucatan Caves" 1953 Cranbrook Institute of Science, Bulletin No. 33

Bloomfield Hills, Michigan

[Part 1, p. 21; Part 2, Pl. 1; Part 5, Pl. 2, Fig. 2: petroglyphs in the cave Spukil

Part 5, Pl. 2, Fig. 1: petroglyphs in the cave of Loltún.]

Heine, Wilhelm

"Wanderbilder aus Central-Amerika" 1857

Leipzig

[p. 181: petroglyphs ("sculptures") at the entrance of a large cave near the village of Guaximala, Nicaragua.]

Helbig, Karl

1956a "Antiguales der Paya-Indianer und die Paya-Indianer von Nordost-

Honduras"

Beiträge zur mittelamerikanischen Völkerkunde (Hamburgisches Museum für Völkerkunde und Vorgeschichte) III (40 pp., 16 photos, 43 drawings, three maps)

Hamburg

[describes and illustrates various petroglyphs in the Dept. of Colon. p. 9. Fig. IV; Pl. 1, Photo 2; Pl. 2, Photo 8: petroglyphs on a stone at Antigua, Guatemala, in the vicinity of Río Ojo de Agua, effluent

of Río Grande (Sico).

pp. 16, 19-20, Fig. XI; Pl. 1, Photo 5; Pl. 2, Photo 10; Pl. 3, Photo 11: 'Walpurban Tara' (boulder with petroglyphs in the Río Plátano)

p. 16; Pl. 2, Photo 9: "Walpurban Sirpe" (boulder with petroglyphs in the Río Plátano).]

1956b "Prähistorica in Honduras"

Die Umschau in Wissenschaft und Technik, 56. Jahrgang, Heft 2, pp. 692-695

Frankfurt a.M.

[p. 693, Bild 1 (photo): petroglyph, "Walpurban Sirpe," Río Plátano.]

Hellmuth, Nicholas M.

"Preliminary Report on Second Season Excavations at Yaxhá, Guatemala" (mimeographed report)

New Haven, Connecticut (reprinted in Katunob, Vol. VIII, No. 4, 1972, pp. 39-49, 92-97)

[curvilinear petroglyphs on bedrock outcrop about 200 m. SE of Plaza C. A portion of rock from this site bearing engravings was reused for the base of Yaxhá Stele 6. (The stela bears a LC-date of 9.3.?.?.?).]

"Maya Archaeology, Tikal Copan Travel Guide"
Guatemala
[p. 89: photo of petroglyphs at Yaxha, Guatemala
pp. 86-88: Yaxha Stela 6 whose base was quarried from the petroglyph site
pp. 114-115: Bilbao Monument 21 (petroglyph).]

Hernandez Reves, Carlos, Ed.

1973 "III Simposio Internacional Americano de Arte Rupestre"

Mexico, D.F.

[pp. 55-58: El Arte rupestre en Nicaragua. Ponente: J. Matilló Vila.]

Hewen, Loring

Ms. n.d.

Unedited notes on his archaeological investigations in Yucatan in the Middle American Research Institute, New Orleans
[They include the following note: "Gruta - no name. On Yaxcaca
(Yaxcaba?) - Tabi road about 6 k. west of former. Small, dry cave.
Two walls and ceiling have many pictographs, some superimposed.
Floor mostly deep in dust. In neighbourhood are several shapeless mounds...Present: Fr. Montague, two laborers, Pres. Pueblo, numerous others. Jan. 26, 1966. 2nd visit similar."

Hildeberto María, Hno. (= Matilló Vila, Joaquín)

1958- "El arte rupestre en Nicaragua" 1959 Nicaragua Indígena, Organo del Instituto Indigenista Nacional, 2. época, 19-20, marzo-junio 1958, pp. 15-30; 22, sept.-oct. 1958, pp. 27-33; 23, nov.-dic. 1958, pp. 5-10; 24-25, enero-abril 1959, pp. 5-24 (21 figs.)
Managua

in: Nicaragua Indígena, 2. época, 37, jul.-dic. 1963, pp. 17, 33

Managua
[two photos showing engravings in the cave of Montelimar.]

1965 "Estas piedras hablan. Estudio preliminar del arte rupestre de Nicaragua"
224 pp. with numerous photos and drawings

224 pp. with numerous photos and drawings Managua

[With the exception of the rock paintings of "La Serpiente" (p. 95), all sites discussed in this book bear petroglyphs.

p. 93-120: petroglyphs and rock paintings in the Dept. of Managua

p. 95: "La Serpiente Emplumada" (Laguna de Asosoca - Lago de Nihapa/Nijapa)

p. 97: "Las Piedras de Chichihualtepe"

p. 101: "El Cacique" (Finca San José, near Los Brasiles)

p. 105: "La Piedra Pintada de Montelimar," Quebrada de la Gallina (vicinity of San Rafael)

p. 106: "La Pared de Las Serpientes" (Finca Borgoña, in the vicinity of Ticuantepe)

p. 112: "Petroglifo de La Zorza" (Finca Las Enramadas, in the vicinity of Ticuantepe)

p. 113: "Petroglifo de Las Torres" (near San Cayetano)

pp. 121-166: petroglyphs in the Departamento de Carazo

p. 121: "El Retablo de 'El Guiste"

p. 127: "Retablos de El Acetuno" (Finca, near Diriamba)

p. 136: "La Cueva de La Bruja" (Finca La Seca)

pp. 143-154: petroglyphs at the River Amayo

p. 144: "Petroglifos del Paso de Las Matronas"

p. 147: "Petroglifo de la Poza del Mero"

p. 151: "Petroglifo de las Tres Pocitas"

p. 155: "Petroglifo de 'El Jícaro'" (near Jinotepe)

p. 158: "Petroglifo de Las Pilas" (near San Marcos)

p. 161: "Petroglifos de la Finca San José" (near San Marcos)

pp. 167-173: petroglyphs of Chontales ("de Amerrisque o de sus cercanías o de las lomas de Chont.")

pp. 174-182; petroglyphs in the Departamento de Estell

p. 174: "Petroglifos de 'Las Pintadas"

p. 178: "Petroglifos del Parque de Estelf"

p. 180: "Petroglifos de Las Animas" ("cerro de Las Animas, al oriente de Estelí")

pp. 183-187: petroglyphs in the Departament de Jinotego

p. 183: "La Piedra de La Cruz" (Finca Los Melinales, some 15 km. from Yalí)

pp. 188-189: petroglyphs of Río Mico

pp. 190-196: petroglyphs in the Dept. of Matagalpa

p. 190: "El Santuario de Los Venados" (Quebrada de Chaguitillo)

p. 196: "Petroglifos de Apalili"

pp. 197-205: "Petroglifo de Cailagua", Dept. of Masaya (drawings of these petroglyphs were already published by Squier 1851-1854, Bancroft 1875).]

"El Muerto, Isla Santuario, Estudio de su arte rupestre"
Estas Piedras Hablan, Vol. II, 71 pp. (two maps, 53 photos, five tables)
Managua

[pp. 23-31: "Petroglifos ribereños de la punta oriental"

pp. 31-32: "Petroglifos ribereños de la costa norte"

pp. 33-48: "Plazoleta Central"

Petroglyphs of this island were first published by Bovallius 1886/87; he called the island "Ceiba.")]

"Ometepe. La isla de los círculos y de las espirales"

Mundo Hispánico, Año XXII, No. 254, Mayo 1969, pp. 33-37 (13 photos)

Madrid (Ediciones Iberoaméricanas)

[At least three of the accompanying photos show petroglyphs from outside of Ometepe.]

''Ometepe. Isla de Círculos y Espirales''
Estas Piedras Hablan. Vol. III, 214 pp. (numerous photos, tables, three maps)

Centro de Investigaciones Rupestres

Managua, Nicaragua

[pp. 70-76: "Petroglifos de la Hacienda Punta Gorda"

- (1) Playa
- (2) Loma

pp. 77-122: "Petroglifos de la Hacienda Magdalena"

- (1) cercanías de la Casa-Hacienda
- (2) Quebrada de Balgues
- (3) Potrero del río
- (4) Potrero San Lucas
- (5) Potrero Grande (Zona Balgues, Zona Pulman, Zona Oriental)
- (6) El Trigal
- (7) El Sitio (includes Potrero de El Mójon)
- (8) Cafetal San Eustaquio

pp. 123-149: "Petroglifos de las Cuchillas"

- (1) cercanías de la casa del Sr. Castillo
- (2) platenal del Sr. Castillo
- (3) casa del Sr. Aleman
- (4) propiedad del Sr. Mairena
- (5) propiedad del Sr. Hernandez

pp. 150-151: "Petroglifos en la Hacienda La Palmera"

(cercanías de la casa; cafetal; Ojo de Agua; platenal, hacienda)

pp. 152-153: "El Socorro"

pp. 154-157: "Finca El Porvenir" (Ojo de Agua; camino a Mérida; El Chaguital)

pp. 158-174: "Petroglifos de San Ramón y Tichana"

pp. 174-187: "otros paraderos rupestres" (towards the east of Madera)

- (1) La Fuente
- (2) La Palma
- (3) Corozal Viejo; Corozal, adentro
- (4) Finca del. Sr. Ocón
- (5) Finca La Primavera

Holmes, William H.

1888 "Ancient Art of the Province of Chiriquí, Colombia"

6th Annual Report of the Bureau of Ethnology to the Secretary of the Smithsonian Institution (1884-85)

Washington, D.C.

[pp. 21-22: petroglyphs in Chiriqui which now forms part of <u>Panama</u>. Holmes pictures in Fig. 5 (p. 22), the southwest face of the "piedra pintal" at Caldera, near David (sketch made by McNiel).]

Hughes, P.

1970 "How to make rubbings of rock art"

El Palacio, Vol. 77, No. 1 Museum of New Mexico pp. 18-24

Ifler, Herbert

1979

Photo of rock relief at Cueva del Mono, Lago Miramar, Lacandonia, Chiapas, Mexico. Mexicon, Vol. I, Nr. 4, p. 41. Berlin

Jenkins, Jorge M.

1972

"Arqueologia del Nicaragua zona del Noro-Este"

Terra Ameriga (Rivista Trimestrale di Americanisti), No. 26-28.

Anno VIII, Sept. 1972, pp. 31-35

Genoa

[p. 33: 25 petroglyphs at Isulibila, valley of Santa Fé, on the bank of Río Coco or Wanks

pp. 31-33: three photos.]

Jenkins, Jorge M. and Gianfranco de Stefano

1972 "Petroglifi del Nicaragua"

Terra Ameriga (Rivista Trimestrale di Americanisti), No. 24-25, Anno VII, pp. 17-18

Genoa

[petroglyphs in the vicinity of Hacienda Dolores, Comarca de las

Angosturas, municipio Villa Somoza, Dept. of Chontales (two photos).]

Jiménez, Tomás Fidias

1959 "Reflecciones sobre las inscripciones rupestres hundidas en las aguas de Lago de Guija"

Actas del XXXIII Congreso Internacional de Americanistas, Vol. 2, pp. 250-254

San José, Costa Rica

[petroglyphs on the island of Igualtépec, lake of Guija, El Salvador.]

'Reflectiones sobre las Inscripciones Hundidas en el Lago Guija' Anales del Museo Nacional "David J. Guzman", Vol. IX, 1959-60, No. 33-34, pp. 11-15 (+ seven pages of photos and maps) San Salvador
[16 photos showing the petroglyphs, two of which were already published in Jiménez 1959.]

"Piedras de Tacitas en El Salvador"

Anales del Museo Nacional "David J. Guzman", Vol. X, 1961-62, No. 35-36, pp. 13-20 (= six pages photos and maps)

[seven rocks with basins, "Ruinas de Puníat," at the intersection of latitude 13°28' with longitude 89°14'.]

Joesink-Mandeville, L. R. V. and Sylvia Meluzin

"Olmec-Maya Relationships: Olmec Influence in Yucatán"
in: H. B. Nicholson, ed., "Origins of Preclassic Art and Iconography
in Preclassic Mesoamerica," pp. 87-105
University of California, Los Angeles
[pp. 100, 101, Fig. 17: rock relief at the Hunacab entrance of the
cave of Loltún, Yucatán.]

Jones, Tim E.H.

1969 "Problems in Recording Rock Paintings in the Precambrian Shield"
Proceedings of the 38th International Congress of Americanists,
Vol. 1, pp. 109-116, Munchen

Joyce, Thomas A.

"Central American and West Indian Archaeology"
London (new edition, New York 1971)
[pp. 53, 55, Fig. 8: rock carving, Ceiba Island (after Bovallius 1886); rock painting near Managua (after Squier 1851), Nicaragua.
Joyce assumes that they both represent the same subject (plumed serpent).]

Kennedy, William Jerald

1968 "Archaeological Investigations in the Reventazon River Drainage Area,
Costa Rica"
Dissertation (University of Michigan microfilm)

"Petroglifos en la Cuenca del Drenaje del Río Reventazon, Costa Rica" Ministerio de Transportes. Instituto Geografico Nacional. Informe Semestral. Julio a Dic. 1970, pp. 49-99 (one map, two tables, 50 figures, mostly photos).

San José

[p. 56: Finca Angostura

pp. 57-62: Finca Aquiares

pp. 63-64: Finca Azul

pp. 65-68: vecindades de la laguna Bonilla cerca de Peralta

pp. 69-71: cimarrones de Peralta

p. 72: Finca del Sr. Beeche en el Descanso

pp. 73-74: pueblo de Guayabo

pp. 75-81: propiedad del Instituto Interamericano de Ciencias Agrí-

colas, en las afueras de Turrialba

pp. 82-86: Finca Isabel

pp. 87-88: Finca Navarro (Rosemont Estate)

p. 89: Finca Nájera

p. 90-91: cercanías de Platanillo

pp. 92-93: camino a la colonia Pejibaya

pp. 94-96: pueblo de Pacayitas.]

1971- "Comparación de algunos diseños de petroglifos costarricenses con las

1972 de areas adyacentes"

Revista Dominicana de Arqueología y Antropología; julio-dic./enero-junio 1971-72, Año II, Vol. II, No. 2/3, pp. 50-67.

Universidad Autonoma de Santo Domingo, Facultad de Humanidades

1973 "A Comparison of Certain Costa Rican Petroglyph Designs with Those from Adjacent Areas"

Proceedings of the Fourth International Congress for the Study of Pre-Columbian Cultures of the Lesser Antilles, pp. 47-56 (one map, one table, 21 figures)

Gainesville. Florida

[Figs. 1-2, 4-11, 14, 17-18, 20: petroglyphs, Costa Rica

Figs. 3, 12-13, 19, 21: petroglyphs, Panama

Fig. 3: Remedios

Fig. 12: Caldera, Chiriqui

Fig. 13: Volcan area, Chiriqui

Fig. 19: Sona, Veraguas

Fig. 21: Río Mona area, Province of Panama.]

Kilmartin, Jo

"Report on the survey and base-map of Chichen Itzá, México" Carnegie Institution of Washington, Yearbook 23, pp. 213-217 Washington, D.C.

[refers to a petroglyph or rock sculpture in Chichén Itzá, <u>Yucatán;</u> after Ruppert and Denison 1943.]

King, Jaime Litvak

1976 ''Mesoamerica''

American Antiquity, Vol. 41, No. 2, p. 224 [six sites with rock art discovered by Reyes Mazzoni in Honduras.]

Kirchhoff, Paul

'Mesoamerica, sus limites geograficos, composicion etnica y caracteres culturales '' in Acta Americana, vol. 1, no. 1: 92-107.

Krickeberg, Walter

1949 "Felsplastik und Felsbilder bei den Kulturvölkern Altamerikas mit besonderer Berücksichtigung Mexicos", Vol. I Berlin

"Bemerkungen zu den Skulpturen und Felsbildern von Cotzumalhuapa"
Miscellanea P. Rivet, Octogenario Dictata 1, XXXI Congreso Internacional Autónoma de México, pp. 495-513
México, D.F.
[discussion of sculptures and petroglyphs of Santa Lucía Cotzumalhuapa (Bilbao), Guatemala.]

1960 'Altmexikanische Felsbilder''
Tribus, No. 9:172-184 Stuttgart

''Observaciones acerca de las Esculturas y Monumentos de Cozumalhuapa''
Antropología e Historia de Guatemala, Vol. XIII, No. 2, pp. 3-13
Instituto de Antropología e Historia Guatemala
[translation of Krickeberg 1958.]

"Felsbilder Mexicos als historische, religiöse und Kunstdenkmäler"
(Felsplastik und Felsbilder bei den Kulturvölkern Altamerikas, Vol. II)
Berlin
[sums up and reviews on pp. 7-10 Thompson 1897 (cave of Loltún,
Yucatán, Maler 1901 (Lago Pethá, Chiapas), Maler 1903 and
Müllerried 1927 (Planchón de las Figuras, Chiapas).]

Krieger, H.W.

1929 "Archaeological and Historical Investigations in Samana, Dominican Republic" Smithsonian Institute, U. S. National Museum, Bulletin 147, Wachington, D.C. Pl. 6, Fig. 3.

Lange, Frederick W.

"The Area Connecting the Río Sapoa with the Bay of Salinas" in: Lange, F. W., ed., "An Archaeological Survey of the Río Sapoa Valley: Report on a Preliminary Season of Archaeological Research

in Northwestern Guanacaste Province, the Republic of Costa Rica, Spring 1969", pp. 219-247 (mimeographed paper) (Field research conducted as part of the Central American Field Program of the Associated Colleges of the Midwest. Ibero-American Studies Program, University of Wisconsin) Chicago

[pp. 221, 222, Fig. 29 (drawing): RSVP-69-V-36; petroglyph carved in the stone face of the north side of the Quebrada Tigre. pp. 223, 229, Fig. 31 (photo): RSVP-69-V-43; on the first hill south of La Cruz are "at least a dozen petroglyphs."

Lardé y Larín, Jorge

"Indice provisional de los lugares del territorio salvadoreño..."

Revista de Etnología, Arqueología y Lingüistica, Vol. I, pp. 213-221
San Salvador

"Los petrograbados de Yologual"
Revista del Ministerio de Cultura, Vol. VI, No. 21-22, pp. 197-198
San Salvador
(reprinted in Anales del Museo Nacional "David J. Guzman," Vol. II,
No. 6)
San Salvador, Cuzcatlan, 1951
[petroglyphs in the hacienda of Yologual, at the volcano of Conchagua,
about 9 km. south of La Unión, El Salvador: "figuras zoomorfas...
esculpidas en la roca...en bajo relieve"

"Indice provisional de los lugares del territoro salvadoreño en donde se encuentran ruinas o otros objectos de interés arqueológico (Apuntes de Investigacion)"

Anales del Museo "David J. Guzman", Vo. 1, No. 1, pp. 44-50

San Salvador, Cuzcatlan, El Salvador

[The author mentions possible petroglyphs or rock paintings under the following headings:

13. Belén. Cantón de Metapán, Depto. de Santa Ana; está al S. y cerca del principio del Guija... No lejos de alli está la isla de Ipaltepeque, con...numerosos petroglifos.

27. Casitas Blancas. ... al. N. del Corobán... al NNE de Gotera, Depto. de Morazán;...roca... (con) dibujos indianos.

35. Chinameca. Pueblo del Depto. de La Paz; en su jurisdicción está una roca con petroglifos indianos. (Note: the "petroglyphs" are in reality red and white paintings; cf. Longyear 1944:78).

42. Conacaste (El). Cantón de la jurisdicción de Coatepeque, Depto. de Santa Ana; en el ... (río) de los Milagros...en cuyas paredes hay...figuras indianas grabadas en la roca.

44. Corinto. Pueblo del Depto. de Morazán; allí cerca está una cueva con...dibujos...precolombinos.

45. Corobán. Cerro al NE de Gotera, Depto. de Morazán...en la parte norte hay una roca con dibujos...

- 46. Cotei. Cerro de la jurisdicción de Quetzaltepeque, Depto. de Chalatenango; roca con petroglifos indianos.
- 47. Cueva (La). La de Corinto.
- 48. Cueva Pintada. cerca de Estanzuelas, Depto. de Usulután; dibujos precolombinos.
- 54. Ermitaño (El). Cantón de El Ocotal de Dulce Nombre de María, Depto. de Chalatenango; en la pared exterior existen manos rojas y otras figuras.
- 55. Espíritu Santo. Cueva cercana a Corinto, Depto. de Morazán; dibujos indígenas.
- 56. Fierros (Los). Poza al W. de la villa de Guatajiagua, Depto. de Morazán; roca con petroglifos.
- 57. Fraile (El). Roca esculpida en jurisdicción de Arcatao, Depto. de Chalatenango.
- 58. Fraile (El). Poza en el río Lempa, jurisdicción de Atlempa-Mazahua, Depto. de Santa Ana; roca con bajo relieve.
- 59. Garrucha (La). Cueva de Estanzuelas, Depto. de Usulután). dibujos prehispánicos.
- 64. Huehuechos (Los). Cerro en Cacaopera, Depto. de Morazán; roca con una culebra y dos leones grabados.
- 80. Milagros (Los). Río del cantón de Conancaste, de la jurisdicción de Coatepeque (Santa Ana); cerca del una roca con grabados indianos.
- 94. Piedra Herrada. Roca de la jurisdicción de Comazahua, Depto. de La Libertad; petroglifos.
- 95. Piedra de Santiago. La misma Piedra Herrada.
- 96. Piedras Pintadas. Piedras con pinturas cerca de Sesori (Depto.
- de San Miguel), y en jurisdicción de Estanzuelas (Depto. de Usulután).
- 130. Yamabal. A 1 km. al N. de ese pueblo, Depto. de Morazán, hay una roca con dibujos indianos.
- photo, facing p. 44: petroglyph on the island of Igualtepeque (Ipaltepeque). (Another photo of the same petroglyph was published by Sapper 1924, Fig. 13.)]
- 'Región Arqueológica de Chalchuapa''
 Anales del Museo Nacional ''David J. Guzman,'' Vol. II, No. 6, pp. 53-56
 San Salvador, Cuzcatlan, El Salvador
 [facing p. 54: map (made by Stanley H. Boggs)
 p. 56: petroglyphs of Las Victorias.]

Laucer, F.A. 1972

"Pintura Repestre y Petrogilfos en Santo Domingo" Universidad Autonoma de Santo Domingo, Vol CXLVII

LeBaron, J. Francis

1912

"Description of a stone ruin in eastern Nicaragua, with notes on the location of other ruins in Central America"

Records of the Past, Vol. II, pp. 217-222

Washington, D.C.

[includes the description of a small ceremonial site with a petroglyph on the Prinzalpoca River (according to Strong 1935:167).]

Lee, Thomas A., Jr.

1969

"Cuevas Secas del Río La Venta, Chiapas: Informe Preliminar" Antropología e Historia de Guatemala, Vol. XXI, No. 1-2, pp. 23-37 (one map, eight photos)

Guatemala

[p. 25, Fig. 3 (photo): rock paintings in the "Cueva Cuatro Hacha," "en un recorte del acantilado suroeste, en la margen derecha del Río La Venta, como a una milla río arriba del sendero que conduce el Río San Vicente."

p. 29, Fig. 9 (photo): rock paintings in the "Cueva de la Media Luna," "en el cañon de La Venta, al norte de Cintalapa....a unos 500 metros de altura sobre un viejo cauce del río, que ahora corre cerca de 70 metros más al sur."

Lines, Jorge Agustín

1953

"Taxonomía de la Arqueología de Costa Rica"
Universidad de Costa Rica
San José
[p. 49: petroglyphs - cf. Kennedy 1970:56, 87, 97.]

Lines, Jorge Agustín et al.

1965a

"Anthropological bibliography of aboriginal Panama"
Tropical Science Center, Occasional Papers, No. 2
San José

196**5**b

"Anthropological bibliography of aboriginal Nicaragua" Tropical Science Center, Occasional Papers, No. 3 San José

1965c

"Anthropological bibliography of aboriginal El Salvador"
Tropical Science Center, Occasional Papers, No. 4
San Jose

1966

"Anthropological bibliography of aboriginal Honduras" Tropical Science Center, Occasional Papers, No. 5 San Jose

1967a

"Anthropological bibliography of aboriginal Guatemala-British Honduras" Tropical Science Center, Occasional Papers, No. 6 San José 1967b "Anthropological bibliography of aboriginal Costa Rica"
Tropical Science Center, Occasional Papers, No. 7
San Jose

Linne, S.

"Darien in the Past. The Archaeology of Eastern Panama and North-western Colombia"

Göteborgs Kungl. Vetenskaps-och Vitterhets-Samhölles Handlingar.

Fente Földen, Ser. A, Vol. 1, No. 3

Göteborg

[pp. 86, 87, Fig. 19A (photo): petroglyph on the northern side of the island of Contadora.]

Lizardi Ramos, Cesar

1971 ''Rito Previo a la Decapitacion en el Juego de Pelota''
Estudios de Cultura Nahuatl, Vol. 9, pp. 21-46.

INAH. Mexico. D. F.

[p. 25: mentions Maya rock paintings in a cave (Ch'on) south of Oxkutzcab, Yucatan, partially documentated by Elias Coba. A comprehensive documentation and study by Peter Schmidt of these polychrome paintings including hieroglyphs will be published in M. Strecker (Ed.), in preparation: "Rock Art in Caves of the Municipio of Oxkutzcab, Yucatan'

Longyear, John M.

"Archaeological Investigations in El Salvador" (with an appendix by Stanley H. Boggs)

Memoirs of the Peabody Museum of Archaeology and Ethnology.

Harvard University, Vol. IX, No. 2.

Cambridge, Massachusetts

[p. 14: rock paintings in the cave of El Ermitaño, jurisdicción of Dulce Nombre de María, Dept. of Chalatenango.

p. 17: engravings (called pictographs by author) on boulder at Las Victorias, Chalchuapa Zone, Dept. of Santa Ana.

p. 21, Plate XIII, Photo 3/6: petroglyphs on the island of Igualtepeque, Lake Guija.

pp. 75-81: Appendix D. Site List (includes sites already listed in Lardé y Larín 1926, and Lothrop 1926).

p. 76: Dept. of La Libertad

- Piedra Herrada, Piedra de Santiago, or Chiltiupan. Rock in jurisdicción of Comasagua, 16 km. southwest of Santa Tecla, on Finca El Penon; bears petroglyphs.
- Piedra Pintada. On Hacienda San Fernando, about 12 km. from San José Villanueva, south of Santa Tecla. Petroglyphs with traces of red paint in some carvings. Illustrated by Sol 1930.

- p. 78: Dept. of La Paz
- Chinameca. Rock paintings in jurisdiction of San Francisco Chinameca, 3 km. south of the town.

11

- p. 78: Dept. of Morazán
- Casitas Blancas (see Lardé y Larín 1950)
- Corinto
- Espíritu Santo
- Fierros
- Huehuechos
- Las Labranzas. Rock with petroglyphs near Cacaopera.
- p. 80: Dept. of Santa Ana
- Belén (see Lardé y Larín 1950)
- Conocaste
- Fraile
- Potosí. Rock paintings (?) on Finca 20 km. east-southeast of Santa Ana.
- p. 80: Dept. of Usulutan
- Berlin. Petroglyphs (destroyed)
- Cueva Pintada (see Lardé y Larín 1950)
- Ereguaiquin. Cave with petroglyphs (?).]

Lothrop, Samuel K.

- "Tulum. An Archaeological Study of the East Coast of Yucatán" Carnegie Institution of Washington, Publication No. 335
 Washington, D.C.
 - [pp. 131-133: petroglyphs in the cave of Tancah, Quintana Roo.]
- "Lista de sitios arqueologicos en El Salvador"

 Revista de Etnología, Arqueología y Linguistica, Vol. I, pp. 325-328
 San Salvador.
- 1926b "Pottery of Costa Rica and Nicaragua"
 2 vols., Museum of the American Indian. Heye Foundation.
 New York.
 - [Vol. I.
 - p. 94: distinguishes two types of petroglyphs "which tend to merge into each other": (1) simple patterns (human figures, animals, geometric patterns), (2) animal figures which have become geometric complexes.
 - Figs. 12,13, Pl. VIII: petroglyphs in Nicaragua
 - p. 95, Fig. 12: La Seca; La Ceiba island; Piedra Pintada, Jinotepe; Ceiba island (after Flint M.S.; Fig. 12f is erroneously attributed to Zapatero island).
 - p. 96, Fig. 13: Lake Guiteras; San Andrés; Riachuelo cave (petro-glyph representing animals, after Flint M.S.).
 - Plate VIII: Quebrada Hurtado; Jinotepe; San Andrés (after Flint); Santa Clara (after Sapper 1899).

Vol. II

pp. 421-440: Appendix I, Archaeological sites. Lothrop mentions petroglyphs under the following headings:

- 46. Masaya, Nic. "Quebrada de las Inscripciones"
- 75. Salinas Bay, C.R.
- 83. San Ramón Point (Ometepe Island), Nic.
- 128. Orosi, C.R.
- Fig. 286: petroglyph at Arroyo de las Calaveras, Salinas Bay, Costa Rica (after Flint M.S.)
- Fig. 287: petroglyph at Orosí, C. R. (after Hartmann 1901)
- "Atitlán. An Archaeological Study of Ancient Remains on the Borders of Lake Atitlán, Guatemala"

 Carnegie Institution of Washington, Sept. 1933

 [p. 69: "carved boulder at Pachiuak" (Fig. 41)

 pp. 79-81: "carved boulders at Chuitinamit" (Figs. 47-50; animal figures carved in relief, deep basins).]

Lunardi, Federico (Canmay)

- 1941- "Lempira, el Héroe de la Epopeya de Honduras"
- 1942 Revista Arch. y Bibl. Nac.

 Tegucigalpa

 (includes a discussion of the petroglyphs of the Peñon de Ce

(includes a discussion of the petroglyphs of the Peñon de Cerquín, Dept. of Gracias; according to Lunardi 1948:327.]

- "Los Misterios Mayas de Jesús de Otoro"
 Revista de Archivo y Biblioteca de Honduras
 (reprinted in: Revista Geográfica Americana, Año IX, Vol. XX, No.
 118, pp. 11-24, Buenos Aires, 1943)
 [discusses the petroglyphs called "Las Piedras de Piscila" (Pisila);
 "dentro de la montaña de Casise, en la Cordillera de Montecillos, al
 Este de Jesús de Otoro, en la Quebrada Santa Cruz." Four photos.]
- "Honduras Maya. Etnología y Arqueología de Honduras"
 Biblioteca de la Sociedad de Antropología y Arqueología de Honduras
 y del Centro de Estudios Mayas.
 Tegucigalpa, D.C.

[pp. 148, 327, Pl. XVI: petroglyphs of Tenampua pp. 161-162, Pl. XVI: rock basins of Tenampua

- p. 320: Cueva de la Curquinca. "Hacia el sur de Similaton, a distancia de 3 leguas...hay una cueva con...una piedra en figura de sapo (un estalgmito)"
- p. 321: cave with painted hand in the area of In'ibucá.
- p. 322: Cueva del Sisimite, at a distance of one 'legua' to the west of Camasca; painted (?) hand
- pp. 322, 328: Cueva del Duende, "en el cerro de Candelarita, jurisdicción de Piraera, 2 leguas al norte de Camasca"; "aquí hay cinco

figuras de venado pintadas en rojo"

pp. 326-329, Pl. XLIV-XLVII: Petroglyphs and pictographs

p. 326, Pl. XLIV (3 photos): Las Piedras de Picila (cf. Lundardi 1942)

pp. 326-327, Pl. XLV (2 photos): petroglyphs of the Peñon de Cerquín (cf. Lunardi 1941-42)

p. 327, Pl. XLIV (1 photo): "Piedra del Tigre", "figuras grabadas," "en el camino para ir a Valladolid (Dept. Lempira)."

p. 327, Pl. XLVI (1 photo): "Piedra del Pial y de Quelepa, cerca de Gualcince"; petroglyphs and rock basins.

p. 327, Pl. XLVII (1 photo): "petroglifos en la Roca cerca de Yuscarán"

p. 327: "La Piedra Pintada del Pueblo Viejo de Camasca"; petroglyphs in the village of Guasana.

p. 327, Pl. XLVI (1 photo): "La Piedra Herrada," petroglyphs, "Detrás de la Montañita, al oriente de Tegucigalpa"

p. 328, Pl. XLVII (2 photos): rock paintings in various caves of Cerro de Coyocutena.

Pl. XLVI (1 photo): petroglyphs of Miraflores, Valley of Comayagua.]

Lundell, Cyrus Longworth

1934 'Ruins of Polol and other archaeological discoveries in the department of Petén. Guatemala''

Contributions to American Archaeology, Vol. II, No. 8, pp. 175-186 (nine plates)

Carnegie Institution of Washington, Publication No. 436.

Washington, D.C. (reprinted, New York, 1970)

[pp. 182, 186, Pl. 9 (4 photos): rock engravings (called "pictographs" by the author) at Tayasal, on the second terrace on the north side of the peninsula.]

Lutz. O.

1922 "Die Ureinwohner am Isthmus von Panama"

in: Lehmann, W. (ed.), "Festschrift Eduard Seler", pp. 363-378, Pl. IV Stuttgart

[pp. 365-366, Pl. IV (4 photos): petroglyphs of Caldera and Boquete.]

MacCurdy, George Grant

1911 "A Study of Chiriquian Antiquities"

Memoirs of the Connecticut Academy of Arts and Sciences, Vol. III.

[The author summarizes and reviews on pp. 43-44 the reports by Seemann, Holmes and others on the "Piedra Pintal" petroglyphs at Chiriqui, Panama.

Fig. 52: southwest face of the Piedra Pintal (after Holmes 1888)

Fig. 53: northeast face of the Piedra Pintal (after Gentil)

Fig. 54: another Chiriquian petroglyph (after Bateman).]

Maler, Teobert

1885

"Mémoire sur l'Etat de Chiapas (Mexique)"

Revue d'Ethnographie, Tome troisième, pp. 295-342

Paris

[p. 316: rock paintings and petroglyphs in the Sierra Madre of <u>Chiapas</u> p. 318: rock paintings in the valley of the Grijalva River, second "encajonada" from Tuxtla Gutiérrez.]

''Researches in the Central Portion of the Usumasintla Valley''
Parts I-II. Memoirs of the Peabody Museum of American Archaeology and
Ethnology, Harvard University Vol. II, No. 1-2. Cambridge, Massachusetts.
[Vol. II, No. 1, 1901]

pp. 42-43, Fig. 15: engraved "circular design" on rock near Piedras Negras,

Chiapas

1903 Vol II, No. 2,

p. 202: carved face on stalactite in cave "La Cueva de la Cabeza" at Andres Bolon, on the peak of the small range of hills which dominates the lake of Bolonchac, Guatemala, near the border with Mexico. An unpublished drawing of this stalactite is preserved in the archives of the Ibero-Amerikanisches Institut, Berlin: folder 22,8 of Maler legacy. pp. 204-206: petroglyphs of the Planchon de las Figuras, Chiapas.]

"Coba y Chichen Itza"
Ensayos y Estudios, Ano VI, No. 112, p. 1-40, Berlin.
[p. 12: cave Cixhuh, near Valladolid, Yucatan, with petroglyphs]

Ms. 1886- diary and notebooks, incomplete, unpublished in the Ibero-amerikanisches Institut, Berlin
[include references to rock art research in Yucatan caves; cf. Strecker

Mallery, Garrick

1893

"Picture Writing of the American Indian"

Tenth annual report of the Bureau of Ethnology, Smithsonian Institution Washington, D.C.

[p. 141: petroglyphs of Nicaragua (after Bransford 1881)

p. 142: rock sculptures at Santa Lucia Cotzumalhuapa, Guatemala (after Habel 18??).]

Matillo Villa: see Hildeberto María, Hno.

McDougall, Elsie

1946

"Observations on Altar Sites in the Quiche Region, Guatemala"
Notes on Middle American Archaeology and Ethnology, Carnegie
Institution of Washington, No. 62, June 15, 1946, pp. 6-17
Washington, D.C.
[Fig. 3b (photo): "petroglyphs at shrine. Cerro Quemado,

Quezaltenango". The photo shows the same place described by Sapper 1925 and Termer 1930, 1957 as Cerro Concepción.

Meighan, Clement W.

1978 "Analysis of Rock Art in Baja California"

in Seven Rock Art Sites in Baja California. Ballena Press Papers

on North American Rock Art No. 2: 1-18. Socorro, NM.

Ms. 1979 "La Espanola. A Rock Art Site in Northern Costa Rica. 5 pp.. 6 drawings. University of California, Los Angeles

Meléndez Ch., Carlos

1962 "Breve comentario acerca de 'La Mamita' "

Informe Semestral. Ministerio de Obras Publicas. Instituto Geo-

grafico de Costa Rica. Enero a Junio 1962.

San José

[rock carving called "La Mamita" at Las Mercedes, District IV of the Canton de Pococí, Province of Limon, Costa Rica. The report includes two photos of "La Mamita" taken by J. C. Weston (p. 39).]

Mercer, Henry Chapman

"The hill-caves of Yucatan" 1896

(Corwith expedition of the University of Pennsylvania)

Philadelphia

1975 "The hill-caves of Yucatan"

with a new introduction by Sir J. E. S. Thompson

Norman, Oklahoma

[pp. xxxiv-xxxvi: rock paintings of Ixtelha (=Joloniel), Chiapas

pp. xxxvii-xxxviii: rock paintings in the cave of Golonton, near Bachajon,

p. xxxvii: petroglyphs reported from the cave of Xetix, NW Guatemala

p. xxxix: caves with petroglyphs reported by H. Berlin. This entry

is in error. Heinrich Berlin (letter, 1977) states that he never informed Thompson on caves with rock art in Chiapas and, in fact, has no data

o. 30, Fig. 7: petroglyph in the cave Spukil, Calcebtok, Yucatan

p. 34, Fig. 10: petroglyphs, cave Ceh, Calcehtok, Yucatan

pp. 100-105: petroglyphs in the cave of Loltún, Yucatán.

Miles, S. W.

1965

"Sculpture of the Guatemala-Chiapas Highlands and Pacific Slopes and Associated Hieroglyphs"

Handbook of Middle American Indians (ed. Wauchope), Vol. 2, pp. 237-275

University of Texas Press, Austin

[p. 245, Fig. 10b, p. 247: Abaj Takalik, Guatemala, Monument 1

(petroglyph)

p. 254: petroglyphs at Tonalá, Chiapas.]

Miller, Arthur G.

1975 "Archaeological Investigations at Tulum and Tancah, Quintana Roo,

Mexico: a Progress Report of the 1974 Season''
Contributions of the University of California Archaeological Research

Facility, No. 27, Studies in Ancient Mesoamerica II, pp. 10-16

Berkeley, California

[p. 11: petroglyphs in the cave of Tancah.]

1977 "The Maya and the Sea: Trade and Cult at Tancah and Tulúm, Quintana Roo, Mexico"

In: Elizabeth P. Benson (ed.), "The Sea in the Pre-Columbian World. A Conference at Dumbarton Oaks, October 26 and 27, 1974, pp.

96-140. Washington, D.C.

[pp. 112-114: petroglyphs in the cave of Tancah.]

Miranda, Luis Máximo

1967 "El influje Veraguense en Chiriqui. El Complejo de Mesilla"
Boletin del Museo Chiricano (Colegio Felix Olivares), No. 5, Nov.

de 1967

[pp. 4, 6, Figs. 2-3: petroglyph "La Piedra Pintada" at Mesilla, region of Bajo Méndez, Chiriqui, Panama.]

Morley, Sylvanus Griswold

1920 "The Inscriptions at Copan"

Carnegie Institution of Washington

Washington, D.C.

[p. 572, Fig. 86, pp. 573-574: discussion of rock relief at the Hunacab entrance of the cave of Loltún - outdated; cf. Proskouriakoff 1950, Norman 1976, Coe 1976, Joesink-Mandeville and Meluzin 1976.]

1933a "The Calakmul Expedition"
Scientific Monthly, Vol. 37, pp. 193-206
Lancaster, PA

1933b "The Calakmul Expedition"

Carnegie Institution of Washington, Supplementary Publications, Vol.

1, No. 6, pp. 30-43 Washington, D.C.

[informs on rock sculpture in plaza north of structure XVI, Calakmul,

Campeche; cf. Ruppert and Denison 1943.]

1936 "Yucatán, Home of the Gifted Maya"

The National Geographic Magazine, Vol. 70, No. 5, pp. 591-644

Washington, D.C.

[p. 619, photo: rock relief in vicinity of the Hacienda of Chichen

Itzá, Yucatán.]

Müllerried, Friedrich K. G.

"El llamado Planchón de las Figuras en el Estado de Chiapas"
Revista Mexicana de Estudios Históricos, Tomo I, No. 6, pp. 235-243
México, D.F.
[discussion of extensive petroglyph site on a bank of Río Lacantun;
cf. Maler 1903, Bullard 1965.]

Navarrete, Carlos

"Archaeological Explorations in the Region of the Frailesca, Chiapas, Mexico"
Papers of the NWAF, No. 7 (Publication No. 6)

Orinda, California [pp. 8-9, Figs. 7-9, p. 39, Fig. 45 g-h: paintings in a cliff-shelter at Cerro Naranjo, 4 km. from Zaragoza.]

"The Chiapanec: History and Culture"

Papers of the NWAF, No. 21 (Publication No. 16)

Provo, Utah

[p. 43, Fig. 26: stone with carved spiral designs from the region of Acala, Chiapas (now in the Museo Regional, Tuxtla Gutiérrez)

p. 44. Fig. 27: pictographs at Cerro Naranjo, Chiapas.]

"Excavaciones en la Presa Netzahualcoyotl, Mal Paso, Chis."
Boletín del INAH, No. 24, pp. 36-40
México, D.F.
[p. 40, Fig. F: petroglyphs on rock in the Grijalva, 4 km. from Quechula, Chiapas.]

"Los relieves olmecas de Pijijiapan, Chiapas"
Anales de Antropología, Vol. VI, pp. 183-195
Instituto de Investigaciones Históricas, Sección de Antropología.
Universidad Nacional Autónoma de México.
México, D.F.

1974 "The Olmec Rock Carving at Pijijiapan, Chiapas, Mexico, and Other Olmec Pieces from Chiapas and Guatemala"
Papers of the NWAF, No. 35
Provo, Utah

n.d. "Apuntes Arqueológicos de la Sierra Madre de Chiapas"
Estudios de la Cultura Maya (in preparation)
Mexico, D.F.
[petroglyphs "El Zapotillo", municipio El Porvenir.]

Navarrete, Carlos and Eduardo Martínez

"Investigaciones Arqueológicas en el río Sabinal, Chiapas"
ICACH, Revista del Instituto de Ciencias y Artes de Chiapas, No. 5,
Ano II, 1960-61, pp. 49-83

Tuxtla Gutiérrez, Chiapas

[pp. 49 (map), 69-71, Figs. 20-22, pp. 74-75: rock paintings in abrigos "Niedo de Aguilas," Río Sabinal, vicinity of Tuxtla Gutiérrez. In a visit to the site by M. Strecker in 1976, the paintings of the upper and lower abrigos were photographed; they include three designs in the upper panel not mentioned by Navarrete and Martinez. The paintings pictured in Fig. 22 could not be found and have probably been destroyed.]

1977

"Exploraciones Arqueologricas en la Cueva de los Andasoles, Chiapas." Universidad Autonoma de Chiapas. 67 p., 40 plates Editorial Libros de Mexico, Mexico D.F. [p. 21, Fig. 4: petroglyphs]

Nicholson, H. B.

1962

"Notes and News: Middle America: Chiapas"
American Antiquity, Vol. 27, No. 4
[p. 622: rock paintings in the cave of Ixtelha (=Joloniel), near Tumbala.]

Norman, V. Garth

1976

"Izapa Sculpture, Part 2: Text"

Papers of the New World Archaeological Foundation, No. 30

Brigham Young University, Provo

[pp. 309, 317, Fig. 6.24.b: drawing by Eric von Euw of the rock relief at the Hunacab entrance of the cave of Loltun, Yucatán.]

Norr, Lynette Caryl

Ms. 1979

"Stone Burial Mounds and Petroglyphs: Preliminary Investigations in the Rio Naranjo-Bijagua Intermontane Valley, Northwestern Costa Rica." Paper given at the 44th annual meeting of the Society for American Archaeology, Vancouver, British Columbia, April 23-25, 1979

Orellana, Rafael

1952

"Zona arqueológica de Izapa" Tlatoani, Vol. I, No. 2 Mexico, D.F.

[p. 24, photo on p. 22: petroglyphs on the Finca San Jeronimo, between Cacahoatán and Unión Juárez, Chiapas.]

Palacios, Enrique Juan

1928

"En los confines de la selva lacandona, exploraciones en el estado de Chiapas - 1926"
Secretaría de Educación Pública, Dirección de Arqueología.
México, D.F.
[p. 22, Fig. 16: petroglyph "Iglesia Vieja," Tonalá, Chiapas.]

Palmer, Mervyn G.

1945

"Through Unknown Nicaragua. The Adventures of a Naturalist on a Wild-Goose Chase".

London

[p. 59 (2 drawings), p. 60: petroglyphs at Cururia, on the right or Nicaraguan bank of the Huancs River (= Rio Wanks, Coco, Segovia), near the village of Laca. The rock is called in Sumu "Quihurrus" or "monkey rock."

pp. 67, 68 (6 drawings): petroglyphs of Tahuit, Honduras, on the left bank of the upper Huancs River.

p. 116, Pl. 25, Fig 1 (facing p. 112, 1 photo): petroglyphs "Las Lajas Pintadas" near Camoapa, Nicaragua, on the Rio Calca or San Francisco, a tributary of Rio Grande.

pp. 117, 118, Pl. 27 (facing p. 128, 2 photos): petroglyphs "El Paso de San Vicente" on Rio Codorniz, Nicaragua.

p. 118: "By the courtesy of my friend, Mr. H. W. Hammond, I have been able to examine a score of photographs of similar engraved rocks obtained by his brother, Mr. S. H. Hammond, during their journeys in the forest regions of the upper Mico, Siquia and Rama rivers (tributaries of the Rio Escondido) in southern Nicaragua.]

Parsons, Lee Allen

1966

"Primer informe sobre las investigaciones hechas en 'Las Ilusiones' (Bilbao), Sta. Lucia Cotzumalhuapa, <u>Guatemala</u> (Informe sobre las fechas de Radio-Carbón, procedentes de ese lugar)"

Antropología e Historia de Guatemala, Vol. XVIII, No. 2, pp. 3-18 Instituto de Antropología e Historia

Guatemala

[pp. 5-6: monument 21 (petroglyph) pp. 17-18: monument 38 (petroglyph).]

1967-1969 "Bilbao, Guatemala: An Archaeological Study of the Pacific Coast of Cotzumalhuapa Region"

Vol. I (1967), Vol. II (1969)

Milwaukee Public Museum Publications in Anthropology 11/12. Milwaukee

[Vol. I

Pl. 4: Bilbao (=Sta. Lucia Cotzumalhuapa), Monument 21 (rock carving)

Vol. II

rock carvings in Bilbao:

Monument 19: p. 100, Pl. 8, Pl. 28

Monument 21: p. 101, frontispiece, p. 37, Fig. 7, Pls. 30-31

Monument 34: p. 129, Pl. 49f

Monument 38: p. 103, cover illustration, Pl. 29b

Monument 57: pp. 129-130, Pl. 49g

(Monuments 34 and 57 are not listed by Parsons under rock carvings; however, they apparently utilize unmodified boulders.)

rock carvings of Cotzumalhuapa style outside Bilbao:
Cadiz, Monument 1: p. 188, Pl. 63
El Baul, Monument 4: p. 266, Pl. 58d
petroglyph from the Antigua basin (?): p. 188, Pl. 63

Monument of unknown provenience in the Mus. Nac: Pl. 29a

1969 "The Pacific Coast Cotzumalhuapa Region and Middle American Culture History"

> Verhandlungen des 38. Internationalen Amerikanistenkongresses, Stuttgart-München 1968, Band I, pp. 197-201

[p. 200, Fig. 2: monument 38 (petroglyph), Bilbao, Guatemala.]

1973 ''Iconographic notes on a new Izapan stela from Abaj Takalik, Guatemala''

Atti del XL Congresso Internazionale degli Americanisti, Roma-Genova 1972, Vol. I, pp. 203-212

[p. 203: location of petroglyph (Monument 1) in Olmec style at Abaj Takalik or San Isidro Piedra Parada.]

Parsons, Lee Allen, Stephan F. de Borhegyi, Peter Jensen and Robert Ritzenthaler 1963 "Excavaciones en Bilbao, Santa Lucia Cotzumalhuapa, Guatemala.

Informe Preliminar"

Antropología e Historia de Guatemala, Vol. XV, No. 1, pp. 3-13 Publicaciones del Instituto de Antropología e Historia Guatemala

[pp. 6, 13: monument 19 (petroglyph), Bilbao p. 7: monument 21 (petroglyph), Bilbao.]

Paz, J. Rufino

1950 "La Gruta de Corinto"

Anales del Museo Nacional "David J. Guzman", Vol. 1, No. 2, p. 64 San Salvador, Cuzcatlan, El Salvador [cave with red, blue and yellow paintings near the village of Corinto, Department of Morazán, El Salvador.]

Pearse, A. S. et al.

1938 "Fauna of the Caves of Yucatan"

Carnegie Institution of Washington, Publication No. 491 Washington, D.C.

[p. 14: "Some of the galleries in Kaua Cave are decorated with painted figures which the villagers say are ancient."]

Peccorini, Atilio

"Algunos datos sobre arqueología de la Republica de El Salvador"
Journal de la Société des Américanistes de Paris, Nouvelle Série,
Tome X, pp. 173-180
Paris

[p. 177: "idolo grabada en roca viva" (in the vicinity of the village of Talpa, Dept. of La Paz); "A veinte kilometros al Oeste están las piedras pintadas de Olocuilta." In the north of the Dept. of Usulután: "piedras pintadas de Estanzuelas, y muy cerca las de Sesori." p. 178: cave of Corinto with "inscripciones y dibujos en distintos colores."

Pector. D.

1891

"De quelques grottes ayant pu servir de refuge, tample ou sepulture a des peuplades precolombiennes de l'isthme centreamericain et des debris humaines y decouverts"

Congress Internationale d'Anthropologie et d'Archelogie Prehistoire (Paris 1899), p. 625-636. Paris

[mentions rock paintings in cave Corinto, El Salvador]

Pemex Travel Club

1964

"Mexico's Caves and Caverns"

Mexico, D.F.

[p. 31: cave 6 km. northwest of Oxkutzcab, Yucatán, with "glyphs and drawings on the walls" discovered by Bernardino Us Col. According to Vázquez Pacho (personal communication, 1976), he did not discover a cave, but visited once the cave of X'kukican, south of Oxkutzcab, already known before.]

Pendergast, David M.

1970

"A. H. Anderson's Excavations at Rio Frio Cave E, British Honduras (Belize)"

Royal Ontario Museum, Art and Archaeology Occasional Paper 20 Toronto

[pp. 7-8, 50, Pls. 3, 4: row of depressions carved in stalagmite; cf. Anderson 1962.]

Pérez Estrada, Francisco

1971

"Granada Arqueología"

Anales del Instituto Nicaraguense de Antropología y Arqueología, No. 2, pp. 5-6

Managua

[p. 6: petroglyphs at Cerro de la Ardilla, León, Chinandega, and Matagalpa, Nicaragua.]

Petterson, Alberto C.

1969

"Los fabulosos secretos de El Sumidero" (Chiapas) Contenido, Abril de 1969, pp. 19-36 (illustrated) México, D.F.

[pp. 24-25: "cuevas donde, al decir de los habitantes del rumbo, existen objetos de cerámica y restos humanos prehispánicos así como pinturas rupestres de lunas y soles"

p. 25: 'por la parte sur de la cañada de Muñiz, observamos una

cueva....las paredes de la cueva están tapizadas de dibujos que semejan grecas."

pp. 25, 21 (drawing): "en un gran cantil...observamos un gran mural en el que están representados un mono de larga cola, un tigre al centro y en el extremo izquierdo algo que parece ser un oso hormiguero o un tapir; abajo de ellos hay ocho signos que a mí me parecen jeroglíficos. Las figuras están pintadas en colores rojo y negro y han de medir dos metros de alto."

Pim. Bedford and Berthold Seemann

"Dottings on the roadside in Panama, Nicaragua and Mosquito"

[pp. 25-32: petroglyphs of Chiriquí, Panama

p. 28, Fig. 1a-5b = Seemann 1866, figures facing p. 279

p. 401: rock paintings (?) in the Mosquitia, rock paintings at Lake Asososca near Lake Nijapa, Nicaragua.]

Piña Chan, Roman

1967

"Atlas Arqueológico de la República Mexicana, 3: Chiapas" Instituto Nacional de Antropología e Historia México, D. F.

[For the following sites petroglyphs or rock paintings are mentioned: Amatenango de la Frontera: "Figuras grabadas en las rocas";

Ref: Culebro 1939

Batehatón (=Xoc): ''lápida olmeca''; Ref: Cordan Cerro de las Letras: ''Petroglifos''; Ref: Archivo Blom Cerro Naranjo: ''Abrigo rocoso con pinturas''; Ref: NWAF 1960 (Navarrete)

Chapultenango: "Petroglifos"; Ref: Archivo Blom Chicomuselo: "figuras grabadas en cuevas"; Ref: Culebro Encanto: "Lápidas con relieves"; Ref: Archivo Blom, Tulane 1940

La Mar: "Figuras sobre rocas"; Ref: Atlas 1939, Tulane 1940 (no reference in the Atlas 1939 to rock art at La Mar)
Las Delicias: "Inscripciones en rocas"; Ref: Atlas 1939 (no reference in the Atlas 1939 to rock art at Las Delicias)
Lago Petha: "Petroglifos"; Ref: Atlas 1939, Tulane 1940
Planchón de las Figuras: "Petroglifos"; Ref: Tulane 1940
San Jerónimo: "Petroglifos"; Ref: Culebro 1939, Atlas 1939,
Tulane 1940

San Lorenzo (=Planchón de las Figuras?): "Petroglifos"; Ref: Atlas 1939, Tulane 1940 (no reference in the Atlas 1939 to petroglyphs at San Lorenzo)

Tepancuapan: "Petroglifos"; Ref: NWAF 1956, Atlas 1939, Tulane 1940 (no reference in the Atlas 1939 to petroglyphs at Tepancuapan)

Totolapa: "Piedras con jeroglificos"; Ref: Archivo Blom Xac(=Xoc?): "Petroglifos" Ref: Archivo Blom Zacualpa: "Petroglifos"; Ref: Culebro 1939.] Popenoe, Dorothy Hughes

1936

"The Ruins of Tenampua, Honduras"

Annual Report of the Board of Regents of the Smithsonian Institution of Washington for the year 1935, pp. 559-572

Washington, D.C.

[Pl. 4, Fig. 2: "Inscribed stone (Tablet F) found in the northern part of the ruins"

Pl. 5, Fig. 1: "Inscribed stone (Tablet A) in upper step of stairway" (parallel grooves).]

Proceedings, Fourth International Congress for the Study of Pre-Columbian Cultures 1973 of the Lesser Antilles. St. Lucia Order from R. P. Bullen, University of Florida, Gainesville, Fla.32611

Proceedings, Fifth International Congress for the Study of Pre-Columbian Cultures of the Lesser Antilles. Antigua.

Order from R. P. Bullen, University of Florida, Gainesville, Florida 32611

Proceedings, Sixth International Congress for the Study of Pre-Columbian Cultures 1976 of the Lesser Antilles. Guadeloupe. Order from R. P. Bullen, University of Florida, Gainesville, Fla.32611

Proskouriakoff, Tatiana

1950

"A Study of Classic Maya Sculpture"

Carnegie Institution of Washington, Publication 593

Washington, D.C.

[p. 155, Fig. 38b: rock relief at the Hunacab entrance of the cave of Loltun, Yucatan (drawing by Kisa Noguchi).]

Rätsch, Christian

1979

"Zwei yukatekische Hohlen mit Felsbildern" Mexicon, Vol. I, Nr. 2:17-79

[discussion of rock art in two caves of the peninsula of Yucatan: rock painting in cave Yodzonot X-Yatil, Quintana Roo; petroglyphs in cave Xch'omil, near Pixoy, Yucatan]

Rau, Charles

1882

"Observations on cup-shaped and other lapidarian sculptures in the Old World and in America"

Department of the Interior, U.S. Geographical and Geological Survey of the Rocky Mountain region. Contributions to North American Ethnology, Vol. V. (The Miscellaneous Documents of the House of Representatives for the First Session of the 47th Congress, 1881-82, in 27 vols., Vol. 26)

Washington, D.C.

[pp. 66-69: quotes and discusses Seemann 1866.]

Reyes Mazzoni, Roberto

Ms. 1975a "Representación de Deidades Mesoamericanas en los Petroglifos de la Canada de Santa Rosa, Honduras'' (mimeographed paper)

Tegucigalpa

1975b "Observaciones adicionales sobre los petroglifos de la Quebrada de Sta. Rosa, Honduras"

> Revista Extra Tegucigalpa

1976a "Representaciones de Deidades Mesoamericanas en los Petroglifos de Santa Rosa Tenampúa" (Honduras) Boletín de la Academía Hondureña de la Lengua, Vol. 19, No. 19, pp. 185-235

Tegucigalpa

1976b "Influencias Mayas y Mexicanas en los Petroglifos de la Quebrada de Santa Rosa Tenampua, Honduras''

Katunob, Vol. IX, No. 3, pp. 38-51

Greeley, Colorado

[El sitio se encuentra en las coordenadas 403778 de la hoja cartógrafica 2658-1, Serie E-752, junto al sur del Cerro Tenampúa, a unos 700 ms. del mismo en línea recta. '7

1976c ''Introducción a la Arqueología de Honduras''

Tegucigalpa (Edit. Nuevo Continente)

1977 "Posibles Influencias Epi-Teotihuacanas en Petroglifos de Honduras" Vinculos, Vol. 3, Nos. 1-2: 47-65 Revista de Antropologia del Museo Nacional de Costa Rica, San Jose

Richards, Barbara and María E. Bozzoli de Wille

"Petroglifos de San Pedro de Pérez Zeledon" 1964

Informe Semestral, Instituto Geográfico de Costa Rica, Enero/Junio

1964, pp. 139-145, plates

San José

[presents illustrations of Costa Rican petroglyphs; after Handbook of Latin American Studies, No. 31, Gainesville 1969, p. 63.]

Ricketson, Edith Bayles

"Pictographs at Lake Ayarza, Guatemala" 1936

> (with photographs by Margaret Ward Lewis and E. W. Crowe) Maya Research (ed., F. Blom), Vol. III, Nos. 3-4, pp. 244-250 (Figs. 1a-c, 2a-c, 3)

New Orleans

[Red paintings on a cliff on the western shore of Lake Ayarza, Department of Santa Rosa. They picture human and animal figures

and apparently one date (Fig. 2b: number expressed by small circles). They show a close similarity to rock paintings of the Isthmus of Tehuantepec, Mexico.]

Riese, Berthold

Ms. 1978

"Eine neuentdeckte Felsbilderzone im Sesemil-Tal, Departamento de Copan, Honduras"

ll pp. and photos.

1981

Drawings of Classic Maya rock paintings of Cave Joloniet, Rio Ixtelha, North Chiapas (after photos by G. Duby Blom); in: Mexicon, Vol. III, No. 4: 55-56. Berlin.

Ritzenthaler, Robert

1967

"Recent Monument Worship in Lowland Guatemala"

Middle American Research Records, Vol. III, No. 2, pp. 107-115 Middle American Research Institute, Tulane University, Publication 28 New Orleans

[p. 109: petroglyphs at Bilbao and El Baul

Fig. 1: Mon. 21, Bilbao

Fig. 2: Mon. 19, Bilbao

Fig. 3: Mon. 4, El Baul

Fig. 4: Mon. 1, El Baul.]

Robicsek, Francis

1972

"Copán. Home of the Mayan Gods"

The Museum of the American Indian. Heye Foundation

New York

[Pl. 4: Monument 21 (petroglyph), Santa Lucia Cotzumalhuapa

(Bilbao), Guatemala.]

Robina, Ricardo de

1956

"Estudio Preliminar de las Ruinas de Hochob, Municipio de Hopelchen, Campeche"

México, D.F.

[pp. 119-120, Pl. X C/D: petroglyphs in the cave of Tancah, Quintana Roo.]

Ruppert, Karl and John H. Denison, Jr.

1943

"Archaeological Reconnaissance in Campeche, Quintana Roo and

Carnegie Institution of Washington, Publication 543

Washington, D.C.

[pp. 23, 122: rock sculpture in the ruins of Calakmul, Campeche, in the plaza north of structure XVI.]

Sajonia-Altenburgo, Federico Ernesto, Príncipe de

1959 "Descubrimiento de un cementerio indígena en Santa María de Dota, 1958-1959"

Ministerio de Obras Publicas. Instituto Geografico de Costa Rica. Informe Semestral, Enero a Junio 1959, pp. 35-39 (+ 32 photos) San Jose

[The author found a number of petroglyphs (spirals, circles) in the valley of Santa María de Dota, <u>Costa Rica</u>. Three stones which he presumes to represent animal or human heads are probably unfashioned boulders.]

Sapper, Carl

1895

"Altindianische Ansiedlungen in Guatemala und Chiapas"
Veröffentlichungen aus dem Königlichen Museum für Völkerkunde,
IV. Band, 1, Heft, pp. 13-20 (+ one map and ten plates)
Berlin

[p. 17: petroglyphs on a boulder, Hacienda Zacualpa, <u>Chiapas</u> (pictured as drawing no. 1 on Pl. 1); author mentions another petroglyph (jaguar) which was covered up during the building of roads; mentions other petroglyphs reported to be at the Hacienda Muñiz (Departamento Tuxtla).]

1899 "Huacas der Halb-Insel Nicoya"

Zeitschrift für Ethnologie. Verhandlungen der Berliner Gesellschaft für Anthropologie, Ethnologie und Urgeschichte, Vol. 31, pp. 622-632. Berlin

[pp. 629-630, Figs. 19-20: petroglyphs at Santa Clara in the vicinity of San Rafael del Sur, Nicaragua

p. 631: The author mentions similarly interwoven petroglyphs which are said to exist in the cave of "Piedra Pintada" at San Andres near Masachapa, Nicaragua.

p. 631, Fig. 21: petroglyphs called "Letrero" at Datauli, Department of Jinotega, Nicaragua.]

1900 "Reise auf dem Rio Coco (nordliches Nicaragua). Besuch der Sumos und Mosquitos"

Globus, Vol. 78, pp. 249-252, 271-276

(reprinted in "Mittelamerikanische Reisen und Studien aus den Jahren 1888-1900," Braunschweig 1902, pp. 251-271)

[Sapper 1900, pp. 251, 275, Figs. 1-8 (Sapper 1902, p. 259, Figs. 1-8): petroglyphs of Valpa úlpan, Kiulna and Davuit.]

"Bericht über eine im Auftrage der Geographischen Gesellschaft zu Hamburg 1923-24 unternommene Reise nach Mittel und Südamerika" Mitteilungen der Geographischen Gesellschaft in Hamburg. Vol. 36, pp. 29-136 (+ 12 plates)

[p. 41: The author mentions a rock wall decorated with "ancient Maya hieroglyphs" on the Volcano Tajumulco, Guatemala (cf. Burkitt 1924)

p. 48, Pl. 13: petroglyph on the Island of Ipaltepeque on the Lake of Guija, El Salvador (Lardé 1950 publishes a photo of the same petroglyph).]

1925 "Über Brujeria in Guatemala"

Congrès International des Américanistes. Compte-Rendu de la XXIe Session, Deuxième Partie.

Göteborg

[p. 393, Fig. 2: petroglyphs at a sacred place of the Quiché, hill of Concepción, vicinity of Quetzaltenango.]

Seemann, Berthold

1853

'Narrative of the Voyage of H.M.S. 'Herald' during the years 1845-51, under the command of Capt. H. Kellett, R.N.: being a Circumnavigation of the Globe and Three Cruises to the Arctic Regions in search of Sir John Franklin'

(German edition: "Reise um die Welt und drei Fahrten der Königlich Britischen Fregatte Herald nach dem nördlichen Polarmeere zur Aufsuchung Sir John Franklin's in den Jahren 1845-1851", Vol. I, Hannover 1853)

[pp. 325-326, Plate facing p. 326 (drawing) of the German edition: petroglyphs called "Piedra Pintal," Chiriqui, Panama.]

1866

"On the Resemblances of Inscriptions found on Ancient British Rocks with those of Central America"

Memoirs read before the Anthropological Society of London (1865-66), Vol. II, pp. 277-282 (ten figures, facing p. 279) London

[The author speculates on a possible relationship between petroglyphs of Chiriqui, Panama and those of Great Britain.]

Seler. Eduard

1901

"Wissenschaftliche Ergebnisse einer auf Kosten Seiner Exzellenz des Herzogs von Loubat in den Jahren 1895-1897 ausgeführten Reise durch Mexiko und Guatemala. I. Die alten Ansiedelungen von Chaculá im Distrikte Nenton des Departaments Huehuetenango der Republik Guatemala."

Berlin

[p. 84, Fig. 88: red rock painting, "Cueva de los Pajaros" (no cave) in the valley of Uaxac canal, west of Chaculá, northwest Guatemala.]

Seler-Sachs, Caecilie

1900

"Aug alten Wegen in Mexiko und Guatemala. Reiseerinnerungen und Eindrücke aus den Jahren 1895-1897"

Berlin

[pp. 242-247: Sta. Lucia Cotzumalhuapa (Bilbao), Guatemala 2 plates: Monuments 19, 21 (petroglyphs).

Sharer, Robert J. (Ed.)

1978

"The Prehistory of Chalchuapa, El Salvador"

Vol. 1, University of Pennsylvania Press, Philadelphia

[p. 157-8, 162, 167, 173-6: Monuments 12 and 12A, two boulders with carvings in Olmec style at Las Victorias]

Shook, Edwin M.

1955

"Yucatan and Chiapas"

Carnegie Institution of Washington, Annual Report of the Director of the Department of Archaeology, 1954-1955 (CIW Year Book No. 54),

pp. 289-290 Washington, D.C.

[mentions a rock sculpture in the cenote of Tecoh, Mérida, Yucatán.]

Shook, E.M. and C.W. Clewlow, Jr.

"An Olmec Pictograph Near Lake Atitlan, Guatemala", Ms. n. d.

Siffre, Michel

1979a

"L or des Gouffres. Decouvertes dans les jungles mayas," Flammarion, Service ALF. Paris. [Documentation of rock art in the following caves of Guatemala: "Grotte aux Punctiforms", Machaguila, region of Poptun/Peten (paintings); "Grottes aux Mains", hand prints in cave north of Poptun; Abris Canchacan, Poptun (petroglyphs); Abris Corosal, Poptun (petroglyphs)]

1979b

"Mysterieuses civilisations dans les entailles de la terre. A la recherche de l art des cavernes du pays Maya." Editions Alain Leveuvre, Nice. France. [Detailed documentation of rock art in caves of Guatemala: "Grotte aux Glyphs de Poxte" (petroglyphs); cave Jovelte near Pusilha (carved stalagmite); "Grotte Ornee" near Pusilha (rock sculpture, paintings); cave Juteria (carved stalagmite); Abris Canchacan, 13 km south of Poptun (petroglyphs); "Grottes Ornees", west of Machaquila, north of Poptun (petroglyph, hand prints, painted dots); cave Corosal, west of Poptun (petroglyphs)]

Siffre, Michel and Gerard Cappa

1981

"Cave Explorations and Archaeological Discoveries in the Cockpit Karst of Peten, Guatemala"

In: Proceedings of the 8th International Congress of Speleology, ed. by Barry F. Beck, Vol. I, p. 286

National Speleological Society, Cave Avenue, Huntsville, Alabama 35810 [brief abstract of talk including reference to "cave art composed of tens of sculptures carved on a stalagmitic substratum. About 100 sculptures, most of them representing human faces, have been found in caves and shelter rocks... Parietal engravings, paintings and clay modelings have also been discovered in caves of this Maya Lowland country. '7

Snarskis, Michael J., Marcella Crump and Carmen Emilia Murillo

1975 "Análisis de un Petroglifo del Valle de Turrialba, Costa Rica"

Vínculos, Revista de Antropología del Museo Nacional de Costa Rica,

Vol. 1, No. 2, pp. 72-82

San Jose

[The same petroglyph was formerly reported by Lines 1953, Kennedy 1970:56, Kennedy 1971:56.]

Sol. Antonio E.

1930

"Informe del Director del Departamento de Historia sobre la Piedra Pintada al Ministro de Instrucción Pública"

Revista del Departamento de Historia, Ministerio de Instrucción Publica, Año 1, No. 3

San Salvador, El Salvador

Soustelle, Georgette

1966

"Collections Lacandons"

Catalogues du Musée de l'Homme, Série H, Amérique III. Supplément au tome VI, 2, d'Objets et Mondes, Revue de Musée de l'Homme Paris

[p. 8, Fig. 3: rock paintings, Lago Metsabok, <u>Chiapas</u>
 p. 9, Fig. 4: rock paintings "du Lac Peljá" (Pethá), Chiapas.]

Spinden, Herbert J.

1915

"Notes on the Archaeology of Salvador"

American Anthropologist, New Series, Vol. 17, pp. 446-487

Lancaster, Pennsylvania

[p. 450: caves "often contain pictographs"

pp. 482-483: petroglyph (after a rubbing in the possession of Mr.

Emil Mosonyi).]

1925

"The Chorotegan Culture Area" (Honduras and Nicaragua)
Proceedings of the 21st International Congress of Americanists,
Part 2, pp. 529-545

Göteborg

[pp. 530, 531: petroglyphs (called "pictographs" by author)

p. 533: petroglyphs "exist on the Bluefields river, on the Wanks and other streams near rapids and falls. An interesting group of these at Chaguitillo near Sebaco...were copied..."

p. 537, Fig. 2 (photo): petroglyphs in the "Plantain River" (Río Platano), Honduras.]

Squier, Ephraim George

1850

letter in: Annual of Scientific Discovery, p. 364 [In his letter Squier declares the rock paintings of Lake Nijapa (<u>Nicaragua</u>) to be in the style of the ancient Mexican manuscripts; cf. Bancroft 1875, Vol. 4, p. 38).] 1851- 'Nicaragua: Its People, Scenery, Monuments and the Proposed

1852 Interoceanic Canal' (2 volumes)

New York

(German edition: "Der Centralamerikanische Staat Nicaragua in Bezug auf sein Volk, seine Natur und seine Denkmaeler; Nebst einer ausführlichen Abhandlung über den projectirten Interoceanischen Kanal" [Leipzig 1854])

[Vol. I:

pp. 23, 27, 405-409, Pl. I-II (drawings): rock paintings of Lake Nihapa

Vol. II:

pp. 22-26, 2 plates: petroglyphs in the "Quebrada de las inscripciones" (="Petroglifos de Cailagua," cf. Hildeberto María 1965) p. 27: rumors of other petroglyphs and paintings around the Lake Nihapa.]

1858 "The States of Central America..."

New York

[pp. 341-343: The author quotes José Antonio Urrutia, cura of Jutiapa, who reports on rock paintings and petroglyphs found in Cinaca-Mecallo, Dept. of Jutiapa, <u>Guatemala</u>.]

1908 Honduras. Descripción histórica, geográfica y estadistica de esta república de la América Central''

"Edicion corregida y anotada por J. M. C.

Tegucigalpa

[p. 299: petroglyphs at Los Gallianos near Yarumela, and in Comayagua, at Aramecina in the Goascorán valley (after Stone 1948:181).]

Stein, Guillermo

1979 "Ein Felsrelief am Lago Miramar, Chiapas, Mexiko"

Mexicon, Vol. I, Nr. 5, p. 61-62. Berlin

[rock relief at Cueva del Mono, Lago Miramar, Lacandonia. Cf. Ifler 1979]

Stirling, Matthew W.

1953 "Hunting Prehistory in Panama Jungles"

The National Geographic Magazine, August 1953, pp. 271-290

Washington, D.C.

[p. 282 (photo), 290: petroglyphs at La Pintada.]

Stone, Doris

1948 "The Basic Cultures of Central America"

Smithsonian Institution, Bureau of American Ethnology, Bulletin 143:

Handbook of South American Indians, Vol. 4, pp. 169-193

Washington, D.C.

[p. 174: petroglyphs of Costa Rica

p. 177: petroglyphs of Nicaragua

p. 181: petroglyphs of Honduras

p. 183: petroglyphs of El Salvador

p. 185: petroglyphs of Guatemala

Pl. 31 top: petroglyphs at Cerquín, Honduras

Pl. 31 bottom: petroglyphs at Quisara, Costa Rica.]

1957 "The Archaeology of Central and Southern Honduras"

Papers of the Peabody Museum of Archaeology and Ethnology,

Harvard University, Vol. XLIX, No. 3

Cambridge, Massachusetts

[Chapter IV, Central Honduras.

p. 47: rock paintings in the Cave of Guapinola, a half league from Calamuya

p. 48: rock paintings in the Cave of Las Cañas, near the aldea of Las Cañas, slightly northwest of Quelapa (Fig. 29)

Chapter VI, Southern Honduras

p. 89: painted hands in the Cueva de los Manos, immediately outside Tegucigalpa, not far from a site called Humuya

pp. 91, 96: petroglyphs with traces of red paint at Santa Elena de Izopo de Azacualpa, a suburb of Tegucigalpa (Fig. 73, 3 photos)

p. 95: petroglyph at El Encinal (on the bank of a stream)

Chapter VII, Southwestern Honduras

p. 113: petroglyphs on the peñol of Cerquín, westward from Intibucá, in the Dept. of Gracias (Fig. 82, 5 photos)

Fig. 38 (11 drawings): rock paintings from the Cave of the Duende, Dept. of Lempira (Gracias)

Fig. 65C: petroglyph from Tuliapa, Agalteca region.]

1958 'Introducción a la Arqueología de Costa Rica''
Museo Nacional

San José

[p. 15 ff: La Vertiente Atlantica

p. 16: numerous petroglyphs in the area of Reventazón

p. 17ff: El Area de Línea Vieja

p. 17/18: petroglyphs, Fig. 6e: rock carving "Mamita," Las Mercedes.

p. 20: petroglyphs La Region del Altiplano

p. 33 ff: La Region de Nicoya

p. 34: petroglyphs (Fig. 1a-c, 3 photos; Fig. 1b-c: petroglyphs of Mojica)

p. 43 ff: La Region de Diquis

p. 44: petroglyphs (Fig. 2d, photo): petroglyph, 'cabecera del río Coto-Brus.'']

1972 "Pre-Columbian Man Finds Central America. The Archaeological Bridge."

Cambridge, Massachusetts

[p. 27: the Reventazón area, Costa Rica, abounds in petroglyphs (called pictographs by author)

pp. 41, 45, photos on pp. 43-44: petroglyphs, Las Victorias Chalchuapa zone, El Salvador

p. 45: "petroglyphs representing cleft human heads...are also known in El Salvador and Nicaragua"

p. 101: petroglyphs at the ceremonial center of Barriles, <u>Panama</u> p. 133 (drawing): Serpents engraved on a rock ledge at Santa Elena de Izopo, Honduras.]

Strebel. Hermann

"Die Stein-Sculpturen von Santa Lucia Cozumalhuapa (Guatemala) im 1894 Museum für Völkerkunde"

Jahrbuch der Hamburgischen Wissenschaftlichen Anstalten, XI.

Jahrgang 1893, pp. 105 ff.

Hamburg

[The author relates the discovery of the carvings of Santa Lucia Cotzumalhuapa by Habel and Bastian.]

Strecker, Matthias

Ms. 1974 "Rock Paintings of Chicoasén, Chiapas"

"Estudio del arte rupestre en cuevas de Yucatán. Informe preliminar" Ms. 1976a

Hamburg

[Informs on rock art in ten caves in Yucatan and Quintana Roo: Ch'on, unnamed cave near the Oxkutzcab school, Ehbis, Loltún, Petroglifos/ Burro, Cahum, X'maax (all in the vicinity of Oxkutzcab, Yucatan); Cenote of Tecoh (Mérida, Yucatán); Cenote Ch'en Mul (in the ruins of

Mayapan, Yucatán); Tancah, Quintana Roo.

"Felsbilder Yukatans" 1976b Ethnologia Americana, 13. Jahrgang, Heft 2, Nr. 74, pp. 708-711 Düsseldorf

"Pinturas rupestres de la cueva de Loltún, Oxkutzcab, Yucatan" 1976c Boletin INAH, Epoca II, No. 8, pp. 3-8

México. D.F. [documentation and discussion of five panels with rock paintings in

Chamber 3 of the cave of Loltun, one of which was first published by Vázguez Pacho, in 1968.]

"Yucatan caves with rockart" 1978a

Katunob, Vol. 9, pp. 84-86

Greeley, Colorado

[Two-year-old letter to editor including a list of 20 caves with rock art first published in Ethnologia Americana, 1976a.]

"Petroglyphen von Teapa, Tabasco, Mexico" 1978b Ethnologia Americana, 15. Jahrgang, Heft 2, Nr. 86, p. 845 Düsseldorf

"Arte Rupestre de la Peninsula de Yucatán. Cuevas de la Peninsula Ms. 1978c

de Yucatán. Catálogo"

Drochtersen

[includes references to 38 sites with rock art in Campeche, Yucatan,

Quintana Roo and Belize.]

1981a Photo of rock paintings in cave Acum, Oxkutzcab, Yucatan. In Mexicon, vol. III, no. 4:55. Berlin.

1981b "Exploraciones Arqueologicas de Teobert Maler in Cuevas Yucatecas."
Boletin de la Escuela de Ciencias Antropologicas, Universidad de Yucatan,
nos. 48-49. Merida.

1982 'Representaciones de Manos y Pies en el Arte Rupestre de Cuevas de Oxkutzcab, Yucatan, "en Boletin de la Escuela de Ciencias Antropologicas, Universidad de Yucatan. Merida.

n.d. "Ske letonization in Rock Art of Eastern Mexico."

Bollettino de Centro Camuno di Studi Preistorici, vol. 18.

Brescia. In preparation.

Strömsvik, Gustav 1953 ''E

"Exploration, Excavation, and Reconstruction in Mayapan and Vicinity" Carnegie Institution of Washington, Annual Report of the Director of the Department of Archaeology, 1952-1953 (CIW Year Book No. 52), pp. 276-279

Washington, D.C.

[p. 276: petroglyphs in the cenote Uxuchen, Yucatán, were documented by Strömsvik, Pollock and Proskouriakoff; photos and a drawing of these engravings (called pictographs by author) are kept in the CIW.]

Strong, William Duncan

"Archaeological Investigations in the Bay Islands, Spanish Honduras" Smithsonian Miscellaneous Collections, Vol. 92, No. 4, Feb. 12, 1935

Washington, D.C.

[p. 76: rock shelter (cave 2) on Helena Island with stalagmite in the form of a life-size human, possibly fashioned by man.]

Stuart, George

''Maya Art Treasures Discovered in Cave''
National Geographic, Vol. 160, No. 2, August 1981, p. 220-235
Washington, D.C.

Termer, Franz 1930

"Zur Ethnologie und Ethnographie des nördlichen Mittelamerika"
Ibero-Amerikanisches Archiv, Jahrgang IV, Heft 3, Oktober 1930,
pp. 303-492
Berlin

[p. 416: petroglyphs in a cave at K'axtum near Totonicapán, Guatemala (after Elgueta 1880-1897)

p. 417: petroglyphs in the vicinity of Quezaltenango (after Sapper 1925) Fig. 16 (drawing): petroglyphs, southern slope of Cerro Quemada, at Finca "La Arabia," vicinity of Quezaltenango

p. 418: rock paintings of the volcano Tajumulco (cf. Sapper 1924, Burkitt 1924).]

1957 "Etnología y Etnografía de Guatemala" Seminario de Integración Social Guatemalteco, Publicación 5. Guatemala (translation of Termer 1930)

"Antigüedades de 'La Violeta," Tapachula, Chiapas"
Estudios de Cultura Maya, Vol. IV, pp. 79-98
Mexico, D.F.
[p. 80, Fig 1: stone monument with typical petroglyph motifs (scrolls, spirals). Strictly speaking this is no petroglyph, since the form of the boulder was apparently modified.]

Thompson, Edward H.

"Cave of Loltun, Yucatán"

Memoirs of the Peabody Museum of American Archaeology and Ethnology, Harvard University, Vol. I, No. 2

Cambridge, Massachusetts

Thompson, J. Eric S.

Some Sculptures from Southeastern Quetzaltenango, Guatemala"
Notes on Middle American Archaeology and Ethnology, No. 17,
March 30, 1943, pp. 100-112
Carnegie Institution of Washington, Division of Historical Research
Washington, D.C.
[p. 104, Fig. 11a: boulder with human figure carved in low relief
in Olmec style, San Isidro Piedra Parada (Abaj Takalik)
p. 105, Fig. 111g: boulder with engraved curvilinear pattern on the
Finca San Francisco Miramar, near Coatepeque.]

"An Archaeological Reconnaissance in the Cotzumalhuapa Region,
Escuintla, Guatemala"
Contributions to American Anthropology and History, No. 44
Carnegie Institution of Washington
Washington, D.C.

[Among the relief carvings discussed by the author are the following petroglyphs:

Santa Lucia Cotzumalhuapa, Bilbao, Mon. 19 (Fig. 5b), Mon. 21 (Fig. 6d) El Baúl, Mon. 1 (Fig. 8d), Mon. 2 (Fig. 8c), Mon. 4 (Fig. 5a), Mon. 6 (Fig. 7b).

Tozzer, Alfred M.

"A Comparative Study of the Mayas and the Lacandones"
Archaeological Institute. Report of the Fellow in American Archaeology, 1902-1905.
New York/London
[p. 68, Fig. 16 (after Maler), p. 69: rock painting on cliff, Lake Petha, Chiapas.]

1957 "Chichen Itza and Its Cenote of Sacrifice"
Mem. Peabody Museum of Archaeology and Ethnology XII, Cambridge
Figures 91-94

Tracey, George

1975

"Caving in Guatemala. Huehuetenango. Cueva de los Pajaros

(K'en Ch'el)"

The Canadian Caver, Vol. 7, No. 2: 12-14

Department of Geography, University of Alberta, Canada

[p. 14: rock paintings; cf. Seler 1901]

Trejo, Gaticia

1980

"Candelaria, la cueva santa de los mayas a punto de desaparecer"

Revista de Noticias,...1980, p. 3,6. Guatemala Ciudad

[includes photo of rock paintings in the cave Bombil-Pec, Guatemala]

Urrutia, Padre

1891

letter printed in: García Salas, José María, "Panorama Guatemalteco,"

pp. 285 ff.

(first published in: "La Semana," January 1856)

[gives information on petroglyphs and rock paintings of Cinaca-

Mecallo, south of the village of Comapa, Dept. of Jutiapa, Guatemala;

cf. Bancroft 1875:115; Squier 1858; Villacorta 1927:380).]

Valentine, J. Manson

1965

"The Discovery and Possible Significance of X'Kukican, Ancient

Maya Site''

Alabama Museum of Natural History, Report 1

Tuscaloosa

[Figs. 5, 12: petroglyphs in the cave of Loltún, Yucatán

Figs. 19, 21, 22: petroglyphs and paintings in the cave of X'kukican,

Yucatán

Rock sculptures reported by the author in these two caves are most

likely natural formations.]

Vazquez Pacho, Vicente

1955?

Article on the cave Actun Petroglifos, vicinity of Oxkutzcab, with a

photo of a petroglyph Diario de Yucatán

Mérida

Ms. 1965

"Relación de grutas conocidas existentes en el municipio de

Oxkutzcab, Yucatán"

Kept in the Instituto Nacional de Antropología e Historia, Delegación

del Sureste, Merida

[lists 57 caves in the vicinity of Oxkutzcab, some of which have rock art.]

1968

"Pinturas rupestres en las Grutas de Loltún" (Yucatán)

Novedades de Yucatán, 18 de Julio, 1968

Mérida (with a photo by Dan Paucaosky)

Villacorta, C, J. Antonio and Carlos A. Villacorta

1927

"Arqueología Guatemalteca"

Guatemala

[p. 64: boulder with "agujero ablerto" and "ranuras" at Piedra Parada, Hacienda El Naranjo, northeast of the capital (after Williamson 1877).

p. 380: petroglyph of Cinaca-Mecallo (after Urrutia 1891).]

Villa Rojas, Alfonso

1968

"Los lacandones: sus dioses, ritos y creencias religiosas" América Indígena, Organo Trimestral del Instituto Indigenista Interamericano. Vol. XXVIII, No. 1, enero 1968, pp. 81-138 México, D. F.

[pp. 103-104, Fig. 3 (drawing after Tozzer 1907): "en las riberas del lago Pet-ha...aparezca grabada la figura de una serpiente de dos capezas..." This figure is in reality painted.]

Vollmberg, Max

1932

"Quetzales und Vulkane. Ein Maler reist durchs Mayaland" Berlin

[p. 106: petroglyphs on a small island (Igualtepeque?) in Lake Guija.]

Warren, John R. and Ricardo J. Warren

1978

"Petroglyphs in Five Rock Shelters near Tegucigalpa, Honduras" Katunob, Vol. X, No. 2: 89-94 Greeley, Colorado

Weber, Gertrud

1973a

"Unos nuevos problemas arqueológicas de la región de Las Palmas, Chianas"

Atti del XL Congresso Internazionale degli Americanisti, Roma-Genova,

1972, Vol. I, pp. 181-188

Genoa (Tilgher)

[pp. 184-187: petroglyphs.]

1973b

"Felsbilder von Las Palmas"

Tribus (Publications of the Linden-Museum, Stuttgart), No. 22, pp. 167-182

Stuttgart

1978

"Das Thema von Leben und Tod in Bezug auf die Petroglyphen von Las Palmas"

Tribus, Nr. 27, pp. 143-157

Stuttgart

1979

Drawing of Olmec rock painting of Aldea Eje Quemado, Guatemala (aftter a photo by C. W. Clewlow, Jr.)
Mexicon, Vol. I, Nr. 1, p. 6. Berlin

Weber, Gertrud and Matthias Strecker

Ms. 1974 "Archaeological Explorations in Las Palmas, Chiapas, February

1974 (Preliminary Report)" (8 pp. mimeographed)

1976

"Die Petroglyphen von Las Palmas, Chiapas, Mexiko" Almogaren, V-VI, 1974-75, S. 306-308 Graz

1977 "Die Petroglyphen der Finca Las Palmas, Chiapas, Mexico"

Mseum für Völkerkunde und Schweizerisches Museum für Volkskunde

Basel

1980 "Die Petroglyphen der Finca Las Palmas (Chiapas, Mexico)"

Akademische Druck- u. Verlagsanstalt

Wellmann, Klaus F.

1979 A Survey of North American Indian Rock Art.

Akademische Druck und Verlagsanstalt, Graz.

Westphal, Wilfried

1973 "Exogener soziokultureller Wandel bei den Lakandonen (Mexico) -

Eine Studie zur Problematik der nationalen Integration in den

Entwicklungsländern"

Beiträge zur mittelamerikan. Völkerkunde, hrsg. vom Hamburg.

Museum für Völkerkunde, XII Munich (Komissionsverlag)

[p. 206: rock paintings on Lake Itzanohkú (Pethá) and Lake Metzabok,

Chiapas.]

Willey, Gordon R.

1971 "Commentary on: The Emergence of Civilization in the Maya Lowlands."

in Observations on the Emergence of Civilization in Mesoamerica. R.F. Heizer, J.A. Graham and C.W. Clewlow, eds., pp. 97-111. Contribution 11, University of California Archaeological Research

Facility, Berkeley, CA.

Williamson,

1877 "Antiquities in Guatemala"

Annual Report of the Board of Regents of the Smithsonian Institution

Washington, D.C.

[carved boulder on the Hacienda El Naranjo; cf. Villacorta and

Villacorta 1927.]

Yangüez, J. A.

1966 "Barriles (Sitio Arqueológico: Ayer y Hoy)"

Hombre y Cultura. Revista del Centro de Investigaciones de la Universidad de Panama, Tomo I, No. 5, Dic. 1966, pp. 135-149 [p. 136: petroglyphs, Barriles, district of Bugaba, province of

Chiriqui, Panama.]

Yde, Jens

1938

"An Archaeological Reconnaissance of Northwestern Honduras."
(A Report of the Work of the Tulane University-Danish National Museum Expedition to Central America, 1935)
Acta Archaeologica, Vol. IX, pp. 1-99, Appendix Copenhagen
[p. 34, Fig. 16: "inscribed stone" (deep incisions) at Jaral, Lake Yojoa.]

"Un reconocimiento arqueológico en el noroeste de Honduras"
Revista del Archivo y Biblioteca Nacionales, Vol. XVIII
Tegucigalpa
[translation of Yde 1938.]

Zavala Ruíz, Roberto (ed.)

1978 ''Guia

"Guia de las grutas de Loltún, Oxkutzcab, Yucatán" Instituto Nacional de Antropología e Historia México, D. F.

Zelaya, Ramon and Roberto Reyes Mazzoni

"Representaciones de Quetzalcoatl y de otras deidades Mesoamericanas en los petroglifos de Comayagua, Honduras"
In: Las Fronteras de Mesoamerica (XIV Mesa Redonda), Sociedad Mexicana de Antropología, Tomo 2, pp. 211-219
México, D. F.

NOTES

- 1. St. Lucia 1973, Antigua 1974, Guadeloupe 1976. The proceedings can be ordered from R. P. Bullen, University of Florida, Gainesville, Florida 32611.
- 2. Campbell Grant, 1967, pp. 68-73, reviews different methods of recording. A discussion of appropriate methods of recording rock paintings was published in "Man" (N.S.), Vol. 1, London, 1966, pp. 104, 559-560. See also: Tim E. H. Jones, 1969, "Problems in Recording Rock Paintings in the Precambrian Shield" (Proceedings of the 38th International Congress of Americanists, Vol. 1, pp. 109-116, München); "El Palacio," Vol. 77, No. 1, 1970 (published by the Museum of New Mexico). This magazine includes articles on "How to photograph rock art" (by Dekorne, pp. 14-17) and "How to make rubbings of rock art" (by P. Hughes, pp. 18-24); E. Anati, 1977, "Methods of recording and analyzing rock engravings," Studi Camuni, Vol. 7, Capo di Ponte, Italy; and C. W. Clewlow, Jr. and M. E. Wheeling, 1978, "Rock Art: An Introductory Recording Manual for California and the Great Basin," Institute of Archaeology, University of California, Los Angeles.
- 3. cf. H. W. Krieger, "Archaeological and Historical Investigations in Samaná, Dominican Republic," Smithsonian Institution, U. S. National Museum, Bulletin 147, Washington, 1929, Pl. 6, Fig. 3. F. A. Morban Laucer, "Pinturas Rupestres y Petroglifos en Santo Domingo," Universidad Autónoma de Santa Domingo, Vol. 147, 1970, Pl. 84. Another two motifs which occur among the rock art of both Nicaragua and Santo Domingo are the stylized bat ("murciélago") and the owl ("buho," "lechuza"). cf. Hildeberto María 1965:114, Fig. 1, pp. 130-132, Fig. 12-15; Morban Laucer, op. cit., pp. 17-18, plates 8, 10, 28, 29.
- 4. DeAbate, John, "A Key to the Interpretation of the Petroglyphs of the Orinoco," Proceedings of the Fourth International Congress for the Study of Pre-Columbian Cultures of the Lesser Antilles, St. Lucia, 1973, pp. 57-64.
- 5. cf. R. P. Bullen, 1974, "Certain Petroglyphs of the Antilles," (Proceedings of the 5th International Congress for the Study of Pre-Columbian Cultures of the Lesser Antilles; Gainesville, Fla.), pp. 99, 101.

	•		
•			
		4	
		.4	
		.4	
		.5	
		.4	
		.\$	
		.5	
		.5	
		.\$	
		.\$	
		.\$	
		.\$	
		.\$	
		.5	
		.5	
		.\$	
		.\$	
		.\$	
		.\$	