# **UC Santa Barbara**

# **UC Santa Barbara Previously Published Works**

## **Title**

Trends in volcano seismology: 2010 to 2020 and beyond

## **Permalink**

https://escholarship.org/uc/item/94s4g2sc

## **Journal**

Bulletin of Volcanology, 84(3)

## **ISSN**

0258-8900

### **Authors**

Thelen, Weston A Matoza, Robin S Hotovec-Ellis, Alicia J

## **Publication Date**

2022-03-01

## DOI

10.1007/s00445-022-01530-2

## **Copyright Information**

This work is made available under the terms of a Creative Commons Attribution-NonCommercial-NoDerivatives License, available at https://creativecommons.org/licenses/by-nc-nd/4.0/

Peer reviewed

#### **PERSPECTIVES**



# Trends in volcano seismology: 2010 to 2020 and beyond

Weston A. Thelen<sup>1</sup> · Robin S. Matoza<sup>2</sup> · Alicia J. Hotovec-Ellis<sup>3</sup>

Received: 17 July 2021 / Accepted: 8 January 2022
This is a U.S. government work and not under copyright protection in the U.S.; foreign copyright protection may apply 2022

#### **Abstract**

Volcano seismology has been fundamental to our current understanding of crustal magma migration and eruption. The increasing availability of portable seismic networks with the creative use of seismic sources and ambient noise has led to a better understanding of the volcanic structure of many volcanoes and is producing increasingly detailed images of the volcanic subsurface. The past decade (2010-2020) has seen advances in our understanding of seismic sources under and surrounding volcanoes through precise locations, and through analysis of source mechanisms from seismic signals that are more varied and smaller in magnitude, reaching beyond traditional techniques. In tandem with continued research on fundamental physics-based understanding of volcano-seismic sources, new advances in computational analyses including machine learning methods will push our understanding of volcanic processes into the future. Incorporation of multidisciplinary geophysical observations (especially infrasound) has become commonplace, and our understanding of infrasound propagation and sources will feed back into our ability to monitor ongoing eruptions and surficial mass movements. Open-source codes will permit widespread evaluation and adoption of new methodologies for volcano-seismic analysis and inversion. Combined with quantitative and conceptual source models using improved structural constraints, these new methodologies will better characterize the range of volcano-seismic signal evolution scenarios and hold promise for creating better short-term forecasts. Finally, permanent instrumentation is available on an expanding range of volcanoes, and open data policies are increasingly making these data available to the scientific community in near real time.

**Keywords** Earthquake · Tomography · Focal mechanism · Volcano · Machine learning

Editorial responsibility: F. Sigmundsson

This paper constitutes part of a topical collection: Looking Backwards and Forwards in Volcanology: A Collection of Perspectives on the Trajectory of a Science

Weston A. Thelen wthelen@usgs.gov

Robin S. Matoza rmatoza@ucsb.edu

Alicia J. Hotovec-Ellis ahotovec-ellis@usgs.gov

Published online: 12 February 2022

- USGS Cascades Volcano Observatory, Vancouver, WA, USA
- Department of Earth Science and Earth Research Institute, University of California, Santa Barbara, CA, USA
- <sup>3</sup> USGS California Volcano Observatory, Moffett Field, CA, USA

### Introduction

Many volcanic processes, occurring both above and below the surface, generate seismic energy, and thus, the study of volcano seismology is a fundamental piece of volcano science. Seismology is a relatively mature field, having volcanic roots in the mid-nineteenth century and early twentieth century (Zobin 2017). This long history has led to a steadily improving understanding of the volcanic structure and processes that drive unrest and sometimes lead to eruptions (e.g., Minakami (1960), Omori (1911) Tokarev (1963); Eaton and Murata 1960).

A milestone multi-decadal comprehensive review by Chouet and Matoza (2013) provided a review of volcano seismology and attempted to forecast the future directions in the field. That publication, along with several others (e.g., Neuberg 2011; Nishimura and Iguchi 2011; Kawakatsu and Yamamoto 2015; McNutt and Roman 2015; Zobin 2017; Saccorotti and Lokmer 2021), provides a review of the "state of the art," including an in-depth discussion of volcanic



event types and source models, tying in fluid mechanics along the way.

With respect to future directions, Chouet and Matoza (2013) summed up the future of volcano seismology as follows:

The key to a better understanding of volcanic processes lies in a sustained effort aimed at cross-fertilization between increasingly realistic numerical and experimental models of the fluid dynamics and elastodynamics, spatially and temporally dense field measurements of diverse geophysical signals at all frequencies, and chemical and physical evidence recorded in the eruptive products.

This forecast of sorts has been largely true, especially as it pertains to numerical models, where the so-called physics-based models have become more commonplace (Anderson et al. 2019). There have also been considerable advances in obtaining increasingly detailed measurements of seismic signatures of unrest and eruption (observational seismology) with a plethora of different instrumentation and methodologies, as we will explore below.


In this paper, we aim to summarize succinctly the past 10 years of progress and attempt to project future trends. The topic is worthy of an entire volume, so we have chosen to focus on methods and trends within volcano seismology that improve our ability to forecast volcanic eruptions. For more in-depth discussions of volcano seismology as a field, we refer the reader to the summary publications above.

## Illuminating the magmatic plumbing system

Understanding the subsurface structure of a volcano, including the magmatic and hydrothermal plumbing system, is crucial to building a conceptual model of the volcano and offers a framework from which to interpret seismicity occurring in different parts of the volcano.

Seismology currently broadly offers three main ways to obtain constraints on the spatiotemporal structure volcanic subsurface fluid pathways: (1) tomographic imaging of elastic parameters, (2) mapping seismicity distributions and characteristics, and (3) waveform inversions for momenttensor and single-force representation of sources, which can constrain geometries of key elements in the fluid pathway structure. The three topics above are complementary, and each offers insights at different scales and resolutions.

Seismic tomography (broadly defined) continues to be a fundamental tool for understanding volcanic structure (e.g., Iyer and Dawson (1993); Lees 2007; Koulakov and Shapiro 2021). Ambient noise tomography studies, often in conjunction with other methods, have imaged the S-wave structure under volcanoes (Lin et al. 2014; Kiser et al. 2016;



Imaging of the magmatic plumbing system is improving through denser instrumentation and active seismology strategies and techniques, borrowed in part from industry exploration seismology (e.g., Sheriff and Geldart 1995; Keho and Kelamis 2012; Nishimura et al. 2021). Full-waveform inversion (FWI) applied to experiments carried out over mid-ocean ridges (e.g., Arnulf et al. 2012, 2014; Carbotte et al. 2021) has delineated mush zones, melt rich zones, and conduits. Transferring this resolution to rugged and remote subaerial volcanoes will be difficult not only because of the difference in impedance contrasts but also because remote seismometer placement is strenuous and artificial seismic sources are difficult to permit in wilderness, sacred areas, or fragile ecosystems. The proliferation of highly portable, low-cost seismometer/digitizer combinations, commonly called nodes, may mitigate some of this difficulty. Whereas experiments with fully buried sensors and power systems at the surface were considered state-of-the-art in the late 2000s (e.g., Aoki et al. 2009; Zandomeneghi et al. 2010, 2013; Beachly et al. 2012), experiments with many hundreds or thousands of instruments, including nodes, were occurring throughout the 2010s (Mount St. Helens (iMUSH): Kiser et al., 2016; Ulberg et al. 2020; Yellowstone: Garcia 2017; Wu et al. 2017; Ward and Lin 2017) (Fig. 1). One new type of instrument currently in its infancy and developed in the oil and gas industry is distributed acoustic sensing (DAS), which uses fiber-optic cables to sense strain rates at meterscale spatial sampling along the length of the fiber (Lindsey et al. 2017). Temporary fiber-optic cables have been installed on some volcanoes such as Iceland (Jousset et al.,



Bulletin of Volcanology (2022) 84:26 Page 3 of 10 26

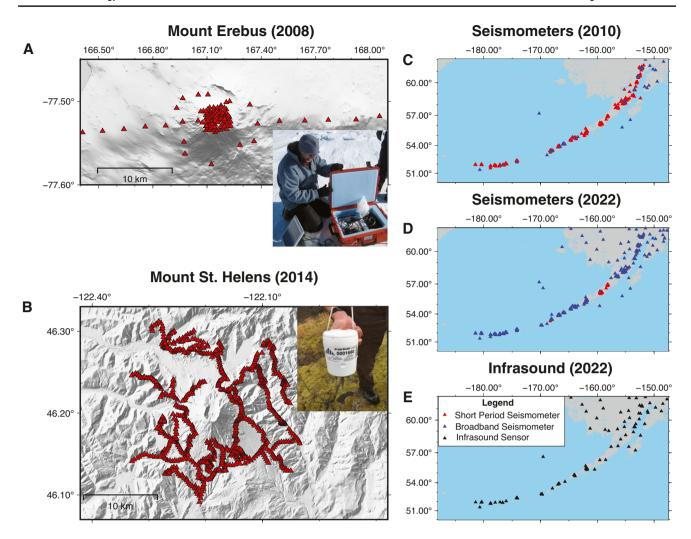


Fig. 1 Comparison of deployments and instrument improvements through the last decade. A An 80-station network on Erebus volcano, Antarctica, carried out in 2008 (Zandomeneghi et al. 2010). Red triangles are the broadband stations. In the inset is the typical setup for this experiment, where the power and digitization occur above ground (inside the orange box) and the instrument is buried underground (Photo Credit: Tomo Erebus and IRIS PASSCAL field team). B A subset of stations (red triangles) deployed for the iMush experiment at Mount St. Helens in 2014 (Hansen and Schmandt 2015). In this experiment, approximately 900 nodes were deployed. The inset on the bottom is a picture of a node, illustrating the small size and

compact nature of the seismic instrument (Photo Credit: Amanda Thomas). Both maps in A and B are plotted at the same scale. C Improvements in seismic and infrasound instrumentation on Alaskan volcanoes. Maps consider instrumentation up to 2010 (C.), 2022 (D.), and infrasound instrumentation in 2022 (E.). Red triangles refer to analog short period seismic instruments, triangles refer to digital broadband seismic instruments, and black triangles refer to infrasound sensors. GNSS sites are not shown. All maps in C, D, and E are plotted at the same scale. Maps were created with pyGMT (Uieda et al. 2021) and GMT (Wessel et al. 2019). Erebus digital elevation model from the REMA dataset (Howat et al. 2019)

2018), Mount Etna (Currenti et al. 2021), Azuma volcano (Nishimura et al. 2021), and Mount Meager (Klaasen et al. (2021)), but the real potential in the short term is in using existing fiber-optic cables (dark fiber) that run along roads around some volcanoes (e.g., Ajo-Franklin et al. 2019).

Natural earthquake sources and artificial blasts generate seismic waves with wavelengths that are significantly larger than most structures within a magma transport system, resulting in a smeared or blurry tomographic image. Recently, active seismic sources common in exploration geophysics, such as vibroseis trucks, have been deployed

in volcanic settings. Waves from these seismic sources, when recorded on a large number of instruments, can image the crust in much greater detail than traditional active source or passive experiments because the seismic energy that is transmitted is broadband and well characterized. This strategy has been recently applied at Solfatara volcano (Bruno et al. 2017), Yellowstone (Brandon Schmandt, pers. Comm.), and is proposed at the summit of Kilauea in 2023 (Roger Denlinger, pers. Comm.). Creative uses of active sources, natural earthquake sources, and ambient noise in combination with large numbers of nodes



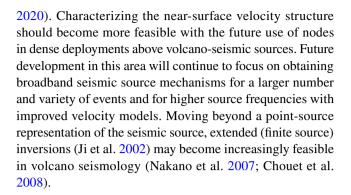
or fiber optic cables will continue to sharpen our image of the subvolcanic structure for decades to come.

# **Tracking magma dynamics**

As magma, magmatic gases, and subsurface fluids move through the crust, they may change local stresses or build up pressure that is released in the form of earthquakes and/ or tremor. In the past decade, one well-demonstrated new technique is the use of network-wide matched filtering, using larger earthquakes to detect smaller earthquakes. Matched filtering combined with high-precision earthquake location studies of swarms at several volcanoes (e.g., Shelly and Hill 2011; Matoza et al. 2014; Shelly et al. 2015; Hotovec-Ellis et al. 2018; Wech et al. 2020) has shown that the small earthquakes connect the dots between the larger earthquakes, showing us details of magma and fluid migration that aren't obvious using the standard seismic catalog alone.

Especially during times of unrest or eruption, much of the seismic energy release may be in the form of tremor, long-period or very-long period earthquakes; those types of events often attributed to fluid and gas movement through the crust. Yet, there remains ambiguity in the source processes responsible for such events, which is especially problematic in the midst of an unrest sequence when assessing the volcanic hazard is critical. The past decade has seen advances in our ability to detect and locate some of these nontraditional sources (e.g., Dawson et al. 2010; O'Brien et al. 2011; Haney 2014; Soubestre et al. 2018), and when interpreted within the context of a well-determined conceptual model, these advances have improved our understanding of magma dynamics.

Understanding the source mechanisms of earthquakes within a period of unrest can give critical insights into important components of the magmatic plumbing system (such as a geometrical conduit discontinuity). Source mechanism solutions have become increasingly available, especially for larger earthquakes and/or very long periods (e.g., Chouet and Dawson 2011; Agústsdóttir et al. 2019; Roman et al. 2021; Alvizuri et al. 2021). Polarity-derived source mechanisms can be resolved at smaller magnitudes by using the sign of the cross-correlation coefficient of similar events or by stacking (Shelly et al. 2016; Wech et al. 2020), and in areas with improved constraints on structure and velocity (see above), full-waveform inversion has become possible on increasingly smaller events by detecting and stacking similar events (Matoza et al. 2015; Lyons et al. 2016). On the other hand, extending waveform inversion to higher frequencies in the LP band (0.5 to 5 Hz) will rely on the ability to create Green's functions that accurately take into account topography and small-scale velocity heterogeneities, especially in the shallowest hundreds of meters (Gabrielli et al.



## Insights into near-surface processes

Shallow volcanic processes such as fissuring, explosions, and surface flows can pose immediate hazards to nearby populations and infrastructure while also creating infrasonic waves in the atmosphere (Matoza et al. 2019; Watson et al. (n.d.)). Combining seismic and infrasound observations has been fruitful for understanding near-surface processes (Matoza et al. 2009; Lyons et al. 2016; Allstadt et al. 2018; McKee et al. 2018; Neal et al. 2019; Fee et al. 2021), and atmospheric propagation conditions commonly permit remote detection (> 250 km) of large explosive eruptions (Matoza et al. 2011, 2017; De Angelis et al. 2012). There has been significant exploration of the effects of the atmosphere and topography on recorded infrasound waveforms in the last 10 years, which has demonstrated the need to consider topography especially at local (<15 km) to regional (15–250 km) distances (Kim et al. 2015) and illustrated the utility and present limitations of operational atmospheric models for understanding infrasound recording in the far field (Schwaiger et al. 2019). Taken together, these advances have allowed study into more sophisticated explosive eruption source models (Matoza et al. 2013; Haney et al. 2018). A better understanding of the explosion source type and impacts on recorded waveforms holds the promise in the future of making infrasound a useful tool for estimating the mass discharge rate of an explosion, a critical component in ash modeling and hazard assessment (e.g. Lamb et al. 2015; Fee et al. 2017; Perttu et al. 2020).

Many types of surface flows (avalanches, rockfall, debris flows) are recorded both seismically and infrasonically and represent a type of volcanic hazard that is independent of unrest. Recent observations of debris flows with infrasound (e.g., Kogelnig et al. 2014; Johnson and Palma 2015; Marchetti et al. 2019) illustrate the utility of infrasound to record debris flows and, along with seismic instrumentation, can form the basis for lahar and debris flow warning systems. While debris flow detection is feasible in an operational setting, calculating volumes and other flow characteristics



Bulletin of Volcanology (2022) 84:26 Page 5 of 10 26

represents significant challenges moving forward (Allstadt et al. 2018).

## **Advances in computing**

The rise in availability of cloud and cluster computing resources, as well as continued improvements in personal computing, has enabled the scale of modeling complexity and processing of large volcanic datasets to expand; however, large volumes of data generated by new technologies, such as nodes and DAS, currently present problems for data archiving, processing, and sharing. Emerging techniques in data processing can now produce additional time series (e.g., seismic velocity change from ambient noise interferometry (Brenguier et al. 2008)) to supplement traditional seismic monitoring. Further, Green's functions and synthetic seismograms are being extended to higher frequencies, improving FWI tomography and full moment tensor inversions of seismic and infrasound data. Following broader trends in the software community, many codes for techniques discussed in this paper are open source and freely available. This represents a huge step forward in volcano seismology for two reasons: (1) techniques can be more easily applied and evaluated on additional eruption data, and (2) opensource codes have a better chance of being operationalized in an observatory environment, potentially improving realtime eruption forecasts. The inclusion of code specifically designed to reproduce published results (e.g. Jupyter Notebooks) is also an exciting recent trend.

During unrest, high earthquake rates can easily overwhelm analysts and offer an opportunity for automated techniques, including machine learning, to locate and classify earthquake signals. In the 2010s, there was a revolution in machine learning that has enabled the development of new methods and applications with the use of industry standard open-source libraries (e.g., Scikit-learn, Pedregosa et al. 2011; TensorFlow, Abadi et al. 2015; PyTorch, Paszke et al. 2019). While machine learning approaches have been used previously in volcano seismology for event classification (e.g., Falsaperla et al. 1996; Benítez et al. 2007; Hibert et al. 2017) and detection (Dawson et al. 2010), differences in station density, local path effects, and event definitions between volcanic centers have previously limited the widespread application of machine learning despite the increasing availability of computational resources (see Carniel and Raquel Guzmán 2021, for an in-depth review). Recent analyses of synthetic datasets have been used with success to create new generic detectors and locators that hold the promise to perform well in high-event rate environments where standard pickers break down (e.g,. Zhu and Beroza (2019); Ross et al. 2019; Walter et al. 2021). Another approach simplifies the creation of a training dataset by using the existing seismic catalog in Hawaii for a convolutional neural network to detect and locate earthquakes (Shen and Shen 2021). Both approaches have open-source codes available, making their application to other systems simpler (Walter et al. 2021; Shen and Shen 2021). Automated earthquake classification using machine learning has seen advances in multistation approaches (Maggi et al. 2017) and multi-volcano approaches (Bueno et al. 2020; Cortés et al. 2021).

The next decade (2020-2029) of volcano seismology will inescapably include machine learning, applied to a variety of problems using open-source codes on more readily available high-performance computing (HPC) resources. Still, at present, machine learning remains a sophisticated type of pattern matching and thus is not sufficient by itself without also incorporating an understanding of fundamental underlying physical processes that give rise to seismicity.

### **New datasets**

Over the past decade, advances in low-power electronics, compact broadband instruments and recording systems, and direct burial instruments have accelerated the installation of a wide range of instrumentation at a broader suite of volcanoes, such as broadband seismometers, infrasound, and real-time GNSS (Fig. 1). Within the USA and a few other localities, real-time data are available publicly within a few seconds of being acquired. The utility of high-quality, realtime data availability was most recently illustrated during the 2018 Kīlauea eruption, where publications have been varied and numerous. The proliferation of diverse and highquality instrumentation has the potential to provide more high-quality datasets for more unrest and eruption sequences on a range of different volcanoes. While this represents an opportunity for scientists to apply their favorite algorithms, it is important to coordinate with the individuals or groups with which the data originated. Communication will be important to enable collaboration and prevent duplicate efforts between groups with common interests and efforts. The next 10 years will inevitably see more instrumentation density on a broader range of volcanoes and installation of new equipment. This instrumentation will ideally act as a backbone for large collaborative community experiments at volcanoes of interest. Challenges also remain in the timeliness of instrument deployments during periods of unrest, especially at undermonitored volcanoes.

### Summary

Improving volcanic forecasts is a goal that underpins much of volcano seismology. Advances in our understanding of the structure of the magmatic plumbing system and



improved constraints on the processes within that system can feed into the development of a conceptual model that is useful for forecasting, which will have the most impact on the short-term forecasts of activity on wellinstrumented volcanoes. Machine learning techniques will help in improving short-term forecasts; however, to extend the forecast window beyond our current capabilities, the magmatic system constraints from volcano seismology need to be incorporated with constraints from other disciplines into physics-based models (Chouet and Matoza 2013; Manga et al. 2017) (Fig. 2). Contributions from laboratory experiments and field observations will also elucidate plausible source mechanisms (e.g.,, Kendrick et al. 2014; Arciniega-Ceballos et al. 2015; Capponi et al. 2017; Spina et al. 2018). While there are common characteristics at many volcanoes, each is unique with its own unrest and eruptive characteristics. Physics-based models will be needed to capture these differences and attempt to understand what is going on during the inter-eruptive time periods between the end of the last eruption and the start of precursory unrest.

The next 10 years of volcano seismology promise to take advantage of several broader trends in hardware technology, open-source software development, and high-performance computing resources to push our understanding of volcanoes forward. There currently exists a gap between those techniques published in the literature and those operationalized in an observatory environment. HPC and open-source software concepts will help to close the gap between the research and operational worlds, eventually improving our ability to provide accurate and timely forecasts of volcanic activity.

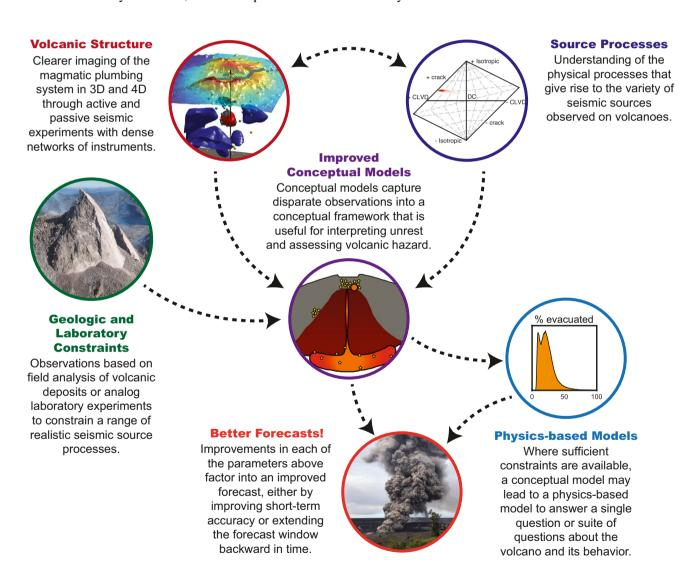


Fig. 2 Flowchart showing how the different constraints of volcano seismicity integrate into a better forecast of volcanic activity. Volcanic structure image from Heath et al. (2015). Source process figure

from Wech et al. (2020). Physics-based models image modified from Anderson et al. (2019). Photographs are courtesy of the USGS



Bulletin of Volcanology (2022) 84:26 Page 7 of 10 26

Acknowledgements The authors would like to acknowledge the reviews by Diana Roman, Matt Haney, and an anonymous reviewer. Their thoughtful comments led to a better paper. We would also like to thank the editors for the invitation to give our opinions on what is new and exciting. RSM was supported by NSF grants EAR-1446543 and EAR-1847736. WT would like to thank GIS ninja Joe Bard for assistance with the Antarctica DEM. Station locations were extracted from IRIS web services (https://service.iris.edu/), including the following networks: (1) MSH nodes (1D); (2) Tomo Erebus (ZW; Zandomeneghi et al. 2010; Zandomeneghi et al. 2013); (3) the Alaska Volcano Observatory Stations (AV; AVO 1988); and (4) the Alaska Earthquake Center (AK; AEC 1987).

### References

- Abadi M, Agarwal A, Barham P, Brevdo E, Chen Z, Citro C, Corrado GS, Andy Davis A, Dean J, Devin M, Ghemawat S, Goodfellow I, Harp A, Irving G, Isard M, Jozefowicz R, Jia Y, Kaiser L, Kudlur M, Levenberg J, Mané D, Schuster M, Monga R, Moore S, Murray D, Olah C, Shlens J, Steiner B, Sutskever I, Talwar K, Tucker P, Vanhoucke V, Vasudevan V, Viégas F, Vinyals O, Warden P, Wattenberg M, Wicke M, Yu Y, Zheng X (2015) TensorFlow: large-scale machine learning on heterogeneous systems, software available from https://www.tensorflow.org/about/bib
- Ágústsdóttir T, Winder T, Woods J, White RS, Greenfield T, Brandsdóttir B (2019) Intense seismicity during the 2014–2015 Bárðarbunga-Holuhraun rifting event, Iceland, reveals the nature of dike-induced earthquakes and caldera collapse mechanisms. J Geophys Res Solid Earth 124(8):2018JB016010. https://doi.org/10.1029/2018JB016010
- Ajo-Franklin JB, Dou S, Lindsey NJ, Monga I, Tracy C, Robertson M, Rodriguez Tribaldos V, Ulrich C, Freifeld B, Daley T, Li X (2019) Distributed acoustic sensing using dark fiber for near-surface characterization and broadband seismic event detection. Sci Rep 9(1):1328. https://doi.org/10.1038/s41598-018-36675-8
- Alaska Earthquake Center, Univ. of Alaska Fairbanks (1987) *Alaska Regional Network* [data set]. International Federation of Digital Seismograph Networks. https://doi.org/10.7914/SN/AK
- Alaska Volcano Observatory/USGS (1988) Alaska Volcano Observatory [data set]. International Federation of Digital Seismograph Networks. https://doi.org/10.7914/SN/AV
- Allstadt KE, Matoza RS, Lockhart AB, Moran SC, Caplan-Auerbach J, Haney MM, Thelen WA, Malone SD (2018) Seismic and acoustic signatures of surficial mass movements at volcanoes. J Volcanol Geoth Res 364:76–106. https://doi.org/10.1016/j.jvolgeores.2018.09.007
- Alvizuri CR, Matoza RS, Okubo PG (2021) Earthquake collapse mechanisms and periodic, migrating seismicity during the 2018 summit collapse at K<sup>-</sup> ılauea caldera. Earth Planet Sci Lett 562:116819. https://doi.org/10.1016/j.epsl.2021.116819
- Anderson KR, Johanson IA, Patrick MR, Gu M, Segall P, Poland MP, Montgomery-Brown EK, Miklius A (2019) Magma reservoir failure and the onset of caldera collapse at Kīlauea volcano in 2018. Science, 366 (6470). https://doi.org/10.1126/science.aaz18 22
- Aoki Y, Takeo M, Aoyama H, Fujimatsu J, Matsumoto S, Miyamachi H, Yamawaki T (2009) P-wave velocity structure beneath Asama volcano, Japan, inferred from active source seismic experiment. J Volcanol Geotherm Res 187(3):272–277. https://doi.org/10.1016/j.jvolgeores.2009.09.004
- Arciniega-Ceballos A, Alatorre-Ibargüengoitia M, Scheu B, Dingwell DB (2015) Analysis of source characteristics of experimental gas burst and fragmentation explosions generated by rapid

- decompression of volcanic rocks. J Geophys Res Solid Earth 120(7):5104–5116. https://doi.org/10.1002/2014JB011810
- Arnulf AF, Harding AJ, Singh SC, Kent GM, Crawford W (2012) Fine-scale velocity structure of upper oceanic crust from full wave-form inversion of downward continued seismic reflection data at the Lucky Strike volcano, Mid-Atlantic Ridge. Geophys Res Lett 39 (8). https://doi.org/10.1029/2012GL051064
- Arnulf AF, Harding AJ, Kent GM, Carbotte SM, Canales JP, Nedimović MR (2014) Anatomy of an active submarine volcano. Geology 42(8):655–658. https://doi.org/10.1130/G35629.1
- Beachly MW, Hooft EEE, Toomey DR, Waite GP (2012) Upper crustal structure of Newberry volcano from P-wave tomography and finite difference waveform modeling. J Geophys Res B Solid Earth 117(B10):1–17. https://doi.org/10.1029/2012JB009458
- Benítez C, Ramírez J, Segura JC, Rubio A, Ibañez JM, Almendros J, García-Yeguas A, Cortés G (2007) Continuous HMM-based seismic event classification at Deception Island, Antartica. IEEE Trans Geosci Remotesens 45(1):138–147
- Brenguier F, Shapiro NM, Campillo M, Ferrazzini V, Duputel Z, Coutant O, Nercessian A (2008) Towards forecasting volcanic eruptions using seismic noise. Nat Geosci 1:126–130. https://doi.org/10.1038/ngeo104
- Bruno PPG, Maraio S, Festa G (2017) The shallow structure of Solfatara volcano, Italy, revealed by dense, wide-aperture seismic profiling. Sci Rep, 7 (1). https://doi.org/10.1038/s41598-017-17589-3
- Bueno A, Benitez C, De Angelis S, Diaz Moreno A, Ibanez JM (2020) Volcano-seismic transfer learning and uncertainty quantification with Bayesian neural networks. IEEE Trans Geosci Remote Sens 58(2):892–902. https://doi.org/10.1109/TGRS.2019.2941494
- Capponi A, Lane SJ, James MR (2017) The implications of gas slug ascent in a stratified magma for acoustic and ground deformation source mechanisms in Strombolian eruptions. Earth Planet Sci Lett 468:101–111. https://doi.org/10.1016/j.epsl.2017.04.008
- Carbotte SM, Marjanović M, Arnulf AF, Nedimović MR, Canales JP, Arnoux GM (2021) Stacked magma lenses beneath mid-ocean ridges: insights from new seismic observations and synthesis with prior geophysical and geologic findings. Journal of Geophysical Research: Solid Earth, 126(4). https://doi.org/10.1029/ 2020JB021434
- Carniel R, Raquel Guzmán S (2021) Machine learning in volcanology: a review. In Updates in Volcanology - Transdisciplinary Nature of Volcano Science. IntechOpen. https://doi.org/10.5772/intechopen.94217
- Chouet B, Dawson P (2011) Shallow conduit system at Kilauea volcano, Hawaii, revealed by seismic signals associated with degassing bursts. J Geophys Res, 116(B12). https://doi.org/10.1029/ 2011JB008677
- Chouet B, Dawson P, Martini M (2008) Shallow-conduit dynamics at Stromboli volcano, Italy,imaged from waveform inversions, in fluid motions in volcanic conduits: a source of seismic and acoustic signals, eds Lane SJ, Gilbert JS, Geological Society, London, Special Publications vol. 307(1), pp. 57–84, https://doi.org/10.1144/SP307.5
- Chouet BA, Matoza RS (2013) A multi-decadal view of seismic methods for detecting precursors of magma movement and eruption. J Volcanol Geoth Res 252:108–175. https://doi.org/10.1016/j.jvolgeores.2012.11.013
- Cortés G, Carniel R, Lesage P, Mendoza MÁ, Della Lucia I (2021) Practical volcano-independent recognition of seismic events: VULCAN.ears project. Front Earth Sci 8(January):1–11. https://doi.org/10.3389/feart.2020.616676
- Currenti G, Jousset P, Napoli R, Krawczyk C, Weber M (2021) On the comparison of strain measurements from fibre optics with a dense seismometer array at Etna volcano (Italy). Solid Earth 12(4):993–1003. https://doi.org/10.5194/se-12-993-2021



26 Page 8 of 10 Bulletin of Volcanology (2022) 84:26

- Dawson P, Benítez M, Chouet B, Wilson D (2010) Monitoring verylong-period seismicity at Kilauea volcano, Hawaii. Geophys Res Lett, 37, L18306.https://doi.org/10.1029/2010GL044418
- De Angelis S, Fee D, Haney M, Schneider D (2012) Detecting hidden volcanic explosions from Mt. Cleveland volcano, Alaska with infrasound and ground-coupled airwaves. Geophys Res Lett, 39(21), L21312. http://www.agu.org/pubs/crossref/2012/2012GL053635.shtml
- Eaton JP, Murata KJ (1960) How volcanoes grow. Science 132(3432):925-938
- Falsaperla S, Graziani S, Nunnari G, Spampinato S (1996) Automatic classification of volcanic earthquakes by using multi-layered neural networks. Nat Hazards 13(3):205–228
- Fee D, Izbekov P, Kim K, Yokoo A, Lopez T, Prata F, Kazahaya R, Nakamichi H, Iguchi M (2017) Eruption mass estimation using infrasound waveform inversion and ash and gas measurements: evaluation at Sakurajima volcano, Japan. Earth Planet Sci Lett 480:42–52. https://doi.org/10.1016/j.epsl.2017.09.043
- Fee D, Toney L, Kim K, Sanderson RW, Jezzi AM, Matoza RS, De Angelis S, Jolly AD, Lyons JJ, Haney MM (2021) Local explosion detection and infrasound localization by reverse time migration using 3-D finite-difference wave propagation. Front Earth Sci 9:620813. https://doi.org/10.3389/feart.2021.620813
- Flinders AF, Shen Y (2017) Seismic evidence for a possible deep crustal hot zone beneath Southwest Washington. Sci Rep 7(1):7400. https://doi.org/10.1038/s41598-017-07123-w
- Gabrielli S, De Siena L, Napolitano F, Del Pezzo E (2020) Understanding seismic path biases and magmatic activity at Mount St Helens volcano before its 2004 eruption. Geophys J Int 222(1):169–188. https://doi.org/10.1093/gji/ggaa154
- Garcia Susana I (2017) "Investigation of earthquake and geyser activity from short-term nodal array deployment centered at Old Faithful geyser". Open Access Theses Dissertations. 456. https://digitalcommons.utep.edu/open\_etd/456. Accessed 15 July 2021
- Green RG, Sens-Schönfelder C, Shapiro N, Koulakov I, Tilmann F, Dreiling J, Luehr B, Jakovlev A, Abkadyrov I, Droznin D, Gordeev E (2020) Magmatic and sedimentary structure beneath the Klyuchevskoy Volcanic Group, Kamchatka, from ambient noise tomography. J Geophys Res Solid Earth, 125(3). https://doi.org/10.1029/2019JB018900
- Haney MM (2014) Backprojection of volcanic tremor. Geophys Res Lett 41(6):1923–1928. https://doi.org/10.1002/2013GL058836
- Haney MM, Matoza RS, Fee D, Aldridge DF (2018) Seismic equivalents of volcanic jet scaling laws and multipoles in acoustics. Geophys J Int 213(1):623–636. https://doi.org/10.1093/gji/ggx554
- Hansen SM, Schmandt B (2015) Automated detection and location of microseismicity at Mount St. Helens with a large-N geophone array. Geophys Res Lett 42(18):7390–7397. https://doi.org/10.1002/2015GL064848
- Heath BA, Hooft EE, Toomey DR, Bezada MJ (2015) Imaging the magmatic system of Newberry volcano using joint active source and teleseismic tomography. Geochem Geophys Geosyst 16(12):4433–4448. https://doi.org/10.1002/2015GC0061 29
- Heath BA, Hooft EE, Toomey DR (2018) Autocorrelation of the seismic wavefield at Newberry volcano: reflections from the magmatic and geothermal systems. Geophys Res Lett 45(5):2311–2318. https://doi.org/10.1002/2017GL076706
- Hibert C, Provost F, Malet JP, Maggi A, Stumpf A, Ferrazzini V (2017) Automatic identification of rockfalls and volcano-tectonic earthquakes at the Piton de la Fournaise volcano using a random forest algorithm. J Volcanol Geoth Res 340:130–142. https://doi.org/10.1016/j.jvolgeores.2017.04.015

- Hotovec-Ellis AJ, Shelly DR, Hill DP, Pitt AM, Dawson PB, Chouet BA (2018) Deep fluid pathways beneath mammoth mountain, California, illuminated by migrating earthquake swarms. Sci Adv 4(8):1–8. https://doi.org/10.1126/sciadv.aat5258
- Howat IM, Porter C, Smith BE, Noh M-J, Morin P (2019) The Reference Elevation Model of Antarctica. Cryosphere 13:665–674. https://doi.org/10.5194/tc-13-665-2019
- Janiszewski HA, Wagner LS, Roman DC (2020) Aseismic mid-crustal magma reservoir at Cleveland volcano imaged through novel receiver function analyses. Sci Rep 10 (1). https://doi.org/10. 1038/s41598-020-58589-0
- Jaxybulatov K, Shapiro NM, Koulakov I, Mordret A, Landès M, Sens-Schönfelder C (2014) A large magmatic sill complex beneath the Toba caldera. Science 346(6209):617–619. https://doi.org/ 10.1126/science.1258582
- Ji C, Wald DJ, Helmberger DV (2002) Source description of the 1999 Hector Mine, California, earthquake, part II: complexity of slip history. Bull Seismol Soc Am 92(4):1208–1226. https://doi.org/ 10.1785/0120000917
- Johnson JB, Palma JL (2015) Lahar infrasound associated with Volcán Villarrica's 3 March 2015 eruption. 6324–6331. https://doi.org/ 10.1002/2015GL065024
- Jousset P, Reinsch T, Ryberg T, Blanck H, Clarke A, Aghayev R, Hersir GP, Henninges J, Weber M, Krawczyk CM (2018) Dynamic strain determination using fibre-optic cables allows imaging of seismological and structural features. Nat Commun 9:2509. https://doi.org/10.1038/s41467-018-04860-y
- Kawakatsu H, Yamamoto M (2015) Volcano seismology. In Treatise on Geophysics (pp. 389–419). Elsevier. https://doi.org/10.1016/ B978-0-444-53802-4.00081-6
- Keho TH, Kelamis PG (2012) Focus on land seismic technology: the near-surface challenge. Leading Edge 31(1):62–68. https://doi. org/10.1190/1.3679329
- Kendrick JE, Lavallée Y, Hirose T, Di Toro G, Hornby AJ, De Angelis S, Dingwell DB (2014) Volcanic drumbeat seismicity caused by stick-slip motion and magmatic frictional melting. Nat Geosci 7(6):438–442. https://doi.org/10.1038/ngeo2146
- Kim K, Fee D, Yokoo A, Lees JM (2015) Acoustic source inversion to estimate volume flux from volcanic explosions. Geophys Res Lett 42(13):5243–5249. https://doi.org/10.1002/2015GL064466
- Kiser E, Palomeras I, Levander A, Zelt C, Harder S, Schmandt B, Hansen S, Creager K, Ulberg C (2016) Magma reservoirs from the upper crust to the Moho inferred from high-resolution Vp and Vs models beneath Mount St Helens, Washington State, USA. Geology 44(6):G37591.1. https://doi.org/10.1130/G37591.1
- Klaasen, S.A., Paitz, P., Lindner, N., Dettmer, J., & Fichtner, A. (2021). Glacial Environments—Mount Meager, British Columbia. Journal of Geophysical Research: Solid Earth, 126(11).
- Kogelnig A, Hübl J, Suriñach E, Vilajosana I, McArdell BW (2014) Infrasound produced by debris flow: propagation and frequency content evolution. Nat Hazards 70(3):1713–1733. https://doi.org/ 10.1007/s11069-011-9741-8
- Koulakov I, Gordeev EI, Dobretsov NL, Vernikovsky VA, Senyukov S, Jakovlev A, Jaxybulatov K (2013) Rapid changes in magma storage beneath the Klyuchevskoy group of volcanoes inferred from time-dependent seismic tomography. J Volcanol Geoth Res 263:75–91. https://doi.org/10.1016/j.jvolgeores.2012.10.014
- Koulakov I, Shapiro N (2021) Seismic tomography of volcanoes. In Encyclopedia of Earthquake Engineering: Vol. d (pp. 1–18). Springer Berlin Heidelberg. https://doi.org/10.1007/978-3-642-36197-5\_51-1
- Koulakov I, Vargas CA (2018) Evolution of the magma conduit beneath the Galeras volcano inferred from repeated seismic tomography. Geophys Res Lett 45(15):7514–7522. https://doi.org/10.1029/ 2018GL078850



Bulletin of Volcanology (2022) 84:26 Page 9 of 10 26

Lamb OD, De Angelis S, Lavallée Y (2015) Using infrasound to constrain ash plume rise. J Appl Volcanol 4(1):20. https://doi.org/10.1186/s13617-015-0038-6

- Lees JM (2007) Seismic tomography of magmatic systems; large silicic magma systems. J Volcanol Geotherm Res, 167(1–4), 37–56. https://doi.org/10.1016/j.jvolgeores.2007.06.008
- Lin G, Shearer PM, Matoza RS, Okubo PG, Amelung F (2014) Three-dimensional seismic velocity structure of Mauna Loa and Kilauea volcanoes in Hawaii from local seismic tomography. J Geophys Res Solid Earth 119(5):4377–4392. https://doi.org/10. 1002/2013JB010820
- Lindsey NJ, Martin ER, Dreger DS, Freifeld B, Cole S, James SR, Biondi BL, Ajo-Franklin JB (2017) Fiber-optic network observations of earthquake wavefields. Geophys Res Lett, 44(23). https:// doi.org/10.1002/2017GL075722
- Lyons JJ, Haney MM, Werner C, Kelly P, Patrick M, Kern C, Trusdell F (2016) Long period seismicity and very long period infrasound driven by shallow magmatic degassing at Mount Pagan, Mariana Islands. J Geophys Res Solid Earth 121(1):188–209. https://doi.org/10.1002/2015JB012490
- Iyer, H.M., Dawson, P.B. (1993) Imaging volcanoes using teleseismic tomography. In: Iyer, H.M., Hirahara, K. (Eds.), Seismic Tomography: Theory and Practice. Chapman and Hall, Chapter 17, 466–492
- Maggi A, Ferrazzini V, Hibert C, Beauducel F, Boissier P, Amemoutou A (2017) Implementation of a multistation approach for automated event classification at Piton de la Fournaise volcano. Seismol Res Lett 88(3):878–891. https://doi.org/10.1785/02201 60189
- Manga M, Carn SA, Cashman KV, Clarke AB, Connor CB, Cooper KM, Fischer T, Houghton B, Johnson JB, Plank TA, Roman DC, Segall P, McNutt S, Whitney G, Arscott RL, Cameron C, Ewing RC, Harden CP, Harrison TM, ... Chappetta RM (2017) Volcanic eruptions and their repose, unrest, precursors, and timing. Washington, DC: the National Academies Press. https://doi.org/10.17226/24650
- Marchetti E, Walter F, Barfucci G, Genco R, Wenner M, Ripepe M, McArdell B, Price C (2019) Infrasound array analysis of debris flow activity and implication for early warning. J Geophys Res Earth Surf 124(2):567–587. https://doi.org/10.1029/2018JF0047
- Matoza RS, Chouet BA, Dawson PB, Shearer PM, Haney MM, Waite GP, Moran SC, Mikesell TD (2015) Source mechanism of small long-period events at Mount St. Helens in July 2005 using template matching, phase-weighted stacking, and full-waveform inversion. J Geophys Res 120(9):6351–6364. https://doi.org/10.1002/2015JB012279
- Matoza RS, Garcés MA, Chouet BA, D'Auria L, Hedlin MAH, De Groot Hedlin C, Waite GP (2009) The source of infrasound associated with long-period events at Mount St. Helens. J Geophys Res 114 (B4). https://doi.org/10.1029/2008JB006128
- Matoza RS, Fee D, Neilsen TB, Gee KL, Ogden DE (2013) Aeroacoustics of volcanic jets: acoustic power estimation and jet velocity dependence. J Geophys Res Solid Earth 118:6269–6284. https://doi.org/10.1002/2013JB010303
- Matoza R, Fee D, Green D, Mialle P (2019) Volcano infrasound and the International Monitoring System, in "infrasound monitoring for atmospheric studies: challenges in middle-atmosphere dynamics and societal benefits", ed. A. Le Pichon, E. Blanc, and A. Hauchecorne, Ch 33, pp 1023–1077 Springer, Cham, https://doi. org/10.1007/978-3-319-75140-5\_33, ISBN:978-3-319-75140-5
- Matoza RS, Green DN, Le Pichon A, Shearer PM, Fee D, Mialle P, Ceranna L (2017) Automated detection and cataloging of global explosive volcanism using the International Monitoring System infrasound network. J Geophys Res Solid Earth 122:2946–2971. https://doi.org/10.1002/2016JB013356

- Matoza RS, Le Pichon A, Vergoz J, Herry P, Lalande JM, ilLee H, Che IY, Rybin A (2011) Infrasonic observations of the June 2009 Sarychev Peak eruption, Kuril Islands: implications for infrasonic monitoring of remote explosive volcanism. J Volcanol Geotherm Res 200(12):35–48. https://doi.org/10.1016/j.jvolgeores.2010.11.022
- Matoza RS, Shearer PM, Okubo PG (2014) High-precision relocation of long-period events beneath the summit region of Kilauea volcano, Hawai'i, from 1986 to 2009. Geophys Res Lett 3413–3421:41. https://doi.org/10.1002/2014GL059819
- McNutt SR, Roman DC (2015) Volcanic seismicity. In The Encyclopedia of Volcanoes (Second Edi). Elsevier Inc. https://doi.org/10.1016/b978-0-12-385938-9.00059-6
- McKee K, Fee D, Haney M, Matoza RS, Lyons J (2018) Infrasound signal detection and back azimuth estimation using ground-coupled airwaves on a seismo-acoustic sensor pair. J Geophys Res Solid Earth 123(8):6826–6844. https://doi.org/10.1029/2017JB015132
- Miller D, Bennington N, Haney M, Bedrosian P, Key K, Thurber C, Hart L, Ohlendorf S (2020) Linking magma storage and ascent to eruption volume and composition at an arc caldera. Geophys Res Lett, 47 (14). https://doi.org/10.1029/2020GL088122
- Minakami, T (1960) Fundamental reserach for predicting volcanic eruptions, Part 1. Bulletin of the Earthquake Research Institute, University of Tokyo. Volume 38, 497–544. https://doi.org/10.15083/0000033840
- Nagaoka Y, Nishida K, Aoki Y, Takeo M, Ohminato T (2012) Seismic imaging of magma chamber beneath an active volcano. Earth Planet Sci Lett 333–334:1–8. https://doi.org/10.1016/j.epsl.2012. 03.034
- Nakano M, Kumagai H, Chouet B, Dawson P (2007) Waveform inversion of volcano-seismic signals for an extended source. J Geophys Res-Solid Earth 112(B2):B02306
- Neal CA, Brantley SR, Antolik L, Babb JL, Burgess M, Calles K, Cappos M, Chang JC, Conway S, Desmither L, Dotray P, Elias T, Fukunaga P, Fuke S, Johanson IA, Kamibayashi K, Kauahikaua J, Lee RL, Pekalib S, ... Damby D (2019) The 2018 rift eruption and summit collapse of Kīlauea volcano. Science, 363 (6425), 367–374. https://doi.org/10.1126/science.aav7046
- Neuberg JW (2011) Earthquakes, Volcanogenic (Issue January 2011, pp. 261–269). https://doi.org/10.1007/978-90-481-8702-7\_159
- Nishimura T, Emoto K, Nakahara H, Miura S, Yamamoto M, Sugimura S, Ishikawa A, Kimura T (2021) Source location of volcanic earthquakes and subsurface characterization using fiber-optic cable and distributed acoustic sensing system. Sci Rep, 11 (1). https://doi.org/10.1038/s41598-021-85621-8
- Nishimura T, Iguchi M (2011) Volcanic Earthquakes and Tremor in Japan. Kyoto University Press
- O'Brien GS, Lokmer I, De Barros L, Bean CJ, Saccorotti G, Metaxian JP, Patane D (2011) Time reverse location of seismic long-period events recorded on Mt Etna. Geophys J Int 184(1):452–462. https://doi.org/10.1111/j.1365-246X.2010.04851.x
- Omori, F (1911) The Usu-san eruption and earthquake and elevation phenomena. Bulletin of the Imperial Earthquake Investigation Committee 5, 1–38
- Paszke A, Gross S, Massa F, Lerer A, Bradbury J, Chanan G, Killeen T, Lin Z, Gimelshein N, Antiga L, Desmaison A, Kopf A, Yang E, DeVito Z, Raison M, Tejani A, Chilamkurthy S, Steiner B, Fang L, ... Chintala S (2019) PyTorch: an imperative style, high-performance deep learning library. In Wallach H, Larochelle H, Beygelzimer A, d'Alché-Buc F, Fox E, Garnett R (Eds.), Advances in Neural Information Processing Systems 32 (pp. 8024–8035
- Pedregosa F, Varoquaux G, Gramfort A, Michel V, Thirion B, Grisel O, Blondel M, Prettenhofer P, Weiss R, Dubourg V, Vanderplas J, Passos A, Cournapeau D, Brucher M, Perrot M, Duchesnay É (2011) Scikit-learn: Machine Learning in Python. J Mach Learn



26 Page 10 of 10 Bulletin of Volcanology (2022) 84:26

- Res, 12(85), 2825–2830. http://jmlr.org/papers/v12/pedregosal 1a.html. Accessed 18 July 2021
- Perttu A, Taisne B, De Angelis S, Assink JD, Tailpied D, Williams RA (2020) Estimates of plume height from infrasound for regional volcano monitoring. J Volcanol Geoth Res 402:106997. https://doi.org/10.1016/j.jvolgeores.2020.106997
- Portner DE, Wagner LS, Janiszewski HA, Roman DC, Power JA (2020) Ps-P tomography of a midcrustal magma reservoir beneath Cleveland volcano, Alaska. Geophys Res Lett, 47(22). https://doi.org/10.1029/2020GL090406
- Roman DC, Soldati A, Dingwell DB, Houghton BF, Shiro BR (2021) Earthquakes indicated magma viscosity during Kīlauea's 2018 eruption. Nature 592(7853):237–241. https://doi.org/10.1038/ s41586-021-03400-x
- Ross ZE, Yue Y, Meier MA, Hauksson E, Heaton TH (2019) PhaseLink: a deep learning approach to seismic phase association. J Geophys Res Solid Earth 124(1):856–869. https://doi.org/ 10.1029/2018JB016674
- Saccorotti G, Lokmer I (2021) A review of seismic methods for monitoring and understanding active volcanoes. In Forecasting and Planning for Volcanic Hazards, Risks, and Disasters. Elsevier Inc. https://doi.org/10.1016/b978-0-12-818082-2.00002-0
- Schwaiger HF, Iezzi AM, Fee D (2019) AVO-G2S: A modified, open-source hround-to-space atmospheric specification for infrasound modeling. Comput Geosci 125(November 2018):90–97. https://doi.org/10.1016/j.cageo.2018.12.013
- Shelly DR, Hardebeck JL, Ellsworth WL, Hill DP (2016) A new strategy for earthquake focal mechanisms using waveform-correlation-derived relative polarities and cluster analysis: application to the 2014 Long Valley Caldera earthquake swarm. J Geophys Res Solid Earth 121(12):8622–8641. https://doi.org/10.1002/2016JB013437
- Shelly DR, Hill DP (2011) Migrating swarms of brittle-failure earthquakes in the lower crust beneath Mammoth Mountain, California. Geophys Res Lett 38(20):6. https://doi.org/10.1029/2011G L049336
- Shelly DR, Taira T, Prejean SG, Hill DP, Dreger DS (2015) Fluid-faulting interactions: fracture-mesh and fault-valve behavior in the February 2014 Mammoth Mountain, California, earthquake swarm. Geophys Res Lett 42(14):5803–5812. https://doi.org/10.1002/2015GL064325
- Sheriff RE, Geldart LP (1995) Exploration Seismology (2nd ed.). Cambridge University Press. https://doi.org/10.1017/CBO9781139 168359
- Shen H, Shen Y (2021) Array-based convolutional neural networks for automatic detection and 4D localization of earthquakes in Hawai'i. Seismol Res Lett. https://doi.org/10.1785/0220200419
- Soubestre J, Shapiro NM, Seydoux L, de Rosny J, Droznin DV, Ya Droznina S, Senyukov SL, Gordeev EI (2018) Network-based detection and classification of seismovolcanic tremors: example from the Klyuchevskoy Volcanic Group in Kamchatka. J Geopys Res Solid Earth 123:564–582. https://doi.org/10.1002/2017JB04726
- Spina L, Morgavi D, Cannata A, Campeggi C, Perugini D (2018) An experimental device for characterizing degassing processes and

- related elastic fingerprints: analog volcano seismo-acoustic observations. Rev Sci Instrum 89 (5). https://doi.org/10.1063/1.5020004
- Tokarev, P.I. (1963) On the possibility of forecasting of Bezymianny volcano eruptions according to seismic data. Bulletin of Volcanology, Volume 26, 379–386386
- Uieda L, Tian D, Leong W, Jones M, Schlitzer W, Toney L, Grund M, Yao J, Magen Y, Materna K, Newton T, Anant A, Ziebarth M, Quinn J, Wessel P (2021) PyGMT: a Python interface for the Generic Mapping Tools. (Zenodo,2021,10), https://doi.org/10. 5281/zenodo.5607255
- Ulberg CW, Creager KC, Moran SC, Abers GA, Thelen WA, Levander A, Kiser E, Schmandt B, Hansen SM, Crosson RS (2020) Local source Vp and Vs tomography in the Mount St. Helens region with the iMUSH Broadband Array. Geochem Geophys Geosyst 21(3):1–19. https://doi.org/10.1029/2019gc008888
- Vargas CA, Koulakov I, Jaupart C, Gladkov V, Gomez E, El Khrepy S, Al-Arifi N (2017) Breathing of the Nevado del Ruiz volcano reservoir, Colombia, inferred from repeated seismic tomography. Sci Rep., 7. https://doi.org/10.1038/srep46094
- Walter JI, Ogwari P, Thiel A, Ferrer F, Woelfel I (2021) easyQuake: putting machine learning to work for your regional seismic network or local earthquake study. Seismol Res Lett 92(1):555–563. https://doi.org/10.1785/0220200226
- Ward KM, Lin FC (2017) On the viability of using autonomous three-component nodal geophones to calculate teleseismic PS receiver functions with an application to Old Faithful, Yellowstone. Seismol Res Lett 88(5):1268–1278. https://doi.org/10.1785/0220170051
- Watson et al., (n.d.)
- Wech AG, Thelen WA, Thomas AM (2020) Deep long-period earthquakes generated by second boiling beneath Mauna Kea volcano. Science 368(6492):775–779. https://doi.org/10.1126/scien ce.aba4798
- Wessel P, Luis JF, Uieda L, Scharroo R, Wobbe F, Smith WHF, Tian D (2019) The Generic Mapping Tools Version 6. Geochem Geophys Geosyst 20(11):5556–5564. https://doi.org/10.1029/2019G C008515
- Wu SM, Ward KM, Farrell J, Lin FC, Karplus M, Smith RB (2017) Anatomy of Old Faithful from subsurface seismic imaging of the Yellowstone Upper Geyser Basin. Geophys Res Lett 44(20):10240–10247. https://doi.org/10.1002/2017GL075255
- Zandomeneghi D, Aster R, Kyle P, Barclay A, Chaput J, Knox H (2013) Internal structure of Erebus volcano, Antarctica imaged by highresolution active-source seismic tomography and coda interferometry. J Geophys Res Solid Earth 118(3):1067–1078. https:// doi.org/10.1002/jgrb.50073
- Zandomeneghi D, Kyle P, Miller P, Snelson CM, Aster R (2010) Seismic tomography of Erebus volcano, Antarctica: Eos Trans. AGU 91(6):53–55
- Zobin V (2017) Introduction to Volcanic Seismology (Third Edit). Elsevier
- Zhu, W., Beroza, G. C. (2019). PhaseNet: A deep-neural-network-based seismic arrival-time picking method. Geophys J Int 216(1), 261– 273.https://doi.org/10.1093/gji/ggy423

